For KCC Use:

Effective D	Date:
-------------	-------

District	#	
----------	---	--

SGA?	Yes	No

KANSAS CORPORATION COMMISSION OIL & GAS CONSERVATION DIVISION

October 2007 Form must be Typed Form must be Signed

All blanks must be Filled

Form C-1

1031506

NOTICE OF INTENT TO DRILL

Must be approved by KCC five (5) days prior to commencing well

Expected Spud Date:				Spot Description:		
	month	day	year	S. R		
OPERATOR: License#						
Name:						
Address 1:				Is SECTION: Regular Irregular?		
Address 2:				(Note: Locate well on the Section Plat on reverse side)		
City:		-		County:		
Contact Person:				Lease Name: \	Well #:	
Phone:				Field Name:		
CONTRACTOR: License#				Is this a Prorated / Spaced Field?	Yes No	
Name:				Target Formation(s):		
Well Drilled For:	Well Class	s: Type	e Equipment:	Nearest Lease or unit boundary line (in footage):		
		- ,,		Ground Surface Elevation:	feet MSL	
Oil Enh F			Mud Rotary	Water well within one-quarter mile:	Yes No	
Gas Storag	•		Air Rotary Cable	Public water supply well within one mile:	Yes No	
Dispo			Cable	Depth to bottom of fresh water:		
Other:# 0		1		Depth to bottom of usable water:		
				Surface Pipe by Alternate:		
If OWWO: old well	information as fol	llows:		Length of Surface Pipe Planned to be set:		
A				Length of Conductor Pipe (if any):		
Operator: Well Name:				Projected Total Depth:		
Original Completion Da				Formation at Total Depth:		
Original Completion Da	ne	. Original Iotal		Water Source for Drilling Operations:		
Directional, Deviated or Ho	rizontal wellbore?	?	Yes No	Well Farm Pond Other:		
If Yes, true vertical depth: _						
Bottom Hole Location:				DWR Permit #:(Note: Apply for Permit with DWR)		
KCC DKT #:				Will Cores be taken?	Yes No	
				If Yes, proposed zone:		

AFFIDAVIT

The undersigned hereby affirms that the drilling, completion and eventual plugging of this well will comply with K.S.A. 55 et. seq. It is agreed that the following minimum requirements will be met:

1. Notify the appropriate district office *prior* to spudding of well;

- 2. A copy of the approved notice of intent to drill shall be posted on each drilling rig;
- 3. The minimum amount of surface pipe as specified below shall be set by circulating cement to the top; in all cases surface pipe shall be set through all unconsolidated materials plus a minimum of 20 feet into the underlying formation.
- 4. If the well is dry hole, an agreement between the operator and the district office on plug length and placement is necessary prior to plugging;
- 5. The appropriate district office will be notified before well is either plugged or production casing is cemented in;
- 6. If an ALTERNATE II COMPLETION, production pipe shall be cemented from below any usable water to surface within 120 DAYS of spud date. Or pursuant to Appendix "B" - Eastern Kansas surface casing order #133,891-C, which applies to the KCC District 3 area, alternate II cementing must be completed within 30 days of the spud date or the well shall be plugged. In all cases, NOTIFY district office prior to any cementing.

Submitted Electronically

	Remember to:
For KCC Use ONLY	- File Drill Pit Application (form CDP-1) with Intent to Drill;
API # 15 -	- File Completion Form ACO-1 within 120 days of spud date;
Conductor pipe required feet	 File acreage attribution plat according to field proration orders; Notify appropriate district office 48 hours prior to workover or re-entry;
Minimum surface pipe required feet per ALT. I II	- Submit plugging report (CP-4) after plugging is completed (within 60 days);
Approved by:	- Obtain written approval before disposing or injecting salt water.
This authorization expires:	
(This authorization void if drilling not started within 12 months of approval date.)	Well Not Drilled - Permit Expired Date:
Spud date: Agent:	Signature of Operator or Agent:
	<



IN ALL CASES PLOT THE INTENDED WELL ON THE PLAT BELOW

Side Two

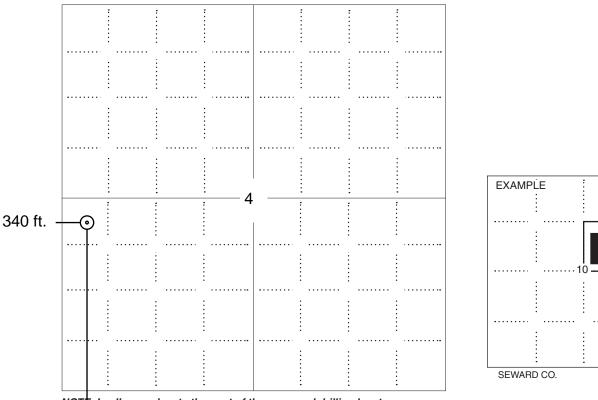
Plat of acreage attributable to a well in a prorated or spaced field

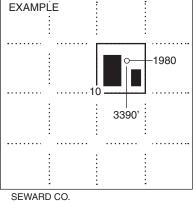
If the intended well is in a prorated or spaced field, please fully complete this side of the form. If the intended well is in a prorated or spaced field complete the plat below showing that the well will be properly located in relationship to other wells producing from the common source of supply. Please show all the wells and within 1 mile of the boundaries of the proposed acreage attribution unit for gas wells and within 1/2 mile of the boundaries of the proposed acreage attribution unit for oil wells.

API No. 15	
Operator:	Location of Well: County:
Lease:	feet from N / S Line of Section
Well Number:	feet from E / W Line of Section
Field:	Sec Twp S. R E 📃 W
Number of Acres attributable to well:	Is Section: Regular or Irregular
	If Section is Irregular, locate well from nearest corner boundary.
	Section corner used: NE NW SE SW

PLAT

(Show location of the well and shade attributable acreage for prorated or spaced wells.) (Show footage to the nearest lease or unit boundary line.)





NOTE: In all cases locate the spot of the proposed drilling locaton.

2300 ft.

In plotting the proposed location of the well, you must show:

- 1. The manner in which you are using the depicted plat by identifying section lines, i.e. 1 section, 1 section with 8 surrounding sections, 4 sections, etc.
- 2. The distance of the proposed drilling location from the south / north and east / west outside section lines.
- 3. The distance to the nearest lease or unit boundary line (in footage).
- 4. If proposed location is located within a prorated or spaced field a certificate of acreage attribution plat must be attached: (C0-7 for oil wells; CG-8 for gas wells).

KANSAS CORPORATION COMMISSION 1031506 **OIL & GAS CONSERVATION DIVISION**

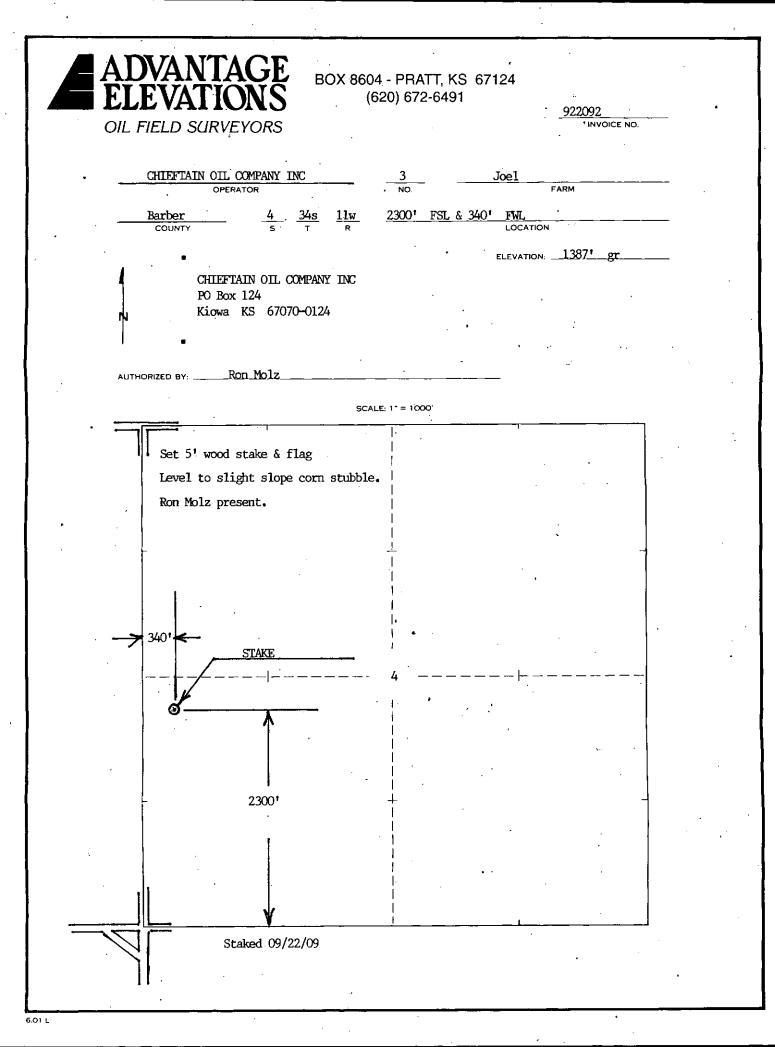
Form CDP-1 April 2004 Form must be Typed

APPLICATION FOR SURFACE PIT

Submit in Duplicate

Operator Name:			License Number:	
Operator Address:				
Contact Person:		Phone Number:		
Lease Name & Well No.:		Pit Location (QQQQ):		
Type of Pit:	Pit is:			_
Emergency Pit Burn Pit	Proposed Existing If Existing, date constructed: Pit capacity: (bbls)		SecTwpR Eas	st 🦲 West
Settling Pit Drilling Pit			Feet from North / Sout	th Line of Section
(If WP Supply API No. or Year Drilled)			Feet from East / West Line of Section	
Is the pit located in a Sensitive Ground Water	Area? Yes	No	Chloride concentration:	,
	· · · · · ·		(For Emergency Pits and Settling Pits	8
Is the bottom below ground level?	Artificial Liner?		How is the pit lined if a plastic liner is not used?	
Pit dimensions (all but working pits):	Length (fe	eet)	Width (feet) N/A:	Steel Pits
Depth fr	om ground level to d	eepest point:	(feet) No	Pit
Distance to nearest water well within one-mile	e of pit		west fresh waterfeet.	
		Source of information: measuredwell owner electric log KDWR		
		over and Haul-Off Pits ONLY:		
Producing Formation: Type of materia		al utilized in drilling/workover:		
Number of producing wells on lease: Num		Number of working pits to be utilized:		
Barrels of fluid produced daily:		Abandonment procedure:		
Does the slope from the tank battery allow all spilled fluids to flow into the pit?		Drill pits must be closed within 365 days of spud date.		
Submitted Electronically				
KCC OFFICE USE ONLY Steel Pit RFAC RFAS				
Date Received: Permit Num	ber:	Permi	it Date: Lease Inspection:	Yes No

Mail to: KCC - Conservation Division, 130 S. Market - Room 2078, Wichita, Kansas 67202





Mark Parkinson, Governor Thomas E. Wright, Chairman Michael C. Moffet, Commissioner Joseph F. Harkins, Commissioner

September 30, 2009

Ron Molz Chieftain Oil Co., Inc. 605 S. 6th; PO Box 124 KIOWA, KS67070-1912

Re: Drilling Pit Application Joel 3 SW/4 Sec.04-34S-11W Barber County, Kansas

Dear Ron Molz:

District staff has inspected the above referenced location and has determined that the reserve pit shall be constructed <u>without slots</u>, the bottom shall be flat and reasonably level and the free fluids must be removed. The fluids are to be removed from the reserve pit as soon as the Hutchinson Salt section has been drilled through and displacement of the fluids into the reserve pit has occurred. The fluids should be removed again within 96 hours after drilling operations have ceased.

If production casing is set all completion fluids shall be removed from the working pits daily. NO completion fluids or non-exempt wastes shall be placed in the reserve pit.

The fluids should be taken to an authorized disposal well. Please call the District Office at (620) 225-8888 when the fluids have been removed. Please file form CDP-5 (August 2008), Exploration and Production Waste Transfer, through SOLAR within 30 days of fluid removal.

A copy of this letter should be posted in the doghouse along with the approved Intent to Drill. If you have any questions or concerns please feel free to contact the District Office at (620) 225-8888.