For KCC Use:

Effective	Date:

Ellective	Dale.
District #	

SGA?	Yes	No
SGAS	ies	110

# CORRECTION #1

KANSAS CORPORATION COMMISSION **OIL & GAS CONSERVATION DIVISION** 

March 2010 Form must be Typed Form must be Signed All blanks must be Filled

Form C-1

## NOTICE OF INTENT TO DRILL

Must be approved by KCC five (5) days prior to commencing well

Form KSONA-1, Certification of Compliance with the Kansas Surface Owner Notification Act, MUST be submitted with this form.

Expected Spud Date:	Spot Description:
month day year	
OPERATOR: License#	
Name:	
Address 1:	Is SECTION: Regular Irregular?
Address 2:	(Note: Locate well on the Section Plat on reverse side)
City: State: Zip: +	County:
Contact Person:	Lease Name: Well #:
Phone:	Field Name:
CONTRACTOR: License#	Is this a Prorated / Spaced Field?
Name:	Target Formation(s):
Well Drilled For:    Well Class:    Type Equipment:      Oil    Enh Rec    Infield    Mud Rotary      Gas    Storage    Pool Ext.    Air Rotary      Disposal    Wildcat    Cable      Other:	Nearest Lease or unit boundary line (in footage):      Ground Surface Elevation:
Directional, Deviated or Horizontal wellbore?	Water Source for Drilling Operations:
If Yes, true vertical depth:	Well Farm Pond Other:
Bottom Hole Location:	DWR Permit #:
KCC DKT #:	(Note: Apply for Permit with DWR )
	Will Cores be taken?
	If Yes, proposed zone:

#### **AFFIDAVIT**

The undersigned hereby affirms that the drilling, completion and eventual plugging of this well will comply with K.S.A. 55 et. seq.

It is agreed that the following minimum requirements will be met:

- 1. Notify the appropriate district office *prior* to spudding of well;
- 2. A copy of the approved notice of intent to drill shall be posted on each drilling rig;
- 3. The minimum amount of surface pipe as specified below shall be set by circulating cement to the top; in all cases surface pipe shall be set through all unconsolidated materials plus a minimum of 20 feet into the underlying formation.
- 4. If the well is dry hole, an agreement between the operator and the district office on plug length and placement is necessary prior to plugging;
- 5. The appropriate district office will be notified before well is either plugged or production casing is cemented in;
- 6. If an ALTERNATE II COMPLETION, production pipe shall be cemented from below any usable water to surface within 120 DAYS of spud date. Or pursuant to Appendix "B" - Eastern Kansas surface casing order #133,891-C, which applies to the KCC District 3 area, alternate II cementing must be completed within 30 days of the spud date or the well shall be plugged. In all cases, NOTIFY district office prior to any cementing.

## Submitted Electronically

For KCC Use ONLY	
API # 15	
Conductor pipe required	feet
Minimum surface pipe required	feet per ALT.
Approved by:	
This authorization expires:	
Spud date: Age	ent:

#### Remember to:

- File Certification of Compliance with the Kansas Surface Owner Notification Act (KSONA-1) with Intent to Drill;
- File Drill Pit Application (form CDP-1) with Intent to Drill;
- File Completion Form ACO-1 within 120 days of spud date;
- File acreage attribution plat according to field proration orders;
- Notify appropriate district office 48 hours prior to workover or re-entry;
- Submit plugging report (CP-4) after plugging is completed (within 60 days);
- Obtain written approval before disposing or injecting salt water.
- If well will not be drilled or permit has expired (See: authorized expiration date) please check the box below and return to the address below.
  - Well will not be drilled or Permit Expired Date: \_\_\_\_\_ Signature of Operator or Agent:

ш





For KCC Use ONLY

API # 15 -\_\_\_\_

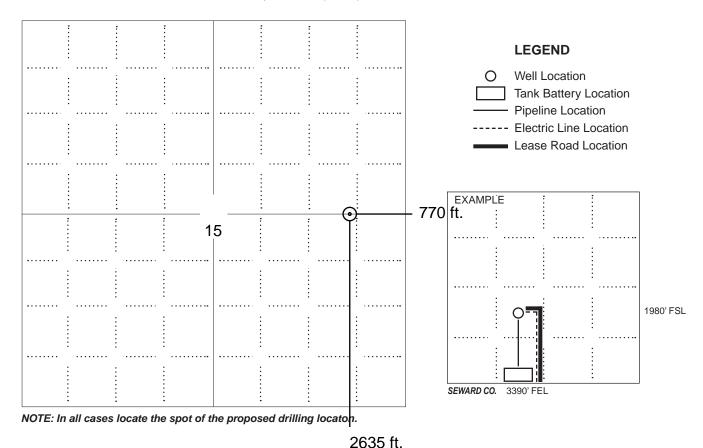
### IN ALL CASES PLOT THE INTENDED WELL ON THE PLAT BELOW

In all cases, please fully complete this side of the form. Include items 1 through 5 at the bottom of this page.

Operator:	Location of Well: County:
Lease:	feet from N / S Line of Section
Well Number:	feet from E / W Line of Section
Field:	Sec Twp S. R E 📃 W
Number of Acres attributable to well: QTR/QTR/QTR/QTR of acreage:	Is Section: Regular or Irregular
	If Section is Irregular, locate well from nearest corner boundary.
	Section corner used: NE NW SE SW

PLAT

Show location of the well. Show footage to the nearest lease or unit boundary line. Show the predicted locations of lease roads, tank batteries, pipelines and electrical lines, as required by the Kansas Surface Owner Notice Act (House Bill 2032). You may attach a separate plat if desired.



#### In plotting the proposed location of the well, you must show:

- 1. The manner in which you are using the depicted plat by identifying section lines, i.e. 1 section, 1 section with 8 surrounding sections, 4 sections, etc.
- 2. The distance of the proposed drilling location from the south / north and east / west outside section lines.
- 3. The distance to the nearest lease or unit boundary line (in footage).
- 4. If proposed location is located within a prorated or spaced field a certificate of acreage attribution plat must be attached: (C0-7 for oil wells; CG-8 for gas wells).
- 5. The predicted locations of lease roads, tank batteries, pipelines, and electrical lines.

CORRECTION #1

KANSAS CORPORATION COMMISSION OIL & GAS CONSERVATION DIVISION 1115962

Form CDP-1 May 2010 Form must be Typed

## **APPLICATION FOR SURFACE PIT**

Operator Name:    License Number:      Operator Address:    Phone Number:      Contact Person:    Phone Number:      Lease Name & Well No.:    Pit Location (QQQQ):      Type of Pit:    Pit is:      Emergency Pit    Burn Pit      Proposed    Existing      Settling Pit    Drilling Pit      If Existing, date constructed:    Feet from North / South Line of Section      Workover Pit    Haul-Off Pit	Name:	
Contact Person:    Phone Number:      Lease Name & Well No.:    Pit Location (QQQQ):      Type of Pit:    Pit is:      Emergency Pit    Burn Pit      Proposed    Existing      Settling Pit    Drilling Pit      If Existing, date constructed:    Feet from North / South Line of Section		
Lease Name & Well No.:    Pit Location (QQQQ):      Type of Pit:    Pit is:      Emergency Pit    Burn Pit      Proposed    Existing      Settling Pit    Drilling Pit      If Existing, date constructed:	Address:	
Type of Pit:  Pit is:	Person:	
Emergency Pit    Burn Pit    Proposed    Existing    SecTwpR    East    West      Settling Pit    Drilling Pit    If Existing, date constructed:   Feet fromNorth /South Line of Section      Workover Pit    Haul-Off Pit	ame & Well No.:	
Settling Pit    Drilling Pit    If Existing, date constructed:	it:	
	ergency Pit Burn Pit	
Workover Pit Haul-Off Pit — Fact from Control for the second seco	ling Pit Drilling Pit	
(If WP Supply API No. or Year Drilled) Pit capacity:		
(bbls)County		
Is the pit located in a Sensitive Ground Water Area? Yes No Chloride concentration:mg/l (For Emergency Pits and Settling Pits only)	located in a Sensitive Ground Water A	
Is the bottom below ground level? Artificial Liner? How is the pit lined if a plastic liner is not used?		
Pit dimensions (all but working pits):    Length (feet)    Width (feet)    N/A: Steel Pits      Depth from ground level to deepest point:    (feet)    No Pit		
If the pit is lined give a brief description of the liner Describe procedures for periodic maintenance and determining		
material, thickness and installation procedure.		
Distance to nearest water well within one-mile of pit:    Depth to shallowest fresh water feet.      Source of information:    Source of information:	Distance to nearest water well within one-mile of pit: Depth to shallo Source of information	
feet Depth of water wellfeet measured well owner electric log KDWR	feet Depth of water well	
Emergency, Settling and Burn Pits ONLY: Drilling, Workover and Haul-Off Pits ONLY:	cy, Settling and Burn Pits ONLY:	
Producing Formation: Type of material utilized in drilling/workover:	g Formation:	
Number of producing wells on lease:	Number of producing wells on lease: Number of work	
Barrels of fluid produced daily:	Barrels of fluid produced daily: Abandonment p	
Does the slope from the tank battery allow all spilled fluids to      flow into the pit?    Yes      No    Drill pits must be closed within 365 days of spud date.		
Submitted Electronically		
KCC OFFICE USE ONLY		
Date Received: Permit Number: Permit Date: Lease Inspection: Yes No	eived: Permit Num	

Mail to: KCC - Conservation Division, 130 S. Market - Room 2078, Wichita, Kansas 67202

KANSAS CORPOR Oil & Gas Cons CERTIFICATION OF C	RECTION #1 RATION COMMISSION 1115962 SERVATION DIVISION T115962 COMPLIANCE WITH THE VNER NOTIFICATION ACT
T-1 (Request for Change of Operator Transfer of Injection	of Intent to Drill); CB-1 (Cathodic Protection Borehole Intent); or Surface Pit Permit); and CP-1 (Well Plugging Application). ompanying Form KSONA-1 will be returned.
Select the corresponding form being filed: C-1 (Intent) CB-1	(Cathodic Protection Borehole Intent) T-1 (Transfer) CP-1 (Plugging Application)
OPERATOR: License #	Well Location:
Name:	
Address 1:	County:
Address 2:	Lease Name: Well #:
City: State: Zip:+ Contact Person:	If filing a Form T-1 for multiple wells on a lease, enter the legal description of the lease below:
Phone: ( ) Fax: ( )	
Email Address:	
Surface Owner Information:	
Name:	When filing a Form T-1 involving multiple surface owners, attach an additional
Address 1:	sheet listing all of the information to the left for each surface owner. Surface owner information can be found in the records of the register of deeds for the
Address 2:	county, and in the real estate property tax records of the county treasurer.
City: State: Zip:+	
	odic Protection Borehole Intent), you must supply the surface owners and Ik batteries, pipelines, and electrical lines. The locations shown on the plat

Select one of the following:

□ I certify that, pursuant to the Kansas Surface Owner Notice Act (House Bill 2032), I have provided the following to the surface owner(s) of the land upon which the subject well is or will be located: 1) a copy of the Form C-1, Form CB-1, Form T-1, or Form CP-1 that I am filing in connection with this form; 2) if the form being filed is a Form C-1 or Form CB-1, the plat(s) required by this form; and 3) my operator name, address, phone number, fax, and email address.

are preliminary non-binding estimates. The locations may be entered on the Form C-1 plat, Form CB-1 plat, or a separate plat may be submitted.

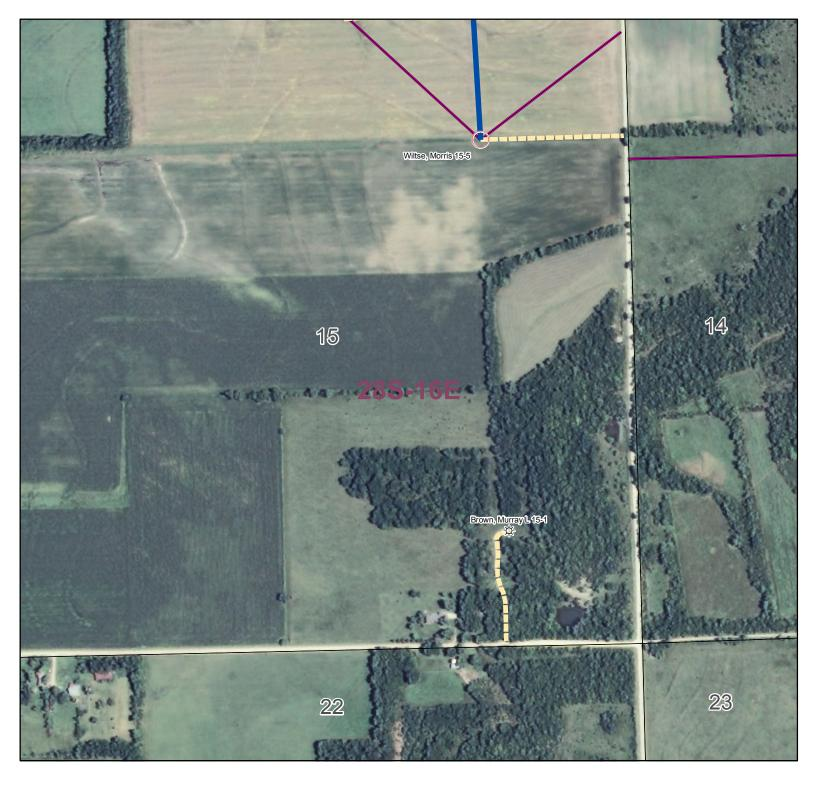
□ I have not provided this information to the surface owner(s). I acknowledge that, because I have not provided this information, the KCC will be required to send this information to the surface owner(s). To mitigate the additional cost of the KCC performing this task, I acknowledge that I am being charged a \$30.00 handling fee, payable to the KCC, which is enclosed with this form.

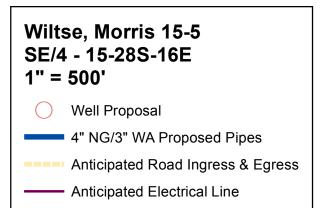
If choosing the second option, submit payment of the \$30.00 handling fee with this form. If the fee is not received with this form, the KSONA-1 form and the associated Form C-1, Form CB-1, Form T-1, or Form CP-1 will be returned.

## Submitted Electronically

I

Т





## Summary of Changes

Lease Name and Number: WILTSE, MORRIS 15-5 API/Permit #: 15-205-28102-00-00 Doc ID: 1115962 Correction Number: 1 Approved By: Rick Hestermann 02/14/2013

Field Name	Previous Value	New Value
Elevation Source	Supplied	Estimated
ElevationPDF	1044 Supplied	1044 Estimated
Is Footage Measured from the North or the	North	South
South Section Line Is Footage Measured from the North or the South Section Line	North	South
KCC Only - Approved By	Rick Hestermann 02/07/2013	Rick Hestermann 02/14/2013
KCC Only - Approved Date	02/07/2013	02/14/2013
KCC Only - Date Received	02/07/2013	02/13/2013
KCC Only - Lease Inspection	Yes	No
KCC Only - Regular Section Quarter Calls	SE SW SE NE	NE NW NE SE
LocationInfoLink	https://solar.kgs.ku.edu/ kcc/detail/locationInform ation.cfm?section=15&t	https://solar.kgs.ku.edu/ kcc/detail/locationInform ation.cfm?section=15&t

# Summary of changes for correction 1 continued

Field Name	Previous Value	New Value
Number of Feet North or South From Section	2600	2635
Line Number of Feet North or South From Section	2600	2635
Line Quarter Call 1 - Largest	NE	SE
Quarter Call 1 - Largest	NE	SE
Quarter Call 2	SE	NE
Quarter Call 2	SE	NE
Quarter Call 3	SW	NW
Quarter Call 3	SW	NW
Quarter Call 4 - Smallest	SE	NE
Quarter Call 4 - Smallest	SE	NE
Save Link	//kcc/detail/operatorE ditDetail.cfm?docID=11 14058	//kcc/detail/operatorE ditDetail.cfm?docID=11 15962

## Summary of Attachments

Lease Name and Number: WILTSE, MORRIS 15-5 API: 15-205-28102-00-00 Doc ID: 1115962 Correction Number: 1 Approved By: Rick Hestermann 02/14/2013

Attachment Name

PLAT