

Kansas Corporation Commission Oil & Gas Conservation Division

1196314

Form CP-1
March 2010
This Form must be Typed
Form must be Signed
All blanks must be Filled

WELL PLUGGING APPLICATION

Form KSONA-1, Certification of Compliance with the Kansas Surface Owner Notification Act, MUST be submitted with this form.

OPERATOR: License #:		API No. 15									
Name:		If pre 196	If pre 1967, supply original completion date:								
Address 1:		Spot Des	Spot Description:								
Address 2:		_									
City: State:		_									
Contact Person:			Feet from East / West Line of Section								
Phone: ()		Footages	Footages Calculated from Nearest Outside Section Corner:								
Filone. ()			County:								
			ame:								
		Lease IVe	arrie.	vveπ π							
Check One: Oil Well Gas Well OG	D&A Car	thodic Wate	r Supply Well Ot	her:							
SWD Permit #:	ENHR Permit #:		Gas Storage	Permit #:							
Conductor Casing Size:	Set at:		Cemented with:		Sacks						
Surface Casing Size:	_ Set at:		Cemented with:		Sacks						
Production Casing Size:	_ Set at:		Cemented with:		Sacks						
Elevation: (G.L. / K.B.) T.D.: Condition of Well: Good Poor Junk in Hole Proposed Method of Plugging (attach a separate page if adding Is Well Log attached to this application? Yes No. 1f ACO-1 not filed, explain why:	Casing Leak at:			ione Corral Formation)							
Plugging of this Well will be done in accordance with K. Company Representative authorized to supervise plugging											
Address:	(City:	State:	Zip:	-+						
Phone: ()											
Plugging Contractor License #:		Name:									
Address 1:	A	Address 2:									
City:			State:	Zip:	_+						
Phone: ()											
Proposed Date of Plugging (if known):											

Payment of the Plugging Fee (K.A.R. 82-3-118) will be guaranteed by Operator or Agent

Submitted Electronically



Kansas Corporation Commission Oil & Gas Conservation Division

1196314

Form KSONA-1
January 2014
Form Must Be Typed
Form must be Signed
All blanks must be Filled

CERTIFICATION OF COMPLIANCE WITH THE KANSAS SURFACE OWNER NOTIFICATION ACT

This form must be submitted with all Forms C-1 (Notice of Intent to Drill); CB-1 (Cathodic Protection Borehole Intent); T-1 (Request for Change of Operator Transfer of Injection or Surface Pit Permit); and CP-1 (Well Plugging Application).

Any such form submitted without an accompanying Form KSONA-1 will be returned.

Select the corresponding form being filed: C-1 (Intent) CB-1 (Cathodic Protection Borehole Intent) T-1 (Transfer) CP-1 (Plugging Application)

OPERATOR: License #	
Name:	· — —
Address 1:	•
Address 2:	Lease Name: Well #:
City: State: +	the large heless.
Phone: () Fax: ()	
Email Address:	-
Surface Owner Information:	
Name:	
Address 1:	sheet listing all of the information to the left for each surface owner. Surface owner information can be found in the records of the register of deeds for the
Address 2:	
City: State: Zip:+	_
are preliminary non-binding estimates. The locations may be entered	ank batteries, pipelines, and electrical lines. The locations shown on the plat If on the Form C-1 plat, Form CB-1 plat, or a separate plat may be submitted.
Select one of the following:	
owner(s) of the land upon which the subject well is or will be	e Act (House Bill 2032), I have provided the following to the surface e located: 1) a copy of the Form C-1, Form CB-1, Form T-1, or Form m being filed is a Form C-1 or Form CB-1, the plat(s) required by this and email address.
KCC will be required to send this information to the surface	I acknowledge that, because I have not provided this information, the owner(s). To mitigate the additional cost of the KCC performing this ess of the surface owner by filling out the top section of this form and e KCC, which is enclosed with this form.
If choosing the second option, submit payment of the \$30.00 handling form and the associated Form C-1, Form CB-1, Form T-1, or Form C	ng fee with this form. If the fee is not received with this form, the KSONA-1 P-1 will be returned.
Submitted Electronically	
I	



Chesapeake Operating, Inc.

Interoffice Memorandum

TO: Jay Stratton

CC: Walter Kennedy, John Hudson, David Lynch and Bud Neff

FROM: Doug Kathol, Sara Everett

DATE: March 11, 2014

RE: Plug and Abandon

MLP FOSTER 1-27

SECTION 27-T29S-R34W HASKELL COUNTY, KS

Chesapeake Energy GWI: 48% NRI: 38.4%

Recommendation:

The MLP Foster 1-27 was producing 7 MCF and 2 BW when it was shut in November 2013. The well was drilled in 1998 to a total depth of 5,547' and completed in the Chester formation

Property Number: 213898

Discussion:

MLP FOSTER 1-27 Plug & Abandon CHESTER VERTICAL 3/11/2014

Geologist :	Walter Kennedy
Reservoir Engineer:	John Hudson
Production Engineer :	Doug Kathol
Landman:	David Lynch
Production Sup.:	Bud Neff

WELL DATA:

Lease: MLP FOSTER 1-27 **WI:** 0.480000 **NRI:** 0.384000

S-T-R: 27-T29S-R34W County, St: HASKELL, KS

Location: C SW SW - 660 FSL & 660 FWL OF SECTION

AFE #: 803083 **API #**: 1508121193 **Prop. #**: 213898 **IP**: 66 BO, 317 MCF

PBTD: 5,500' **TD**: 5,547' **Spudded**: 4/7/1998

Type: VERTICAL Elevations GL: 2,978' KB: 2,986' KB-GL: 8'

Casing and Tubing:

						SET [DEPTH
SIZE	WEIGHT	GRADE	TYPE	CEMENT	TOC	TOP	BTM
8 5/8	23.00#	J-55	Surface Casing	650	8'	8'	1,767'
5 1/2	15.50#	J-55	Production Casing	150	8'	8'	5,540'
2 3/8	4.70#	J-55	Tubing			8'	5,382'

Production Casing and Tubing Data:

 SIZE	WEIGHT	GRADE	ID	DRIFT	Bbl/Ft.	Gallons/Ft.	Burst	Collapse	Jnt St
5 1/2	15.50#	K-55	4.9500"	4.8250"	0.0238	1.00030	248	4,040	429
2 7/8	6.50#	J-55	2.4410"	2.3470"	0.00579	0.24310	7,260	7,680	100,000

Well Driving Directions:

W EDGE OF SATANTA, WEST ON HWY 190 TO RD DD, 2 1/8 M. NORTH, EAST INTO

Perf'd Formations Depth Range Stimulation Details

Treatable Water 680' Stone Corral 1740'

Chester 5405' - 5420' 35,364 gal 40# gel w/ 46.5M lbs 20/40 sand

Morrow 5308' - 5322' 37,212 gal gel w/ 31.5M lbs 20/40 sand

NOTES: Port Collar @ 3042'

Procedure

- 1. Obtain plugging permit from KCC office and notify plugging supervisor 24 hrs. before plugging operations begin.
- 2. MIRU WO unit. ND WH, NU BOP. Kill well if necessary with lease water.
- 3. POOH laying down downhole equipment. Stand back tbg in derrick.
- 4. MIRU WL Unit and RIH with 5½" CIBP and set at +/-50' above perfs. Dump bail 10' of cement on CIBP. RDMO WL unit.
- 5. RIH w/ tbg, set EOT @+/-50' above CIBP and circulate hole with 9#, 36 vis (minimum plugging mud and circulate plugging mud to surface). TOOH w/tbg.
- 6. Unpack 5 1/2" wellhead and weld on 5 1/2" pull sub. Install csg jacks and work casing to determine free point. If free point is below surface casing depth, cut and pull casing and go to step #7. If above surface casing depth, see NOTE. Cut off csg as deep as possible & lay down csg.
- 7. RIH w/ tbg to csg stub and spot 100' cmt plug in and out of 5 1/2" csg stub.
- 8. PUH with tubing. Circulate cement across the 8-5/8" csg shoe and spot 100' cement cmt plug.
- PUH with tubing. Circulate cement across Base of Treatable Water and spot 100' cmt plug. WOC and POOH.
- 10. RIH with tubing and tag cement plug.. Respot more cement if necessary.
- 11. PUH with tbg to 34' and spot 30' cement plug (34' to 4') from surface.
- 12. RDMO WO unit. Cut off csg 4' below ground level and weld on ID Plate.

NOTE:

If $5\frac{1}{2}$ " casing cannot be cut off below surface casing shoe, the 5 $1\frac{1}{2}$ " casing must be perforated at surface casing shoe and block squeezed, raising cement to 50' above the surface csg shoe depth. The cement plug must then be tagged at 50' from shoe or higher. Go to step #9.





Chesapeake Operating, Inc. Estimated Plugging & Salvage Values

Deep Well (>4000' TD Apprx.)

 Well Name:
 MLP Foster 1-27
 Property # 213898
 GWI: 48

 Location:
 SEC 27-T29S-R34W
 API # 15-081-21193
 NRI: 38.4

County, State: Haskell Co., KS AFE # 803083

Estimated Equipment Salvage Values- Condition "C" Assumed

Equipment Description	Salvage Value	Cost
167 jts 2 7/8" tubing, 5275'	3482	\$3,482.00
Rods (2225' 7/8", 3,050' 3/4")	779/854	\$1,633.00
228 Legrand low profile strap jack	5814	\$5,814.00
Engine 30 hp electric	215	\$215.00
Tank (300 bbl fiberglass)	1351	\$1,351.00
Tank (300 bbl steel)	965	\$965.00
Containment		\$3,000.00

Gross Salvage Total: \$16,460.00 COI Net Salvage Total: \$7,900.80

Estimated Plugging Expenses

<u>Description</u>	Cost
Cased Hole Services / Perforating	\$3,000.00
Completion Unit	\$10,000.00
Contract Labor	\$1,800.00
Cementing/Squeeze	\$5,000.00
Contingency	\$2,200.00
Plug to Abandon	\$5,000.00
Supervision	\$3,000.00
Surface Equipment Rental	\$1,000.00
Transportation	\$1,500.00
Reclamation	\$2,500.00

Gross Plugging Expense: \$35,000.00 COI Net Plugging Expense: \$16,800.00

Gross Total Estimated Plugging Expense: \$18,540.00 COI Net Total Estimated Plugging Expense: \$8,899.20

Current Wellbore Schematic

WELL (PN): MLP FOSTER 1-27 (213898)

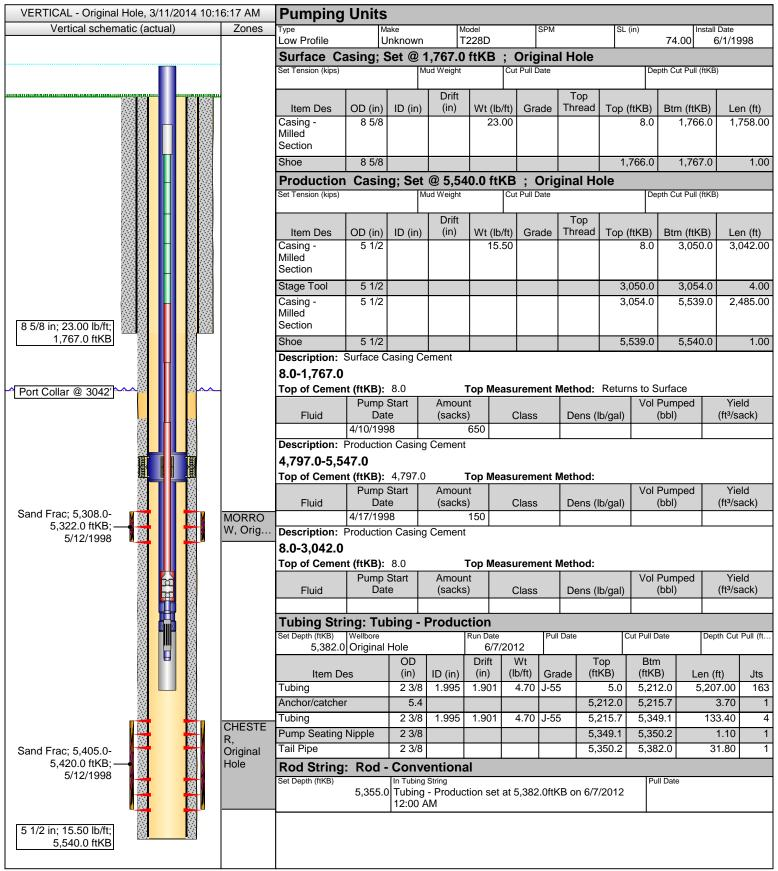
FIELD OFFICE: GARDEN CITY

EUBANK FIELD: STATE / COUNTY:

STATE / COUNTY: KANSAS / HASKELL LOCATION: SEC 27-29S-34W, 660 FSL & 660 FWL **GAR-KS-ROUTE 07A - MARCOS CHAVEZ ELEVATION:** GL: 2,978.0 KB: 2,986.0 KB Height: 8.0

TD: 5,547.0 DEPTHS:

API#: 1508121193 Serial #: SPUD DATE: 4/7/1998 **RIG RELEASE: 4/18/1998** 1ST SALES GAS: 6/1/1998 1ST SALES OIL: 6/1/1998 **Current Status: SHUTIN**



Current Wellbore Schematic

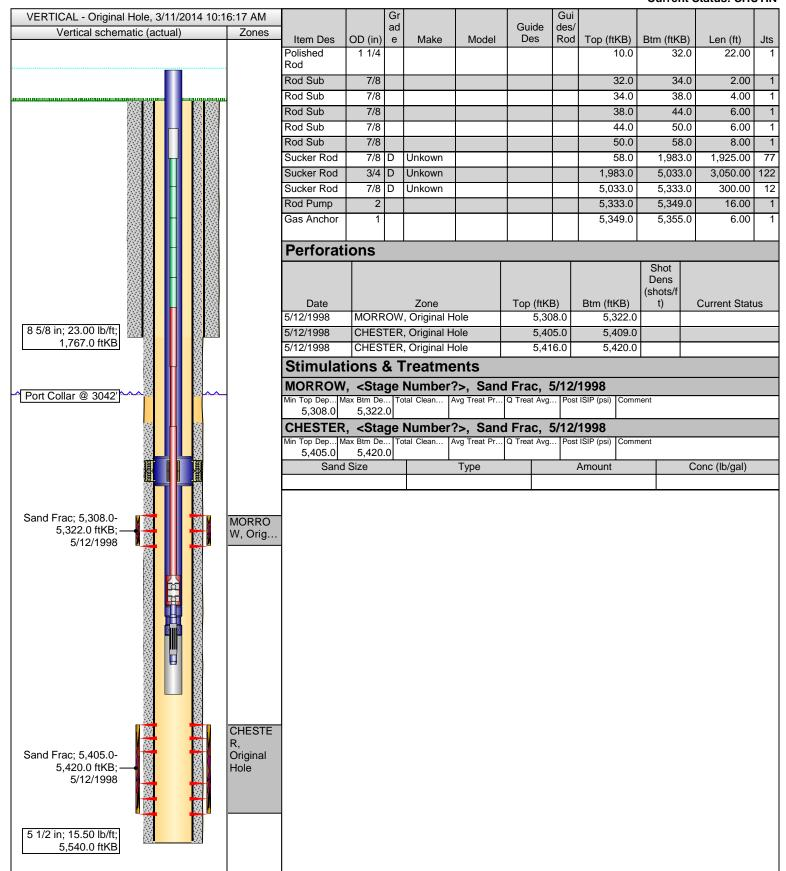
WELL (PN): MLP FOSTER 1-27 (213898)

FIELD OFFICE: GARDEN CITY FIELD: EUBANK STATE / COUNTY: KANSAS / F

STATE / COUNTY: KANSAS / HASKELL LOCATION: SEC 27-29S-34W, 660 FSL & 660 FWL ROUTE: GAR-KS-ROUTE 07A - MARCOS CHAVEZ ELEVATION: GL: 2,978.0 KB: 2,986.0 KB Height: 8.0

DEPTHS: TD: 5,547.0

API #: 1508121193 Serial #: SPUD DATE: 4/7/1998 **RIG RELEASE: 4/18/1998** 1ST SALES GAS: 6/1/1998 1ST SALES OIL: 6/1/1998 **Current Status: SHUTIN**



Page 2/2

Report Printed: 3/11/2014



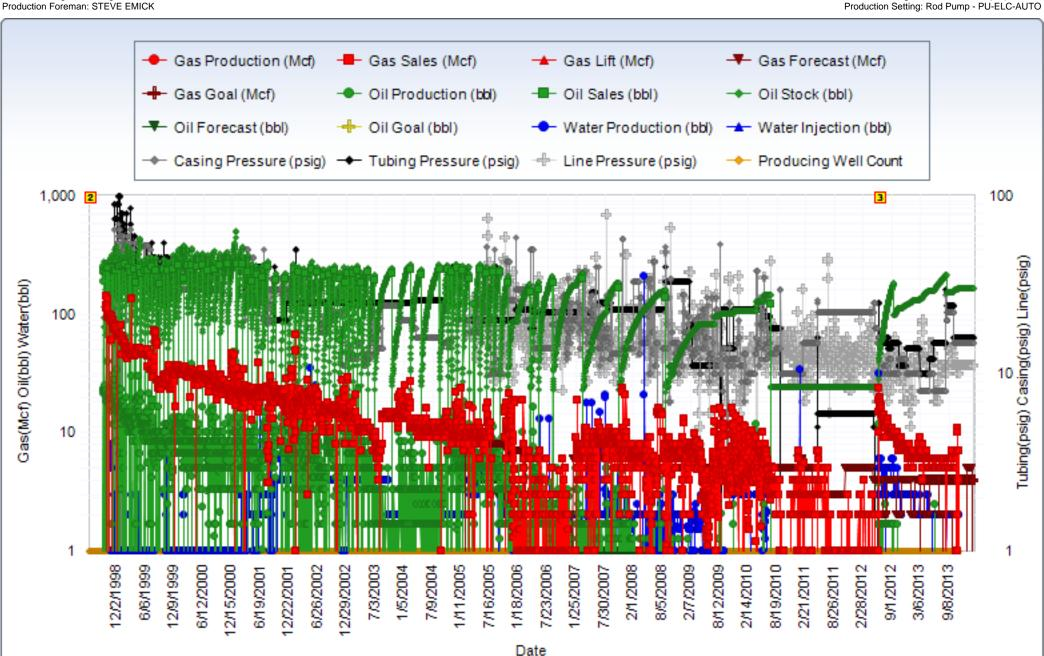
Chesapeake Energy Corporation

CST Production Monitor Export MLP FOSTER 1-27 (CHESTER)

1/1/1900 - 2/12/2014 | Gross Volumes | Operated Wells | 14.65 Pressure Base

Zone: MLP FOSTER 1-27 (CHESTER)
in Route: GAR-KS-Route 07A - Marcos Chavez
Production Engineer: Doug Kathol

Date Range Cum Gas Prod (Mcf): 71,752 Date Range Cum Oil Prod (bbl): 19,538 Date Range Cum Water Prod (bbl): 10,907 Production Setting: Rod Pump - PU-ELC-AUTO





Chesapeake Energy Corporation CST Production Monitor Export

MLP FOSTER 1-27 (CHESTER)

1/1/1900 - 2/12/2014 | Gross Volumes | Operated Wells | 14.65 Pressure Base

Marker #	Date	Annotation	Created By Created Date
1	4/7/1998	Drilling/Drilling/Original Drilling	WellviewJobInfo 11/13/2013
2		Workover/Completion/Initial Completion	WellviewJobInfo 11/13/2013
3	6/6/2012	Workover/Failure/Pump Repair	WellviewJobInfo 6/6/2012



Chesapeake Energy Corporation CST Operations 8/8ths LOS Report

LOS MAIN

12/2012 - 11/2013 Gross Volumes | Operated Wells

_	LINEROI																					
Name	Property	Gas Price	Oil Price	NGL Price	Royalty Burden	Revenue	MCFE	Total LOE	LOE/MCFE	Ad Val	Compression	Overhead	R&M	SWD	Subsurface	Utilities	Workover	All Other	Sev Tax	Op Cash Flow	Capital	Net Cash Flow
MLP FOSTER 1- 27	213898	\$2.02	\$91.63	\$0.00	817	3,269	2,017	27,567	\$13.67	181	0	13,224	2,083	528	0	1,535	0	10,016	179	24,477	0	24,477
Totals		\$2.02	\$91.63	\$0.00	817	3,269	2,017	27,567	\$13.67	181	0	13,224	2,083	528	0	1,535	0	10,016	179	24,477	0	24,477



Chesapeake Energy Corporation CST Operations 8/8ths LOS Report

MLP FOSTER 1-27

12/2012 - 11/2013 Gross Volumes | Operated Wells

_																						
Name	Property	Gas Price	Oil Price	NGL Price	Royalty Burden	Revenue	MCFE	Total LOE	LOE/MCFE	Ad Val	Compression	Overhead	R&M	SWD	Subsurface	Utilities	Workover	All Other		Op Cash Flow	Capital	Net Cash Flow
MLP FOSTER 1- 27	213898	\$2.02	\$91.63	\$0.00	817	3,269	2,017	27,567	\$13.67	181	0	13,224	2,083	528	C	1,535	0	10,016	179	24,477	0	24,477

27													
Line Item	12/2012	01/2013	02/2013	03/2013	04/2013	05/2013	06/2013	07/2013	08/2013	09/2013	10/2013	11/2013	Total
Gas Revenue Volume	228	201	182	187	176	176	170	171	169	158	155	44	2,017
Gas Sales	228	201	182	187	176	176	170	171	169	158	155	44	2,017
Gas Value	\$479	\$380	\$342	\$353	\$394	\$407	\$387	\$340	\$324	\$302	\$292	\$87	\$4,086
Gas Price	\$2.10	\$1.89	\$1.88	\$1.89	\$2.24	\$2.31	\$2.28	\$1.99	\$1.92	\$1.91	\$1.88	\$1.99	\$2.02
Oil Revenue Volume	0	0	0	0	0	0	0	0	0	0	0	0	0
Oil Sales	0	0	0	0	0	0	0	0	0	0	0	0	0
Oil Value	\$0	\$0	\$0	\$0	\$0	\$0	\$0	\$0	\$0	\$0	\$0	\$0	\$0
Oil Price	\$82.41	\$88.99	\$90.59	\$89.49	\$86.01	\$88.96	\$89.97	\$99.13	\$100.70	\$100.40	\$94.72	\$88.16	\$91.63
Royalty Burden	96	76	68	71	79	81	77	68	65	60	58	17	817
Royalty Percent	0.20000000	0.20000000	0.20000000	0.20000000	0.20000000	0.20000000	0.20000000	0.20000000	0.20000000	0.20000000	0.20000000	0.20000000	0.20000000
Revenue	383	304	274	282	315	326	310	272	259	242	234	70	3,269
MCFE	228	201	182	187	176	176	170	171	169	158	155	44	2,017
LOE Total	2,098	2,919	1,950	2,457	2,315	2,003	2,062	2,067	2,374	2,423	2,178	2,721	27,567
LOE Per MCFE	\$9.20	\$14.52	\$10.71	\$13.14	\$13.15	\$11.38	\$12.13	\$12.09	\$14.05	\$15.34	\$14.05	\$61.84	\$13.67
Ad Valorem Tax	181	0	0	0	0	0	0	0	0	0	0	0	181
Audit Charges	0	0	0	0	0	0	0	0	0	0	0	0	0
Company Labor	172	170	174	178	179	180	180	192	197	198	204	202	2,226
Compression	0	0	0	0	0	0	0	0	0	0	0	0	0
Contract Serv/Equip Rental	0	0	0	0	0	0	0	0	0	0	0	0	0
Field Facilities	23	53	37	32	41	40	40	35	35	38	42	29	445
Fuel Water Lube	0	0	0	0	0	0	0	0	0	0	0	0	0
Gas Processing	0	0	0	0	0	0	0	0	0	0	0	0	0
Insurance	0	0	0	0	0	0	0	0	0	314	0	0	314
Oil Processing	0	0	0	0	0	0	0	0	0	0	0	0	0
Other Expenses	4	2	4	4	15	4	15	1	1	1	1	0	52
Overhead	1,050	1,050	1,050	1,050	1,128	1,128	1,128	1,128	1,128	1,128	1,128	1,128	13,224
Pumping Service	439	491	434	601	499	473	513	512	666	513	499	496	6,136
Regulatory	5	0	0	0	0	0	0	0	0	0	0	0	5
Rents And Fees	0	0	0	0	0	0	0	0	0	0	0	0	0
Repairs & Maintenance	0	885	112	426	0	0	0	0	0	0	0	660	2,083
Salt Water Disposal	0	0	0	0	203	0	0	0	252	0	0	73	528
Salt Water Processing	0	0	0	0	0	0	0	0	0	0	0	0	0
Subsurface Repairs	0	0	0	0	0	0	0	0	0	0	0	0	0
Supplies	2	3	2	1	48	3	1	1	21	1	9	6	98
Telemetry	0	0	0	0	0	0	0	0	0	0	0	0	0
Transportation		-	0	74		0	0	0	74				J
Treating Expenses Utilities	74 148	74 191	137	91	74 128	175	74 111	74 124	0	74 156	74 221	74 53	740 1,535
Workover	0	0	137	91	128	1/5	0	0	0	156	0	0	1,535
Gas Severance Tax	21	17	15	15	17	18	17	15	14	13	13	4	179
Oil Severance Tax	0	0	0	0	0	0	0	0	0	0	0	0	179
Severance Tax	21	17	15	15	17	18	17	15	14	13	13	4	179
IDC Monthly	0	0	0	10	0	0	0	0	0	0	0	0	1/9
WEQ Monthly	0	0	0	0	0	0	0	0	0	0	0	0	0
NRI	0.38400000	0.38400000	0.38400000	0.38400000	0.38400000	0.38400000	0.38400000	0.38400000	0.38400000	0.38400000	0.38400000	0.38400000	0.38400000
GWI	0.48000000	0.48000000	0.48000000	0.48000000	0.48000000	0.48000000	0.48000000	0.48000000	0.48000000	0.48000000	0.48000000	0.48000000	0.48000000
Operating Cash Flow	(1,736)	(2,632)	(1,691)	(2,190)	(2,017)	(1,695)	(1,769)	(1,810)	(2,129)	(2,195)	(1,957)	(2,655)	(24,477)
Capital	(1,730)	(2,002)	(1,031)	(2,130)	(2,017)	(1,033)	(1,703)	(1,010)	(2,123)	(2,133)	(1,557)	(2,000)	0
Net Cash Flow	(1,736)	(2,632)	(1,691)	(2,190)	(2,017)	(1,695)	(1,769)	(1,810)	(2,129)	(2,195)	(1,957)	(2,655)	(24,477)
THOU DUSTITION	(1,730)	(2,002)	(1,001)	(2,100)	(2,017)	(1,000)	(1,703)	(1,010)	(2,123)	(2,100)	(1,001)	(2,000)	(27,711)

Chesapeake

Chesapeake Energy Corporation CST Operations 8/8ths LOS Report

Totals

12/2012 - 11/2013 Gross Volumes | Operated Wells

Name Propert	ty Gas Oi Price Price		Royalty Revenue	nue MCFE Tot	otal LOE/MCFE	Ad Compre	ession Overhea	d R&M SWD	Subsurface U	Jtilities Workover	All Sev Other Tax	Op Cash Capi	oital Net Cash Flow
Totals	\$2.02 \$91			269 <mark>2,017</mark> 27,			0 13,22	24 2,083 528	0	1,535 0	10,016 179		0 24,477
Line Item	12/2012	01/2013	02/2013	03/2013	04/2013	05/2013	06/2013	07/2013	08/2013	09/2013	10/2013	11/2013	Total
Gas Revenue Volume	228	201		187		176	170	171			155		2,017
Gas Sales	228	201		187		176	170	171			155		2,017
Gas Value	\$479	\$380		\$353		\$407	\$387	\$340			\$292		\$4,086
Gas Price	\$2.10 0	\$1.89		\$1.89		\$2.31	\$2.28	\$1.99 0			\$1.88		\$2.02
Oil Revenue Volume Oil Sales	0	0		0	0	0	0	0		0 0	0	0	
Oil Value	\$0	\$0		\$0		\$0	\$0	\$0			\$0	\$0	\$0
Oil Value Oil Price	\$82.41	\$88.99		\$89.49		\$88.96	\$89.97	\$99.13			\$94.72		\$91.63
Royalty Burden	φο 2.41	7 60.99		φο9.49 71	79	φοο.90 81	фо9.97 77	φ99.13 68			φ94.72 58		817
Royalty Percent	0.20000000	0.20000000		0.20000000		0.20000000	0.20000000	0.20000000	0.2000000		0.20000000	0.20000000	0.20000000
Revenue	383	304		282		326	310	272			234		3,269
MCFE	228	201	182	187		176	170	171	169		155		2,017
LOE Total	2,098	2,919		2,457	2,315	2,003	2,062	2,067	2,37		2,178		27,567
LOE Per MCFE	\$9.20	\$14.52		\$13.14		\$11.38	\$12.13	\$12.09			\$14.05		\$13.67
Ad Valorem Tax	181	0		0	0	0	0	0		0 0	0	0	181
Audit Charges	0	0		0	0	0	0	0		0 0	0	0	
Company Labor	172	170	174	178	179	180	180	192	19	7 198	204	202	2,226
Compression	0	0		0	0	0	0	0		0 0	0	0	
Contract Serv/Equip Rental	0	0		0		0	0	0		0 0	0	0	
Field Facilities	23	53		32		40	40	35					445
Fuel Water Lube	0	0	-	0		0	0	0		0 0	0	0	0
Gas Processing	0	0		0		0	0	0		0 0	0	0	
Insurance	0	0	0	0	0	0	0	0		0 314	0	0	314
Oil Processing	0	0		0		0	0	0		0 0	0	0	
Other Expenses	4	2		4	15	4	15	1 122	1.15	1 1	11	0	52
Overhead	1,050	1,050		1,050		1,128	1,128	1,128			1,128		13,224
Pumping Service	439	491	434	601	499	473	513	512			499	496	6,136
Regulatory	5	0		0	0	0	0	0		0 0	0	0	5
Rents And Fees Repairs & Maintenance	0	0 885		426		0	0	0		0 0	U	660	2,083
Salt Water Disposal	0	885		426	203	0	0	0	252	0	0	73	2,083
Salt Water Processing	0	0	-	0		0	0	0		0 0	0	0	
Subsurface Repairs	0	0		0	0	0	0	0		0 0	0	0	0
Supplies	2	U	0	1	48	3	1	1			9	6	98
Telemetry	0	0	_	0	0	0	0	0		0 0	o o	0	0
Transportation	0	0		0		0	0	0		0 0	0	0	
Treating Expenses	74	74		74		0	74	74		-			740
Utilities	148	191		91		175	111	124		0 156		53	1,535
Workover	0	0		0		0	0	0		0 0	0	0	0
Gas Severance Tax	21	17	15	15	17	18	17	15	14	4 13	13	4	179
Oil Severance Tax	0	0	0	0	0	0	0	0		0 0	0	0	0
Severance Tax	21	17	15	15	17	18	17	15	14	4 13	13	4	179
IDC Monthly	0	0	0	0	0	0	0	0		0 0	0	0	0
WEQ Monthly	0	0		0	0	0	0	0		0 0	0	0	0
NRI	0.38400000	0.38400000	0.38400000	0.38400000	0.38400000	0.38400000	0.38400000	0.38400000	0.3840000		0.38400000		0.38400000
GWI	0.48000000	0.48000000		0.48000000		0.48000000	0.48000000	0.48000000	0.4800000		0.48000000		0.48000000
Operating Cash Flow	(1,736)	(2,632)	(1,691)	(2,190)	(2,017)	(1,695)	(1,769)	(1,810)	(2,129		(1,957)	(2,655)	(24,477)
Capital	0			0		0	0	0		0 0			
Net Cash Flow	(1,736)	(2,632)	(1,691)	(2,190)	(2,017)	(1,695)	(1,769)	(1,810)	(2,129	9) (2,195)	(1,957)	(2,655)	(24,477)
													, , , , , , , , , , , , , , , , , , ,

Conservation Division Finney State Office Building 130 S. Market, Rm. 2078 Wichita, KS 67202-3802



Phone: 316-337-6200 Fax: 316-337-6211 http://kcc.ks.gov/

Sam Brownback, Governor

Shari Feist Albrecht, Chair Thomas E. Wright, Commissioner Jay Scott Emler, Commissioner

March 27, 2014

Sarah Rodriguez/Doug Kathol Chesapeake Operating, Inc. 6200 N WESTERN AVE PO BOX 18496 OKLAHOMA CITY, OK 73118-1046

Re: Plugging Application API 15-081-21193-00-00 MLP FOSTER 1-27 SW/4 Sec.27-29S-34W Haskell County, Kansas

Dear Sarah Rodriguez/Doug Kathol:

This letter is to notify you that the Conservation Division has received your plugging proposal, form CP-1, for the above well and has reviewed the proposal for completeness. The central office will now forward your CP-1 to the district office listed below for review of the proposed plugging method. Please contact the district office for approval of your proposed plugging method at least five (5) days before plugging the well, pursuant to K.A.R. 82-3-113(b). If a workover pit will be used during the plugging of the well it must be permitted. A CDP-1 form must be filed and approved prior to the use of the pit in accordance with K.A.R. 82-3-600.

The Conservation Division's review of form CP-1, either in the central or district office, does not include an inquiry into well ownership or the filing operator's legal right to plug the well. This notice in no way constitutes authorization to plug the above well by persons not having legal rights of ownership or interest in the well.

This notice is void after September 23, 2014. The CP-1 filing does not bring the above well into compliance with K.A.R 82-3-111 with regard to the Commission's temporary abandonment requirements.

Sincerely, Production Department Supervisor

cc: District 1

(620) 225-8888