

For KCC	Use:			
Effective	Date:			
District #				
SGA?	Yes	No		

## KANSAS CORPORATION COMMISSION OIL & GAS CONSERVATION DIVISION

Form C-1 March 2010 Form must be Typed Form must be Signed All blanks must be Filled

## NOTICE OF INTENT TO DRILL

Expected Spud Date:	month	do	l/OOT	Spot Description:
	month	day	year	,SecTwpS. R 🔲 E 🔲 W
OPERATOR: License#				feet from N / S Line of Section
Name:				feet from E / W Line of Section
Address 1:				1 0F0T10N1
Address 2:				
City:				(Note: Locate well of the Goddon't lat of reverse slac)
Contact Person:				County.
Phone:				Lease Name: Well #:
CONTRACTOR II				Field Name:
CONTRACTOR: License#				is the difference of epaced field.
Name:				Target Formation(s):
Well Drilled For:	Well Class	s: Type	Equipment:	Nearest Lease or unit boundary line (in footage):
Oil Enh F	Rec Infield	d 🗌	Mud Rotary	Ground Surface Elevation:feet MSL
Gas Stora			Air Rotary	Water well within one-quarter mile:
Dispo			Cable	Public water supply well within one mile:
Seismic : # 6				Depth to bottom of fresh water:
Other:				Depth to bottom of usable water:
				Surface Pipe by Alternate: I II
If OWWO: old well	information as fol	lows:		Length of Surface Pipe Planned to be set:
Operator:				
Well Name:				Projected Total Depth:
Original Completion Da				
Original Completion De	116	. Original lotal	Берин.	Water Source for Drilling Operations:
Directional, Deviated or Ho	rizontal wellbore?	•	Yes No	Well Farm Pond Other:
If Yes, true vertical depth: _				
Bottom Hole Location:				DWK Femili #
KCC DKT #:				(Note: Apply for Fernill Will DWT
				If Yes, proposed zone:
				ii ies, proposed zone.
			AF	FIDAVIT
The undersigned hereby	affirms that the c	drilling, comple	etion and eventual p	lugging of this well will comply with K.S.A. 55 et. seq.
It is agreed that the follow	ving minimum red	quirements wi	II be met:	
Notify the appropri	ate district office	nrior to soud	ding of well:	
Notify the appropriate ap				sh drilling rig:
17 11				t by circulating cement to the top; in all cases surface pipe <b>shall be set</b>
				he underlying formation.
4. If the well is dry ho	le, an agreemen	t between the	operator and the di	strict office on plug length and placement is necessary prior to plugging;
<ol><li>The appropriate dis</li></ol>	strict office will be	e notified befo	re well is either plug	gged or production casing is cemented in;
				ed from below any usable water to surface within 120 DAYS of spud date.
				#133,891-C, which applies to the KCC District 3 area, alternate II cementing
must be completed	l within 30 days o	of the spud da	te or the well shall b	be plugged. In all cases, NOTIFY district office prior to any cementing.
ubmitted Electron	nically			
				Remember to:
For KCC Use ONLY				- File Certification of Compliance with the Kansas Surface Owner Notification
API # 15 -				Act (KSONA-1) with Intent to Drill;
				- File Drill Pit Application (form CDP-1) with Intent to Drill;
Conductor pipe required		fe	eet	- File Completion Form ACO-1 within 120 days of spud date;
Minimum surface pipe red	quired	feet	per ALT. I	- File acreage attribution plat according to field proration orders;
Approved by:				Notify appropriate district office 48 hours prior to workover or re-entry;
				- Submit plugging report (CP-4) after plugging is completed (within 60 days);
This authorization expire (This authorization void if a		ithin 12 months	-f   -l - t -	- Obtain written approval before disposing or injecting salt water.
			or approval date i	obtain without approval bollors allopsolling of injecting start fraction

Mail to: KCC - Conservation Division, 130 S. Market - Room 2078, Wichita, Kansas 67202

Spud date: \_

please check the box below and return to the address below.

Well will not be drilled or Permit Expired	Date:	 
Signature of Operator or Agent:		



For KCC Use ONLY	
API # 15	

#### IN ALL CASES PLOT THE INTENDED WELL ON THE PLAT BELOW

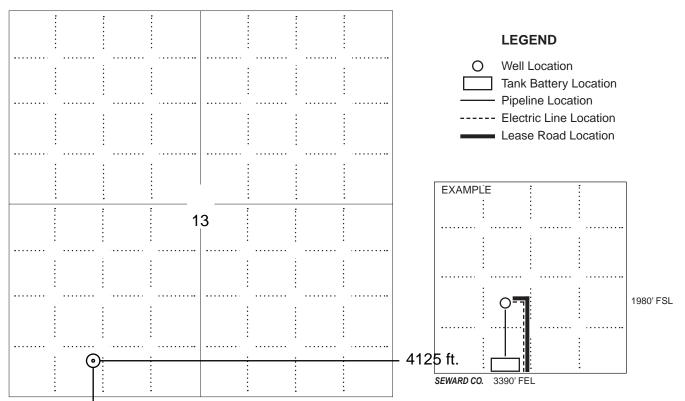
In all cases, please fully complete this side of the form. Include items 1 through 5 at the bottom of this page.

Operator:	Location of Well: County:
Lease:	feet from N / S Line of Section
Well Number:	feet from E / W Line of Section
Field:	Sec Twp S. R
Number of Acres attributable to well:	Is Section: Regular or Irregular
	If Section is Irregular, locate well from nearest corner boundary.  Section corner used: NE NW SE SW

#### **PLAT**

Show location of the well. Show footage to the nearest lease or unit boundary line. Show the predicted locations of lease roads, tank batteries, pipelines and electrical lines, as required by the Kansas Surface Owner Notice Act (House Bill 2032).

You may attach a separate plat if desired.




NOTE: In all cases locate the spot of the proposed drilling locaton.

### 495 ft.

#### In plotting the proposed location of the well, you must show:

- 1. The manner in which you are using the depicted plat by identifying section lines, i.e. 1 section, 1 section with 8 surrounding sections, 4 sections, etc.
- 2. The distance of the proposed drilling location from the south / north and east / west outside section lines.
- 3. The distance to the nearest lease or unit boundary line (in footage).
- 4. If proposed location is located within a prorated or spaced field a certificate of acreage attribution plat must be attached: (C0-7 for oil wells; CG-8 for gas wells).
- 5. The predicted locations of lease roads, tank batteries, pipelines, and electrical lines.



## Kansas Corporation Commission Oil & Gas Conservation Division

6 Form CDP-1

May 2010

Form must be Typed

## **APPLICATION FOR SURFACE PIT**

Submit in Duplicate

Operator Name:			License Number:	
Operator Address:				
Contact Person:			Phone Number:	
Lease Name & Well No.:			Pit Location (QQQQ):	
Type of Pit:  Emergency Pit  Burn Pit  Settling Pit  Drilling Pit  Haul-Off Pit  (If WP Supply API No. or Year Drilled)  Is the pit located in a Sensitive Ground Water A	Pit is:  Proposed Existing  If Existing, date constructed:  Pit capacity:  (bbls)  Area? Yes No		SecTwp R East WestFeet from North / South Line of SectionFeet from East / West Line of Section County Chloride concentration: mg/l mg/l mg/l reference from	
Is the bottom below ground level?  Yes No	Artificial Liner?	No	How is the pit lined if a plastic liner is not used?	
Pit dimensions (all but working pits):	Length (fee			
If the pit is lined give a brief description of the li material, thickness and installation procedure.			dures for periodic maintenance and determining acluding any special monitoring.	
Distance to nearest water well within one-mile of pit:		Depth to shallo Source of infor	west fresh water feet. mation:	
feet Depth of water wellfeet		measured	well owner electric log KDWR	
Emergency, Settling and Burn Pits ONLY:  Producing Formation:  Number of producing wells on lease:  Barrels of fluid produced daily:  Does the slope from the tank battery allow all s		Type of materia	over and Haul-Off Pits ONLY:  all utilized in drilling/workover:  king pits to be utilized:  procedure:	
Submitted Electronically  Drill pits must be closed within 365 days of spud date.				
KCC OFFICE USE ONLY  Liner Steel Pit RFAC RFAS				
Date Received: Permit Num	ber:	Permi	t Date: Lease Inspection: Yes No	



1196356

Form KSONA-1
January 2014
Form Must Be Typed
Form must be Signed
All blanks must be Filled

# CERTIFICATION OF COMPLIANCE WITH THE KANSAS SURFACE OWNER NOTIFICATION ACT

This form must be submitted with all Forms C-1 (Notice of Intent to Drill); CB-1 (Cathodic Protection Borehole Intent); T-1 (Request for Change of Operator Transfer of Injection or Surface Pit Permit); and CP-1 (Well Plugging Application).

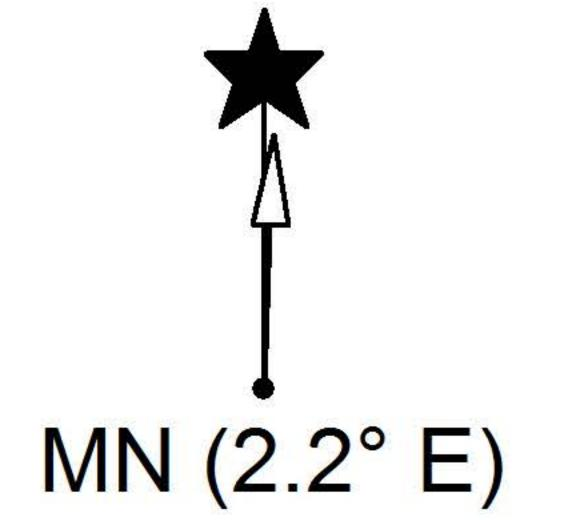
Any such form submitted without an accompanying Form KSONA-1 will be returned.

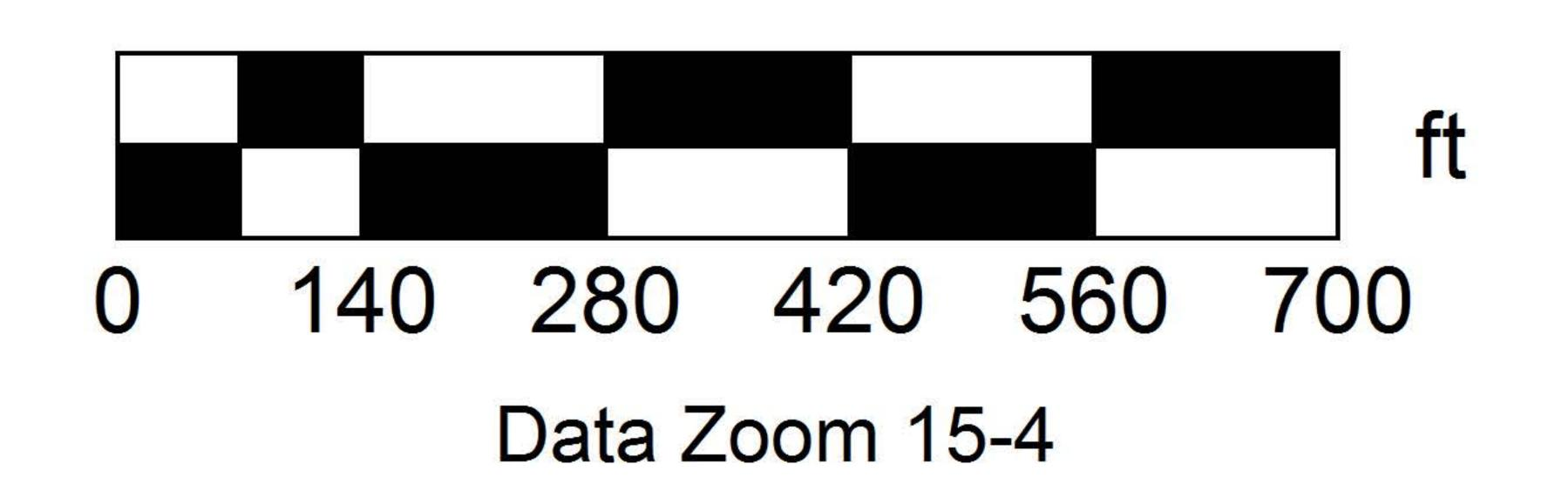
Select the corresponding form being filed: C-1 (Intent) CB-1	(Cathodic Protection Borehole Intent) T-1 (Transfer) CP-1 (Plugging Application)		
OPERATOR: License #	Well Location:		
Name:	SecTwpS. R East West		
Address 1:	County:		
Address 2:	Lease Name: Well #:		
City:	If filing a Form T-1 for multiple wells on a lease, enter the legal description of		
Contact Person:	the lease below:		
Phone: ( ) Fax: ( )			
Email Address:			
Surface Owner Information:			
Name:	sheet listing all of the information to the left for each surface owner. Surface owner information can be found in the records of the register of deeds for the		
Address 1:			
Address 2:			
City:			
the KCC with a plat showing the predicted locations of lease roads, tar are preliminary non-binding estimates. The locations may be entered a Select one of the following:  I certify that, pursuant to the Kansas Surface Owner Notice owner(s) of the land upon which the subject well is or will be CP-1 that I am filing in connection with this form; 2) if the form form; and 3) my operator name, address, phone number, fax,  I have not provided this information to the surface owner(s). I KCC will be required to send this information to the surface of task, I acknowledge that I must provide the name and address that I am being charged a \$30.00 handling fee, payable to the	acknowledge that, because I have not provided this information, the owner(s). To mitigate the additional cost of the KCC performing this is of the surface owner by filling out the top section of this form and KCC, which is enclosed with this form.  If the fee is not received with this form, the KSONA-1		
form and the associated Form C-1, Form CB-1, Form T-1, or Form CF  Submitted Electronically	- I wiii be returnea.		
T.			

Data use subject to license.

© DeLorme. XMap® 7.

www.delorme.com





Conservation Division Finney State Office Building 130 S. Market, Rm. 2078 Wichita, KS 67202-3802



Phone: 316-337-6200 Fax: 316-337-6211 http://kcc.ks.gov/

Sam Brownback, Governor

Shari Feist Albrecht, Chair Thomas E. Wright, Commissioner Jay Scott Emler, Commissioner

March 27, 2014

Bradley Kramer Kansas Resource Exploration & Development, LLC 9393 W 110TH ST, STE 500 OVERLAND PARK, KS 66210

Re: Drilling Pit Application Joeckel KR-52 SW/4 Sec.13-17S-22E Miami County, Kansas

#### Dear Bradley Kramer:

District staff has inspected the above referenced location and has determined that the reserve pit shall be constructed **without slots**, the bottom shall be flat and reasonably level, and the free fluids must be removed. The fluids are to be removed from the reserve pit as soon as practical after drilling operations have ceased.

If production casing is set all completion fluids shall be removed from the working pits daily. NO completion fluids or non-exempt wastes shall be placed in the reserve pit.

The fluids should be taken to an authorized disposal well. Please call the District Office at (620) 432-2300 when the fluids have been removed. Please file form CDP-5 (August 2008), Exploration and Production Waste Transfer, through KOLAR within 30 days of fluid removal.

A copy of this letter should be posted in the doghouse along with the approved Intent to **Drill**. If you have any questions or concerns please feel free to contact the District Office at (620) 432-2300.