

- If well will not be drilled or permit has expired (See: authorized expiration date)

please check the box below and return to the address below.

Well will not be drilled or Permit Expired Date: _

Signature of Operator or Agent:

For KCC	Use:
Effective	Date:
District #	·
SGA?	Yes No

KANSAS CORPORATION COMMISSION OIL & GAS CONSERVATION DIVISION

1218261

Form C-1
March 2010
Form must be Typed
Form must be Signed
All blanks must be Filled

NOTICE OF INTENT TO DRILL

Expected Spud Date:	month dav		Spot Description:		
	month day	year	Sec Twp	_S. R 🔲 E 🔲 W	
OPERATOR: License#			(0/0/0/0) feet from	N / S Line of Section	
Name:			feet from	E / W Line of Section	
Address 1:			Is SECTION: Regular Irregular?		
Address 2:			(Note: Locate well on the Section Plat on	ravarsa sida)	
Dity:			County:	,	
Contact Person:			Lease Name:		
Phone:			Field Name:		
CONTRACTOR: License#			Is this a Prorated / Spaced Field?	Yes No	
Name:			Target Formation(s):		
			Nearest Lease or unit boundary line (in footage):		
Well Drilled For:	Well Class: Ty	/pe Equipment:	Ground Surface Elevation:		
Oil Enh Rec	Infield	Mud Rotary	Water well within one-quarter mile:	Yes No	
Gas Storage	Pool Ext.	Air Rotary	Public water supply well within one mile:	Yes No	
Disposal	Wildcat	Cable	Depth to bottom of fresh water:		
Seismic ;# of Hol	les Other		Depth to bottom of usable water:		
Other:			Surface Pipe by Alternate:		
If OWWO: old well infor	mation as follows:		Length of Surface Pipe Planned to be set:		
			Length of Conductor Pipe (if any):		
Operator:			Projected Total Depth:		
Well Name:					
Original Completion Date: _	Original id	itai Deptii	Water Source for Drilling Operations:		
Directional, Deviated or Horizon	tal wellbore?	Yes No	Well Farm Pond Other:		
f Yes, true vertical depth:					
Bottom Hole Location:			DWR Permit #:(Note: Apply for Permit with DWF		
KCC DKT #:			Will Cores be taken?	Yes No	
			If Yes, proposed zone:		
			11 100, proposod 20110.		
			FIDAVIT		
The undersigned hereby affirm	ns that the drilling, com	pletion and eventual pl	ugging of this well will comply with K.S.A. 55 et. seq.		
It is agreed that the following r	minimum requirements	will be met:			
1. Notify the appropriate d	istrict office <i>prior</i> to sp	udding of well;			
2. A copy of the approved			h drilling rig;		
			by circulating cement to the top; in all cases surface pip	e shall be set	
through all unconsolidate					
	•		trict office on plug length and placement is necessary p	rior to plugging;	
		. 0	ged or production casing is cemented in; ed from below any usable water to surface within 120 DA	IVS of sould date	
			133,891-C, which applies to the KCC District 3 area, alte		
			e plugged. <i>In all cases, NOTIFY district office</i> prior to		
·	, ,		, , , , , , , , , , , , , , , , , , , ,	, 0	
ubmitted Electronica	allv				
	A11 y		Damage to a section		
For KCC Use ONLY			Remember to:	Owner Nation 1	
			- File Certification of Compliance with the Kansas Surface	ce Owner Notification	
		_	Act (KSONA-1) with Intent to Drill; - File Drill Pit Application (form CDP-1) with Intent to Dri	II·	
Conductor pipe required			- File Completion Form ACO-1 within 120 days of spud		
Minimum surface pipe required	d f	eet per ALT. I III	 File acreage attribution plat according to field proration 		
Approved by:			 Notify appropriate district office 48 hours prior to worke 		
			- Submit plugging report (CP-4) after plugging is comple		
This authorization expires: (This authorization void if drilling not started within 12 months of approval date.)			- Obtain written approval before disposing or injecting salt water.		

Mail to: KCC - Conservation Division, 130 S. Market - Room 2078, Wichita, Kansas 67202

Agent:

Spud date: _



For KCC Use ONLY	
API # 15	-

IN ALL CASES PLOT THE INTENDED WELL ON THE PLAT BELOW

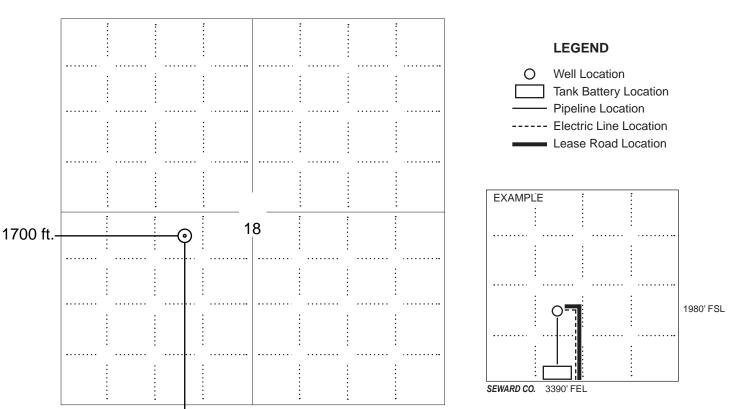
In all cases, please fully complete this side of the form. Include items 1 through 5 at the bottom of this page.

Operator:	Location of Well: County:
Lease:	feet from N / S Line of Section
Well Number:	feet from E / W Line of Section
Field:	Sec Twp S. R
Number of Acres attributable to well:	Is Section: Regular or Irregular
	If Section is Irregular, locate well from nearest corner boundary. Section corner used: NE NW SE SW

PLAT

Show location of the well. Show footage to the nearest lease or unit boundary line. Show the predicted locations of lease roads, tank batteries, pipelines and electrical lines, as required by the Kansas Surface Owner Notice Act (House Bill 2032).

You may attach a separate plat if desired.




NOTE: In all cases locate the spot of the proposed drilling locaton.

2310 ft.

In plotting the proposed location of the well, you must show:

- 1. The manner in which you are using the depicted plat by identifying section lines, i.e. 1 section, 1 section with 8 surrounding sections, 4 sections, etc.
- 2. The distance of the proposed drilling location from the south / north and east / west outside section lines.
- 3. The distance to the nearest lease or unit boundary line (in footage).
- 4. If proposed location is located within a prorated or spaced field a certificate of acreage attribution plat must be attached: (C0-7 for oil wells; CG-8 for gas wells).
- 5. The predicted locations of lease roads, tank batteries, pipelines, and electrical lines.



Kansas Corporation Commission Oil & Gas Conservation Division

Form CDP-1 May 2010 Form must be Typed

APPLICATION FOR SURFACE PIT

Submit in Duplicate

Operator Name:			License Number:
Operator Address:			
Contact Person:			Phone Number:
Lease Name & Well No.:			Pit Location (QQQQ):
Type of Pit: Emergency Pit Burn Pit Settling Pit Drilling Pit Haul-Off Pit (If WP Supply API No. or Year Drilled) Is the pit located in a Sensitive Ground Water A	Pit is: Proposed If Existing, date col Pit capacity: urea? Yes	Existing nstructed: (bbls)	SecTwp R East WestFeet from North / South Line of Section Feet from East / West Line of Section County Chloride concentration: mg/l mg/l mg/l reference from reference from mg/l mg/l mg/l reference from reference from mg/l reference from reference from mg/l reference from
Is the bottom below ground level? Yes No Artificial Liner? Yes N		No	How is the pit lined if a plastic liner is not used?
Pit dimensions (all but working pits):	Length (fee		
If the pit is lined give a brief description of the li material, thickness and installation procedure.			dures for periodic maintenance and determining acluding any special monitoring.
Distance to nearest water well within one-mile of	of pit:	Depth to shallo Source of infor	west fresh water feet. mation:
feet Depth of water wellfeet		measured	well owner electric log KDWR
Emergency, Settling and Burn Pits ONLY: Producing Formation: Number of producing wells on lease: Barrels of fluid produced daily: Does the slope from the tank battery allow all s		Type of materia	over and Haul-Off Pits ONLY: all utilized in drilling/workover: king pits to be utilized: procedure:
flow into the pit? Yes No Drill pits must be closed within 365 days of spud date. Submitted Electronically			
	KCC	OFFICE USE O	NLY Liner Steel Pit RFAC RFAS
Date Received: Permit Num	ber:	Permi	t Date: Lease Inspection: Yes No



1218261

Form KSONA-1
January 2014
Form Must Be Typed
Form must be Signed
All blanks must be Filled

CERTIFICATION OF COMPLIANCE WITH THE KANSAS SURFACE OWNER NOTIFICATION ACT

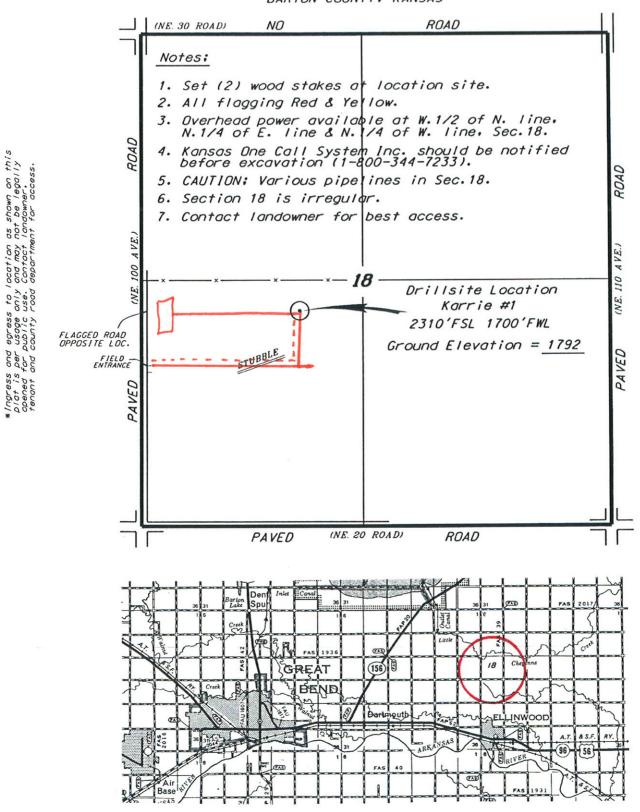
This form must be submitted with all Forms C-1 (Notice of Intent to Drill); CB-1 (Cathodic Protection Borehole Intent); T-1 (Request for Change of Operator Transfer of Injection or Surface Pit Permit); and CP-1 (Well Plugging Application).

Any such form submitted without an accompanying Form KSONA-1 will be returned.

Select the corresponding form being filed: C-1 (Intent) CB-1 (Cathodic Protection Borehole Intent) T-1 (Transfer) CP-1 (Plugging Application)

OPERATOR: License #	Well Location:		
Name:			
Address 1:	County:		
Address 2:	Lease Name: Well #:		
City:			
Contact Person:	the lease below:		
Phone: () Fax: ()			
Email Address:			
Surface Owner Information:			
Name:			
Address 1:	sheet listing all of the information to the left for each surface owner. Surface owner information can be found in the records of the register of deeds for the		
Address 2:	county, and in the real estate property tax records of the county treasurer.		
City:			
are preliminary non-binding estimates. The locations may be entered of	k batteries, pipelines, and electrical lines. The locations shown on the plat n the Form C-1 plat, Form CB-1 plat, or a separate plat may be submitted.		
Select one of the following:			
owner(s) of the land upon which the subject well is or will be le	Act (House Bill 2032), I have provided the following to the surface ocated: 1) a copy of the Form C-1, Form CB-1, Form T-1, or Form being filed is a Form C-1 or Form CB-1, the plat(s) required by this and email address.		
	cknowledge that, because I have not provided this information, the vner(s). To mitigate the additional cost of the KCC performing this		
task, I acknowledge that I must provide the name and address that I am being charged a \$30.00 handling fee, payable to the I			
that I am being charged a \$30.00 handling fee, payable to the I	CCC, which is enclosed with this form. fee with this form. If the fee is not received with this form, the KSONA-1		

RJM OIL COMPANY, INC. KARRIE LEASE SW. 1/4. SECTION 18. T19S. R11W BARTON COUNTY, KANSAS



Controlling data is based upon the best maps and photographs available to us and upon a regular section of land containing 640 ocres.

* Elevations derived from National Geodetic Vertical Datum

July 28, 2014

Abproximate section lines were determined using the normal standard of care of ailfield surveyors practicing in the state of Kansas. The section corners, which establish the precise section lines, were not necessarily located, and the exact location of the drills: the location in the section is not guaranteed. Therefore, the aperator securing this service and accepting this plot and all other parties relying thereon agree to half Central Kansas Diffield Services, Inc., it officers and employees harmless from all losses, costs and expenses and said entities released from any liability from incidental or consequential dampes

Conservation Division Finney State Office Building 130 S. Market, Rm. 2078 Wichita, KS 67202-3802



Phone: 316-337-6200 Fax: 316-337-6211 http://kcc.ks.gov/

Sam Brownback, Governor

Shari Feist Albrecht, Chair Jay Scott Emler, Commissioner Pat Apple, Commissioner

August 14, 2014

Chris Hoffman RJM Company PO BOX 256 CLAFLIN, KS 67525-0256

Re: Drilling Pit Application Karrie 1 SW/4 Sec.18-19S-11W Barton County, Kansas

Dear Chris Hoffman:

District staff has inspected the above referenced location and has determined that the reserve pit shall be constructed <u>without slots</u>, the bottom shall be flat and reasonably level and the free fluids must be removed. The fluids are to be removed from the reserve pit as soon as the Hutchinson Salt section has been drilled through and displacement of the fluids into the reserve pit has occurred. The fluids should be removed again within 72 hours after drilling operations have ceased.

If production casing is set all completion fluids shall be removed from the working pits daily. NO completion fluids or non-exempt wastes shall be placed in the reserve pit.

The fluids should be taken to an authorized disposal well. Please call the District Office at (785) 625-0550 when the fluids have been removed. Please file form CDP-5 (August 2008), Exploration and Production Waste Transfer, through KOLAR within 30 days of fluid removal.

A copy of this letter should be posted in the doghouse along with the approved Intent to Drill. If you have any questions or concerns please feel free to contact the District Office at (785) 625-0550.