

For KCC	Use:			
Effective	Date:			
District #				
SGA?	Yes	No		

KANSAS CORPORATION COMMISSION OIL & GAS CONSERVATION DIVISION

1230024

Form C-1

March 2010

Form must be Typed

Form must be Signed

All blanks must be Filled

NOTICE OF INTENT TO DRILL

	e (5) days prior to commencing well Surface Owner Notification Act, MUST be submitted with this form.			
Expected Spud Date:	Spot Description:			
month day year				
	(Q/Q/Q/Q) Section N / S Line of Section			
OPERATOR: License#	feet from E / W Line of Section			
Name:	Is SECTION: Regular Irregular?			
Address 1:				
Address 2: State: Zip: +	(Note: Locate well on the Section Plat on reverse side)			
Contact Person:	County:			
Phone:	Lease Name: Well #:			
CONTRACTOR: Linear II	Field Name:			
CONTRACTOR: License#	Is this a Prorated / Spaced Field?			
Name:	Target Formation(s):			
Well Drilled For: Well Class: Type Equipment:	Nearest Lease or unit boundary line (in footage):			
Oil Enh Rec Infield Mud Rotary	Ground Surface Elevation:feet MSL			
Gas Storage Pool Ext. Air Rotary	Water well within one-quarter mile:			
Disposal Wildcat Cable	Public water supply well within one mile: Yes No			
Seismic ;# of Holes Other	Depth to bottom of fresh water:			
Other:	Depth to bottom of usable water:			
	Surface Pipe by Alternate: II			
If OWWO: old well information as follows:	Length of Surface Pipe Planned to be set:			
Operator:	Length of Conductor Pipe (if any):			
Well Name:	Projected Total Depth:			
Original Completion Date: Original Total Depth:	Formation at Total Depth:			
	Water Source for Drilling Operations:			
Directional, Deviated or Horizontal wellbore? Yes No	Well Farm Pond Other:			
If Yes, true vertical depth:	DWR Permit #:			
Bottom Hole Location:	(Note: Apply for Permit with DWR)			
KCC DKT #:	Will Cores be taken?			
	If Yes, proposed zone:			
ΛE	FIDAVIT			
The undersigned hereby affirms that the drilling, completion and eventual pl				
	ugging of this well will comply with N.O.A. 33 et. seq.			
It is agreed that the following minimum requirements will be met:				
1. Notify the appropriate district office <i>prior</i> to spudding of well;				
2. A copy of the approved notice of intent to drill shall be posted on each	5 5,			
The minimum amount of surface pipe as specified below shall be set through all unconsolidated materials plus a minimum of 20 feet into the				
	strict office on plug length and placement is necessary <i>prior to plugging</i> ;			
5. The appropriate district office will be notified before well is either plug	, , , , , , , , , , , , , , , , , , , ,			
6. If an ALTERNATE II COMPLETION, production pipe shall be cemented	ed from below any usable water to surface within 120 DAYS of spud date.			
	133,891-C, which applies to the KCC District 3 area, alternate II cementing			
must be completed within 30 days of the spud date or the well shall b	e plugged. In all cases, NOTIFY district office prior to any cementing.			
Submitted Electronically				
	Remember to:			
For KCC Use ONLY	- File Certification of Compliance with the Kansas Surface Owner Notification			
API # 15	Act (KSONA-1) with Intent to Drill;			
Conductor pipe requiredfeet	- File Drill Pit Application (form CDP-1) with Intent to Drill;			
	- File Completion Form ACO-1 within 120 days of spud date;			
Minimum surface pipe requiredfeet per ALTIII	- File acreage attribution plat according to field proration orders;			
Approved by:	Notify appropriate district office 48 hours prior to workover or re-entry; Submit alwaying report (CD A) offer alwaying in completed (within 60 days).			
This authorization expires:	- Submit plugging report (CP-4) after plugging is completed (within 60 days);			
(This authorization void if drilling not started within 12 months of approval date.)	- Obtain written approval before disposing or injecting salt water.			

Mail to: KCC - Conservation Division, 130 S. Market - Room 2078, Wichita, Kansas 67202

Spud date: _

If well will not be drilled or permit has expired (See: authorized expiration date) please check the box below and return to the address below.

Well will not be drilled or Permit Expired	Date:	
Signature of Operator or Agent:		

m

Side Two



For KCC Use ONLY	
API # 15	_

IN ALL CASES PLOT THE INTENDED WELL ON THE PLAT BELOW

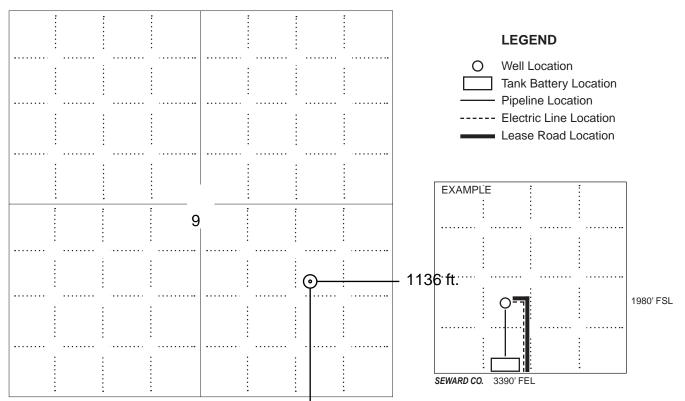
In all cases, please fully complete this side of the form. Include items 1 through 5 at the bottom of this page.

Operator:	Location of Well: County:		
Lease:	feet from N / S Line of Section		
Well Number:	feet from E / W Line of Section		
Field:	Sec Twp S. R		
Number of Acres attributable to well:	Is Section: Regular or Irregular		
	If Section is Irregular, locate well from nearest corner boundary. Section corner used: NE NW SE SW		

PLAT

Show location of the well. Show footage to the nearest lease or unit boundary line. Show the predicted locations of lease roads, tank batteries, pipelines and electrical lines, as required by the Kansas Surface Owner Notice Act (House Bill 2032).

You may attach a separate plat if desired.



NOTE: In all cases locate the spot of the proposed drilling locaton.

1578 ft.

In plotting the proposed location of the well, you must show:

- 1. The manner in which you are using the depicted plat by identifying section lines, i.e. 1 section, 1 section with 8 surrounding sections, 4 sections, etc.
- 2. The distance of the proposed drilling location from the south / north and east / west outside section lines.
- 3. The distance to the nearest lease or unit boundary line (in footage).
- 4. If proposed location is located within a prorated or spaced field a certificate of acreage attribution plat must be attached: (C0-7 for oil wells; CG-8 for gas wells).
- 5. The predicted locations of lease roads, tank batteries, pipelines, and electrical lines.



KANSAS CORPORATION COMMISSION OIL & GAS CONSERVATION DIVISION

230024

Form CDP-1
May 2010
Form must be Typed

APPLICATION FOR SURFACE PIT

Submit in Duplicate

Operator Name:			License Number:	
Operator Address:				
Contact Person:			Phone Number:	
Lease Name & Well No.:			Pit Location (QQQQ):	
Type of Pit: Emergency Pit Burn Pit Settling Pit Drilling Pit Haul-Off Pit (If WP Supply API No. or Year Drilled) Is the pit located in a Sensitive Ground Water A	Pit is: Proposed Existing If Existing, date constructed: Pit capacity: (bbls)		SecTwp R East WestFeet from North / South Line of SectionFeet from East / West Line of Section County Chloride concentration: mg/l mg/l mg/l reference from	
Is the bottom below ground level? Yes No	Artificial Liner?	No	How is the pit lined if a plastic liner is not used?	
Pit dimensions (all but working pits):	Length (fee			
If the pit is lined give a brief description of the li material, thickness and installation procedure.			dures for periodic maintenance and determining acluding any special monitoring.	
Distance to nearest water well within one-mile of	of pit:	Depth to shallo Source of infor	west fresh water feet. mation:	
feet Depth of water wellfeet		measured	well owner electric log KDWR	
Emergency, Settling and Burn Pits ONLY: Producing Formation: Number of producing wells on lease: Barrels of fluid produced daily: Does the slope from the tank battery allow all s		Type of materia	over and Haul-Off Pits ONLY: all utilized in drilling/workover: king pits to be utilized: procedure:	
Submitted Electronically Drill pits must be closed within 365 days of spud date.				
KCC OFFICE USE ONLY Liner Steel Pit RFAC RFAS				
Date Received: Permit Num	ber:	Permi	t Date: Lease Inspection: Yes No	



Kansas Corporation Commission Oil & Gas Conservation Division

1230024

Form KSONA-1
January 2014
Form Must Be Typed
Form must be Signed
All blanks must be Filled

CERTIFICATION OF COMPLIANCE WITH THE KANSAS SURFACE OWNER NOTIFICATION ACT

This form must be submitted with all Forms C-1 (Notice of Intent to Drill); CB-1 (Cathodic Protection Borehole Intent); T-1 (Request for Change of Operator Transfer of Injection or Surface Pit Permit); and CP-1 (Well Plugging Application).

Any such form submitted without an accompanying Form KSONA-1 will be returned.

Select the corresponding form being filed: C-1 (Intent) CB-1	(Cathodic Protection Borehole Intent) T-1 (Transfer) CP-1 (Plugging Application)		
OPERATOR: License #	Well Location:		
Name:	SecTwpS. R East West		
Address 1:	County:		
Address 2:	Lease Name: Well #:		
City:	9		
Contact Person:	the lease below:		
Phone: () Fax: ()			
Email Address:			
Surface Owner Information:			
Name:	sheet listing all of the information to the left for each surface owner. Surface owner information can be found in the records of the register of deeds for the		
Address 1:			
Address 2:			
City:			
the KCC with a plat showing the predicted locations of lease roads, tar are preliminary non-binding estimates. The locations may be entered a Select one of the following: I certify that, pursuant to the Kansas Surface Owner Notice owner(s) of the land upon which the subject well is or will be CP-1 that I am filing in connection with this form; 2) if the form form; and 3) my operator name, address, phone number, fax, I have not provided this information to the surface owner(s). I KCC will be required to send this information to the surface of task, I acknowledge that I must provide the name and address that I am being charged a \$30.00 handling fee, payable to the	acknowledge that, because I have not provided this information, the owner(s). To mitigate the additional cost of the KCC performing this is of the surface owner by filling out the top section of this form and KCC, which is enclosed with this form. If the fee is not received with this form, the KSONA-1		
form and the associated Form C-1, Form CB-1, Form T-1, or Form CF Submitted Electronically	- I wiii be returnea.		
T.			

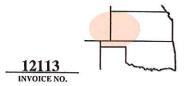


001432 PLAT NO.

Pro-Stake LLC Oil Field & Construction Staking

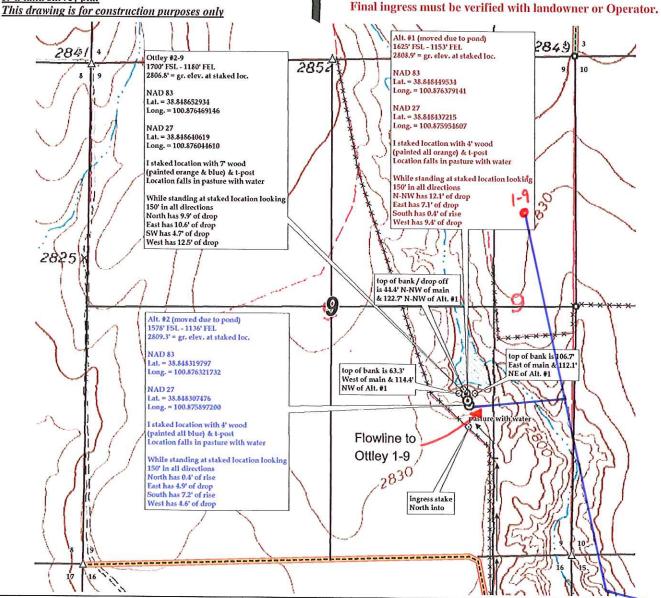
P.O. Box 2324 Garden City, Kansas 67846 Office/Fax: (620) 276-6159

Cell: (620) 272-1499 burt@pro-stakellc.kscoxmail.com



Shakespeare Oil Company, Inc. Ottley #2-9 LEASE NAME

Logan County, KS 14s COUNTY Sec. Main = 1700' FSL - 1180' FEL gr. elev. = 2806.8' Twp. Rng. Alt. #1 = 1625' FSL - 1153' FEL gr. elev. = 2808.9' Alt. #2 = 1578' FSL - 1136' FEL gr. elev. = 2809.3' 1" = 1000" SCALE:_ Sept. 3rd, 2014 Directions: From the South side of Oakley, Ks at the Kent C. MEASURED BY:_ intersection of Hwy 40 & Hwy 83 South - Now go 19 miles South Norby S. DRAWN BY: _ on Hwy 83 - Now go 1.3 miles SW on trail - Now go Approx. 2790' N-NW through pasture which is approx. 0.2 mile West of the AUTHORIZED BY: Alex B. SE corner of 9-14s-32w - Now go approx. 1380' North to ingress stake North into - Now go approx. 320' North through pasture into This drawing does not constitute a monumented survey main staked location. or a land survey plat



Conservation Division 266 N. Main St., Ste. 220 Wichita, KS 67202-1513



Phone: 316-337-6200 Fax: 316-337-6211 http://kcc.ks.gov/

Sam Brownback, Governor

Shari Feist Albrecht, Chair Jay Scott Emler, Commissioner Pat Apple, Commissioner

November 03, 2014

Don Williams Shakespeare Oil Co., Inc. 202 W MAIN ST SALEM, IL 62881-1519

Re: Drilling Pit Application Ottley 2-9 SE/4 Sec.09-14S-32W Logan County, Kansas

Dear Don Williams:

District staff has inspected the above referenced location and has determined that the reserve pit shall be constructed <u>without slots</u>, the bottom shall be flat and reasonably level, and the free fluids must be removed. The fluids are to be removed from the reserve pit within 72 hours of completion of drilling operations.

KEEP PITS away from draw/drainage.

If production casing is set all completion fluids shall be removed from the working pits daily. NO completion fluids or non-exempt wastes shall be placed in the reserve pit.

The fluids should be taken to an authorized disposal well. Please call the District Office at (785) 625-0550 when the fluids have been removed. Please file form CDP-5 (August 2008), Exploration and Production Waste Transfer, through KOLAR within 30 days of fluid removal.

A copy of this letter should be posted in the doghouse along with the approved Intent to **Drill**. If you have any questions or concerns please feel free to contact the District Office at (785) 625-0550.