Kansas Corporation Commission 1252979

June 2011 Form must be Typed Form must be signed

TEMPORARY ABANDONMENT WELL APPLICATION All blanks must be complete

OPERATOR: License#					API No. 15-																
DPERATOR: License#					Spot Description:																
Address 1:					-1	Sec.				Ξ 🗌 W											
Address 2:							feet fro	m N /	S Line of	f Section											
City:										Section											
Contact Person:					GPS Locati	on: Lat:	, Lor	ng:	(e.gxxx.xxxxx)												
Phone:()					Datum: NAD27 NAD83 WGS84 County: Elevation: GL KB Lease Name: Well #: Well #: Well Type: (check one) Oil Gas																
											Field Contact Person Phone: ()					SWD Permit #: ENHR Permit #:					
											icia contact i cisoni i none.					_	orage Permit #:				
					Spud Date:		Date Sh	ut-In:													
	Conductor	Surfa	ice	Pro	duction	Intermediate	Lin	er	Tubing												
Size																					
Setting Depth																					
Amount of Cement																					
Top of Cement																					
Bottom of Cement																					
Casing Fluid Level from Surfac	ce:		How Dete	ermined?				Date	e:												
Casing Squeeze(s):	to w /	<i>'</i>	sacks of cen	nent,	to	w/	sacks of c	ement. Date	e:												
Do you have a valid Oil & Gas		_			(ιορ)	(bottom)															
Depth and Type: Junk in H	Hole at	Tools in Ho	le at	Cas	sing Leaks:	Yes No De	pth of casing leak(s):													
Type Completion: ALT. I																					
Packer Type:																					
Total Depth:	pth: Plug Back Depth: Plu					Plug Back Method:															
Geological Date:																					
Formation Name	Formation	Top Formation	on Base			Complet	tion Information														
l		•		Perfor	ation Interval	to		le Interval	to	Feet											
2		to				to	·			Feet											
INDED DENIALTY OF DED II	IDV I LIEDEDV ATTE	50T TU AT TUE	INFORMAT	TIONI CON	ITAINED LIEE	EIN IS TOLIE AND	COBBECTTOTU	E DECT OF	MV KNOWI E	DOE											
		5	Submitte	ed Elec	ctronicall	у															
Do NOT Write in This Space - KCC USE ONLY	Date Tested: Results:		sults:	Date Plugged:		Date Repaired	: Date P	e Put Back in Service:													
Review Completed by:				_ Comm	ents:																
TA Approved: Yes	Denied Date:																				

Mail to the Appropriate KCC Conservation Office:






MASTRE TRUST #1-11 03/23/2015 01:08:34PM



Producing Shot Manual Input

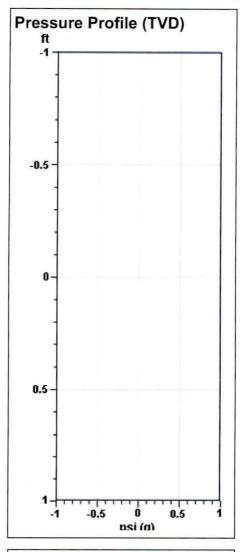


Manually Entered Production

Liquid Level *.* ft Percent Liquid 100.00%

Static Bottomhole Pressure *.* psi (g) @ *.* ft

2695 ft Static Liquid Level *.* ft Oil Column Height *.* ft Water Column Height

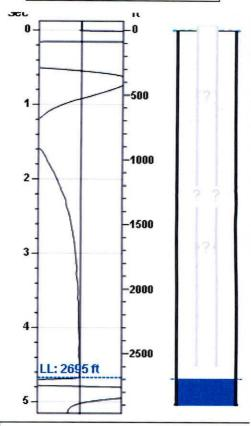


Well Test Oil *.* BBL/D *.* BBL/D Water

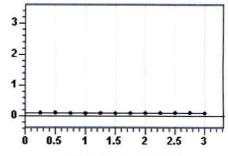
Comments and Recommendations

well is TA - Acoustic Test

Static Shot 03/23/2015 01:08:34PM



Casing Pressure Buildup



Delta Time, Minutes

Casing Pressure	0.1 psi (g)
Buildup	0.0 psi (g)
Buildup Time	3 min 0 sec
Gas Gravity	

Casing Pressure

Pressure 0.1 psi (g)

Annular Gas Flow

Gas Flow *.* Mscf/D Conservation Division District Office No. 2 3450 N. Rock Road Building 600, Suite 601 Wichita, KS 67226



Phone: 316-630-4000 Fax: 316-630-4005 http://kcc.ks.gov/

Sam Brownback, Governor

Shari Feist Albrecht, Chair Jay Scott Emler, Commissioner Pat Apple, Commissioner

June 05, 2015

Mindy Wooten Trek AEC, LLC 155 N MARKET STE 710 WICHITA, KS 67202-1821

Re: Temporary Abandonment API 15-113-21346-00-00 Mastre Trust 1-11 SE/4 Sec.11-19S-02W McPherson County, Kansas

Dear Mindy Wooten:

- "Your temporary abandonment (TA) application for the well listed above has been approved. In accordance with K.A.R. 82-3-111 the TA status of this well will expire 06/05/2016.
- * If you return this well to service or plug it, please notify the District Office.
- * If you sell this well you are required to file a Transfer of Operator form, T-1.
- * If the well will remain temporarily abandoned, you must submit a new TA application, CP-111, before 06/05/2016.

You may contact me at the number above if you have questions.

Very truly yours,

Hunter Clark "