Kansas Corporation Commission 1258170

Form CP-111 June 2011 Form must be Typed Form must be signed

TEMPORARY ABANDONMENT WELL APPLICATION

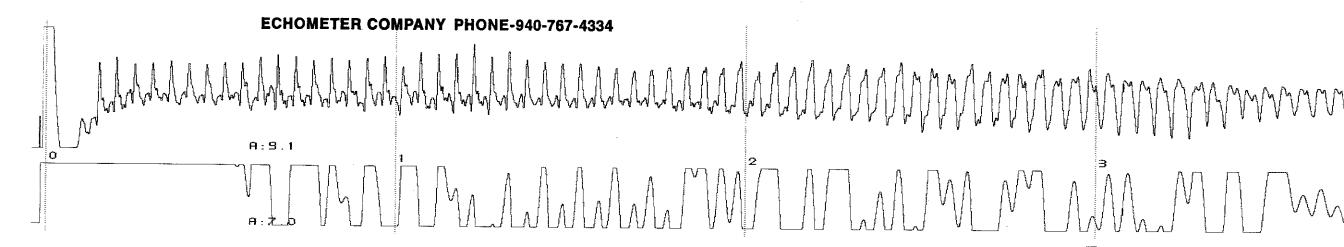
All blanks must be complete

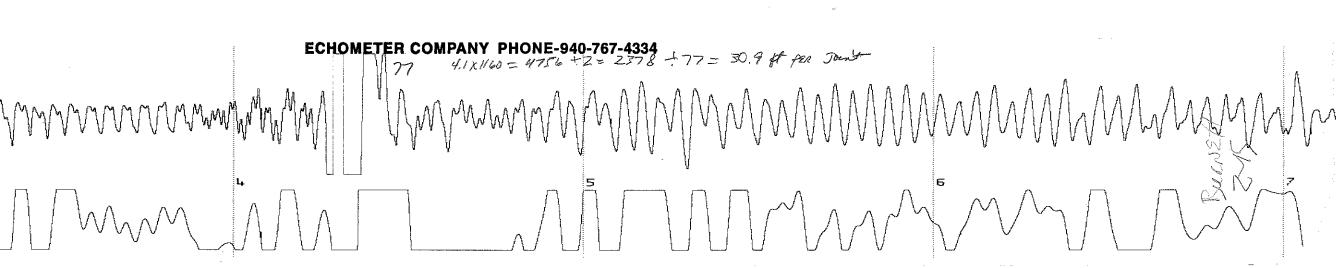
OPERATOR: License#				API No. 15 Spot Description:					
Address 2:						feet from			
City:	State:	Zip: +		feet from E / W Line of Section					
Contact Person:				GPS Location: Lat:, Long:					
Phone:()			County: Elevation: GL KB Lease Name: Well #:						
									Field Contact Person:
Field Contact Person Phon	ne:()_			SWD Permit #: ENHR Permit #:					
	,				orage Permit #:	Date Shu	t-In:		
	Conductor	Surface	Dr	oduction	Intermediate	Line	<u> </u>	Tubing	
Size	Conductor	Surface	FI	oduction	memediate	Lille	·	Tubing	
Setting Depth									
Amount of Cement									
Top of Cement									
Bottom of Cement									
Depth and Type:	T. I ALT. II Depth o	f: DV Tool:(depth)	w / _	Set at:	s of cement Po	rt Collar:(depth)	w/	_ sack o	f cement
Geological Date:									
Formation Name		Top Formation Base			•	tion Information			
1	At:	toFeet	Perfo	oration Interval				_ to	Feet
2	At:	to Feet	Perfo	ration Interval	to	Feet or Open Hole	Interval	to	Feet
UNDER REMAITY OF RE	D IIIDV I LIEDEDV ATTE			ectronicall		CODDECTION	DECT OF MV I	/NOM/I E	DOE
Do NOT Write in This Space - KCC USE ONLY	Date Tested:	Tested: Results:			Date Plugged:	Date Repaired:	Date Put Ba	ck in Serv	ice:
Review Completed by:			Comr	nents:					
TA Approved: Yes	Denied Date:								
		Mail to the App	ropriate	KCC Conserv	/ation Office:				

from take last too too too to and from gamps made and first last	KCC District Office #1 - 210 E. Frontview, Suite A, Dodge City, KS 67801	Phone 620.225.8888
No.	KCC District Office #2 / UPGS - 3450 N. Rock Road, Building 600, Suite 601, Wichita, KS 67226	Phone 316.630.4000
	KCC District Office #3 - 1500 SW Seventh Steet, Chanute, KS 66720	Phone 620.432.2300
Base Street System State State System States	KCC District Office #4 - 2301 E. 13th Street, Hays, KS 67601-2651	Phone 785.625.0550

ECHOMETER COMPANY PHONE-940-767-4334


ΔP ΔT	JOINTS TO LIQUID. DISTANCE TO LIQUI PBHP SBHP	77 D 2378	COLLAR P-P mV 0.165 A: 9.1 UPPER LIQUID P-P mV 0.407 A: 7.0	GENERATE PULSE
	PROD RATE EFF, % MAX PRODUCTION			11.6






ECHOMETER COMPANY PHONE-940-767-4334

ΔP ΔT	JOINTS TO LIQUID. DISTANCE TO LIQUI PBHP SBHP	77 D 2378	COLLAR P-P mV 0.165 A: 9.1 UPPER LIQUID P-P mV 0.407 A: 7.0	GENERATE PULSE
	PROD RATE EFF, % MAX PRODUCTION			11.6





Conservation Division District Office No. 1 210 E. Frontview, Suite A Dodge City, KS 67801



Phone: 620-225-8888 Fax: 620-225-8885 http://kcc.ks.gov/

Sam Brownback, Governor

Shari Feist Albrecht, Chair Jay Scott Emler, Commissioner Pat Apple, Commissioner

July 17, 2015

Katie Wright Chesapeake Operating, Inc. 6100 N WESTERN AVE PO BOX 18496 OKLAHOMA CITY, OK 73118-0496

Re: Temporary Abandonment API 15-075-20488-00-00 BURNETT 2-15 NW/4 Sec.15-21S-40W Hamilton County, Kansas

Dear Katie Wright:

"Your temporary abandonment (TA) application for the well listed above has been approved. In accordance with K.A.R. 82-3-111 the TA status of this well will expire 07/17/2016.

- * If you return this well to service or plug it, please notify the District Office.
- * If you sell this well you are required to file a Transfer of Operator form, T-1.
- * If the well will remain temporarily abandoned, you must submit a new TA application, CP-111, before 07/17/2016.

You may contact me at the number above if you have questions.

Very truly yours,

Scott Alberg"