KANSAS CORPORATION COMMISSION 1262174

Form CP-111 June 2011 Form must be Typed Form must be signed All blanks must be complete

TEMPORARY ABANDONMENT WELL APPLICATION

OPERATOR: License#				API No. 15-	API No. 15					
Name:				Spot Descri	Spot Description:					
Address 1:				.	Se	c Twp	S. R		E 🗌 W	
Address 2:						feet fro				
City:	State:	Zip:	+	CRS Locatio	GPS Location: Lat:, Long:					
Contact Person:				GF 5 LOCalit	GPS Location: Lat:, Long:, Long:, Datum: NAD27 NAD83 WGS84					
Phone:()						Elevation:		GI	КВ	
Contact Person Email:										
Field Contact Person:						Dil 🗌 Gas 🗌 OG 🗌				
Field Contact Person Phon						E	NHR Permit #	:		
	//									
				Spud Date:		Date S	nut-In:			
	Conductor	Surfac	e I	Production	Intermedia	ate Li	iner	Tubing	I	
Size										
Setting Depth										
Amount of Cement										
Top of Cement										
Bottom of Cement										
Casing Fluid Level from Su	Irface:		How Determine	d?			Date	:		
Casing Squeeze(s):										
Do you have a valid Oil & O	Gas Lease? 🗌 Yes	No								
Depth and Type: Dunk	in Hole at	Tools in Hole	at (Casing Leaks:	Yes No	Depth of casing leak	(s):			
Type Completion:									of cement	
			,				ı)	0.00000		
Packer Type:										
	Plug B	ack Depth:		Plug Back Method	od:					
Total Depth:										
Total Depth:										
Geological Date:	Formatio	n Top Formation	n Base		Comp	pletion Information				
Total Depth: Geological Date: Formation Name 1				rforation Interval _		bletion Information	ole Interval	to	Feet	

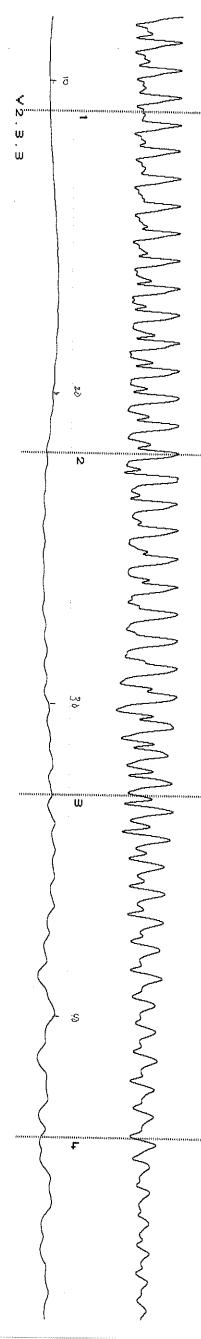
Submitted Electronically

Do NOT Write in This Space - KCC USE ONLY	Date Tested:	Results:	Date Plugged:	Date Repaired:	Date Put Back in Service:
Review Completed by:		Comments:			
TA Approved: 🗌 Yes 🗌 [Denied Date:				

Mail to the Appropriate KCC Conservation Office:

There has no no no as and had been and many	KCC District Office #1 - 210 E. Frontview, Suite A, Dodge City, KS 67801	Phone 620.225.8888
	KCC District Office #2 / UPGS - 3450 N. Rock Road, Building 600, Suite 601, Wichita, KS 67226	Phone 316.630.4000
1 1	KCC District Office #3 - 1500 SW Seventh Steet, Chanute, KS 66720	Phone 620.432.2300
and any basis from the provided from the provide	KCC District Office #4 - 2301 E. 13th Street, Hays, KS 67601-2651	Phone 785.625.0550

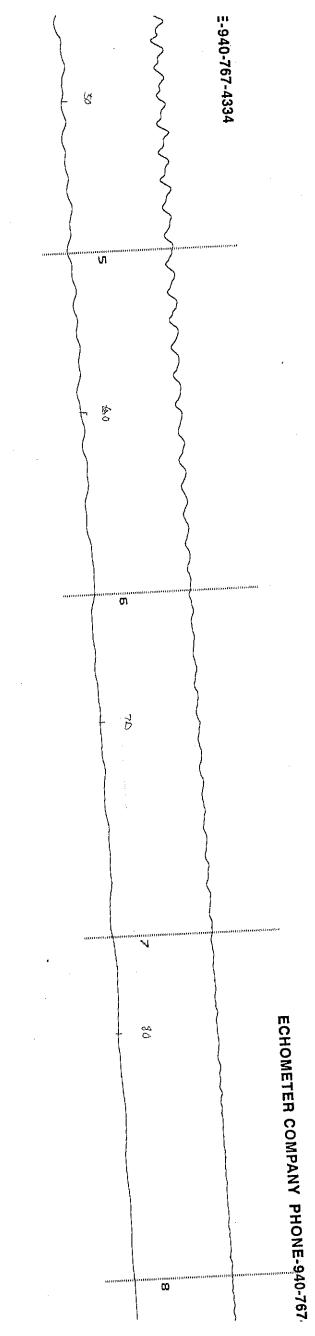
LIQUID LEVEL A: 6,6 P-P 0,082 mV)-767-4334 08/24/2015 08:56:11 QUIET WELL LOWER COLLARS A: 7.5 P-P 0.301 mV	
11.6 VOLTS	GENERATE PULSE	
	5	
Р Б б б 7 б 7 б 8	ECHOMETER COMPANY PHONE-940-767-433	·

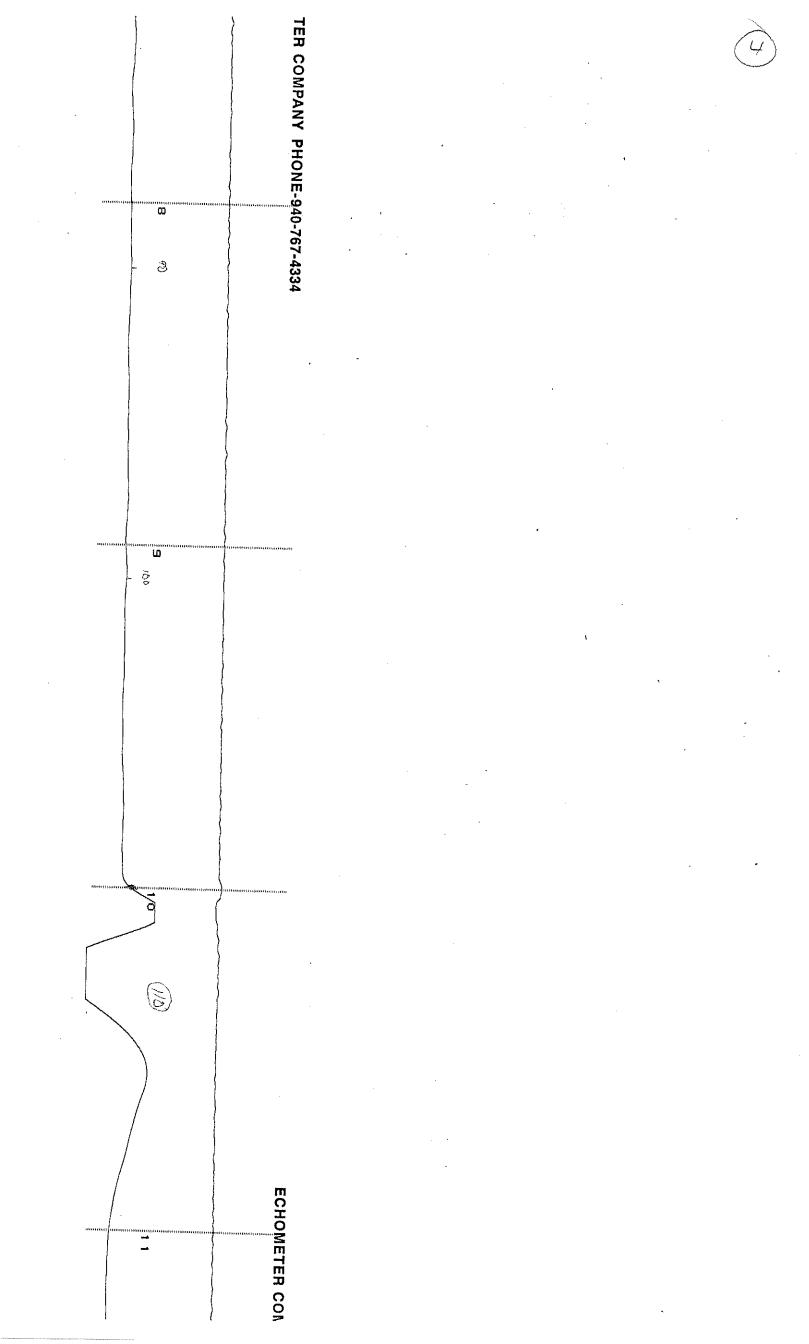


ECHOMETER COMPANY PHONE-940-767

3-940-767-4334







Conservation Division District Office No. 4 2301 E. 13th Street Hays, KS 67601-2651



Phone: 785-625-0550 Fax: 785-625-0564 http://kcc.ks.gov/

Shari Feist Albrecht, Chair Jay Scott Emler, Commissioner Pat Apple, Commissioner Sam Brownback, Governor

August 25, 2015

Bill Robinson TexKan Exploration LLC 307 NW 3RD ST PO BOX H PLAINVILLE, KS 67663

Re: Temporary Abandonment API 15-065-21989-00-00 HURLBUT 2 NE/4 Sec.21-09S-24W Graham County, Kansas

Dear Bill Robinson:

"Your temporary abandonment (TA) application for the well listed above has been approved. In accordance with K.A.R. 82-3-111 the TA status of this well will expire 08/25/2016.

* If you return this well to service or plug it, please notify the District Office.

* If you sell this well you are required to file a Transfer of Operator form, T-1.

* If the well will remain temporarily abandoned, you must submit a new TA application, CP-111, before 08/25/2016.

You may contact me at the number above if you have questions.

Very truly yours,

RICHARD WILLIAMS"