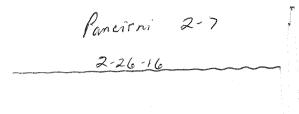
Form CP-111 June 2011 Form must be Typed Form must be signed

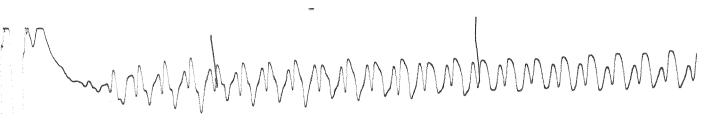
TEMPORARY ABANDONMENT WELL APPLICATION

All blanks must be complete

| OPERATOR: License# | | | | API No. 15- | | | | |
|--|------------------------|-----------------------|---------------|--|---------------------|--------------------------|----------------------|--|
| Name: | | | | Spot Description: | | | | |
| Address 1: | | | | | Sec | Twp S. R | 🗆 E 🔲 W | |
| Address 2: | | | | | | feet from N | | |
| City: | State: | Zip: + | | | | feet from E | | |
| Contact Person: | | | | GPS Location: Lat:, Long: | | | | |
| Phone:() | | | | | | wG584 evation: | □ GL □ KB | |
| Contact Person Email: | | | | | | Well: | _ _ | |
| Field Contact Person: | | | | Well Type: (check one) Oil Gas OG WSW Other: | | | | |
| Field Contact Person Phor | | | | l | | ENHR Permi | it #: | |
| | , | | | _ | orage Permit #: | Date Shut-In: | | |
| | Conductor | Surface | Pro | duction | Intermediate | Liner | Tubing | |
| Size | | | | | | | | |
| Setting Depth | | | | | | | | |
| Amount of Cement | | | | | | | | |
| Top of Cement | | | | | | | | |
| Bottom of Cement | | | | | | | | |
| Depth and Type: Junk Type Completion: AL Packer Type: Total Depth: Geological Date: | T. I ALT. II Depth o | f: DV Tool:(depth) | w / _ Inch | Set at: | s of cement Port Co | ollar: w / _ (depth) | | |
| Formation Name | Formation ¹ | Top Formation Base | | | Completion | Information | | |
| 1 | At: to Feet Per | | Perfo | oration Interval to Feet or Open Hole Interval to Fe | | | to Feet | |
| 2 | At: | to Feet | | | | et or Open Hole Interval | | |
| IINDED DENALTY OF DE | D IIIDV I LIEDEDV ATTE | | | ctronically | | BBEATTATUE BEAT A | E MV IZNOMI EDGE | |
| Do NOT Write in This Space - KCC USE ONL | Date Tested: | Date Tested: Results: | | | Date Plugged: | Date Repaired: Date | Put Back in Service: | |
| Review Completed by: | | | Comm | nents: | | | | |
| TA Approved: Yes | Denied Date: | | | | | | | |
| | | Mail to the App | ropriate I | KCC Conserv | ration Office: | | | |
| i | | | | | | | | |

| Notes been from the total gas foots and made that the total | KCC District Office #1 - 210 E. Frontview, Suite A, Dodge City, KS 67801 | Phone 620.225.8888 |
|--|---|--------------------|
| These than the same has been seen that the same than the s | KCC District Office #2 / UPGS - 3450 N. Rock Road, Building 600, Suite 601, Wichita, KS 67226 | Phone 316.630.4000 |
| The control of the co | KCC District Office #3 - 1500 SW Seventh Steet, Chanute, KS 66720 | Phone 620.432.2300 |
| Similar Street S | KCC District Office #4 - 2301 E. 13th Street, Hays, KS 67601-2651 | Phone 785.625.0550 |






ECHOMETER COMPANY 5001 DITTO LANE, WICHITA FALLS, TEXA



\S 76302

ECHOMET



Pancirni 2-7 67 JTF, 2195 FTF, 2228 FAP - Static- TA

Conservation Division District Office No. 4 2301 E. 13th Street Hays, KS 67601-2651



Phone: 785-625-0550 Fax: 785-625-0564 http://kcc.ks.gov/

Sam Brownback, Governor

Jay Scott Emler, Chairman Shari Feist Albrecht, Commissioner Pat Apple, Commissioner

March 07, 2016

Francis Hitschmann Murfin Drilling Co., Inc. 250 N WATER STE 300 WICHITA, KS 67202-1216

Re: Temporary Abandonment API 15-153-21087-00-00 Pancirni 2-7 SE/4 Sec.07-02S-36W Rawlins County, Kansas

Dear Francis Hitschmann:

- "Your temporary abandonment (TA) application for the well listed above has been approved. In accordance with K.A.R. 82-3-111 the TA status of this well will expire 03/07/2017.
- * If you return this well to service or plug it, please notify the District Office.
- * If you sell this well you are required to file a Transfer of Operator form, T-1.
- * If the well will remain temporarily abandoned, you must submit a new TA application, CP-111, before 03/07/2017.

You may contact me at the number above if you have questions.

Very truly yours,

RICHARD WILLIAMS"