1358148

Form CP-111

March 2017

Form must be Typed

Form must be signed

# **TEMPORARY ABANDONMENT WELL APPLICATION**

All blanks must be complete

OPERATOR: License#				API No. 15-															
Name:				Spot Description:															
Address 1:					Sec	Twp	S. R	EW											
Address 2:				feet from N / S Line of Section															
				feet from E / W Line of Section															
				GPS Location: Lat:, Long:, Long:															
				County: Elevation: GL KB															
				Lease Name:															
															Spud Date: Date Shut-In:				
0:	Conductor	Surface	Pro	oduction	Intermediate	Liner	Tut	bing											
Size																			
Setting Depth  Amount of Cement																			
Top of Cement																			
Bottom of Cement																			
Casing Squeeze(s):	Gas Lease? Yes [  Yes [  Yes [  (depth)  T. I ALT. II Depth  Size:	No Tools in Hole at(depth	Ca pth)	asing Leaks: sacks	Yes No Dept s of cement Port Fe	th of casing leak(s): Collar:(depth) et													
	Flug Da	ск Бериі.		Flug Back Metri	ou														
Geological Date:	Farmation	To Formation Book			0	a lafa anatia a													
Formation Name		Top Formation Base	. 5 (		·	on Information													
1		to Fee				eet or Open Hole Int													
2	At:	to Fee	et Perio	oration Interval -	to F	eet or Open Hole Int	:ervai to -	Feet											
LINDED DENALTY OF DE	E IIIDV I UEBEBV ATT			ectronically		OBBECT TO THE BE	ET OF MV IMON	W EDGE											
Do NOT Write in This Space - KCC USE ONL	Date Tested:	Fested: Results:			Date Plugged:	Date Repaired:	Date Put Back in S	Service:											
Review Completed by:			Comr	ments:															
TA Approved: Yes	Denied Date:																		
		Mail to the Ap	propriate	KCC Conserv	ration Office:														


there have been one take but one formation that been been been been been been been bee	KCC District Office #1 - 210 E. Frontview, Suite A, Dodge City, KS 67801	Phone 620.682.7933
1000   1000	KCC District Office #2 - 3450 N. Rock Road, Building 600, Suite 601, Wichita, KS 67226	Phone 316.337.7400
The state of the s	KCC District Office #3 - 1500 SW Seventh Steet, Chanute, KS 66720	Phone 620.432.2300
Size that the last th	KCC District Office #4 - 2301 E. 13th Street, Hays, KS 67601-2651	Phone 785.261.6250



### Hindman #4 06/19/2017 10:35:49AM



#### **Producing Shot Manual Input**




## **Manually Entered Production**

Liquid Level \*.\* ft Percent Liquid 100.00%

#### Static Bottomhole Pressure \*.\* psi (g) @ \*.\* ft

\*.\* ft \*.\* ft

1016 ft Static Liquid Level Oil Column Height Water Column Height



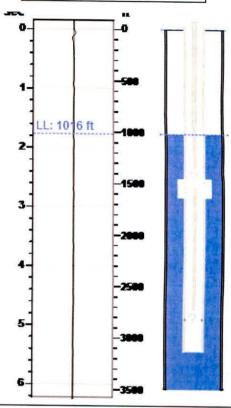
### **Well Test**

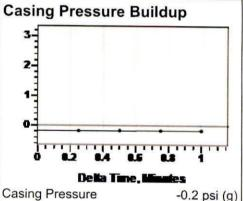
Oil \*.\* BBL/D \*.\* BBL/D Water

### Comments and Recommendations

Static test taken for TA well.

#### Static Shot 06/19/2017 10:35:49AM





Buildup **Buildup Time** Gas Gravity

-0.2 psi (g) 0.0 psi (g) 1 min 0 sec

## **Casing Pressure**

Pressure -0.2 psi (g)

# **Annular Gas Flow**

Gas Flow

\*.\* Mscf/D

Conservation Division District Office No. 4 2301 E. 13th Street Hays, KS 67601-2651



Phone: 785-261-6250 Fax: 785-625-0564 http://kcc.ks.gov/

Sam Brownback, Governor

Pat Apple, Chairman Shari Feist Albrecht, Commissioner Jay Scott Emler, Commissioner

June 30, 2017

Mindy Wooten Trek AEC, LLC 200 W DOUGLAS, SUITE 101 WICHITA, KS 67202

Re: Temporary Abandonment API 15-163-20938-00-00 HINDMAN FEE 4 NE/4 Sec.36-06S-20W Rooks County, Kansas

#### Dear Mindy Wooten:

"Your temporary abandonment (TA) application for the well listed above has been approved. In accordance with K.A.R. 82-3-111 the TA status of this well will expire 06/30/2018.

- \* If you return this well to service or plug it, please notify the District Office.
- \* If you sell this well you are required to file a Transfer of Operator form, T-1.
- \* If the well will remain temporarily abandoned, you must submit a new TA application, CP-111, before 06/30/2018.

You may contact me at the number above if you have questions.

Very truly yours,

**RICHARD WILLIAMS** "