

Spud date: _

KANSAS CORPORATION COMMISSION OIL & GAS CONSERVATION DIVISION

1364289

please check the box below and return to the address below.

Well will not be drilled or Permit Expired Date: _

Signature of Operator or Agent:

Form C-1 March 2010 Form must be Typed Form must be Signed All blanks must be Filled

NOTICE OF INTENT TO DRILL

Expected Spud Date:	month	d-··		Spot Description:
	month	day	year	,SecTwpS. REW
OPERATOR: License#				feet from N / S Line of Section
Name:				feet from E / W Line of Section
Address 1:				1 0F0F10N
Address 2:				
City:				(Note: Locate well of the Goodon's fat of reverse state)
Contact Person:				County.
Phone:				Lease Name: Well #:
CONTRACTOR II				Field Name:
CONTRACTOR: License#				is the difference of epaced field.
Name:				Target Formation(s):
Well Drilled For:	Well Class	s: Typ	e Equipment:	Nearest Lease or unit boundary line (in footage):
Oil Enh I	Rec Infield	d	Mud Rotary	Ground Surface Elevation:feet MSL
Gas Stora		_	Air Rotary	Water well within one-quarter mile: Yes No
Dispo			Cable	Public water supply well within one mile:
Seismic : #6			J	Depth to bottom of fresh water:
Other:				Depth to bottom of usable water:
				Surface Pipe by Alternate: I III
If OWWO: old well	information as fol	lows:		Length of Surface Pipe Planned to be set:
Operator:				
Well Name:				Projected Total Depth:
Original Completion Da				
Original Completion Do	ate	Original lota	т Берит	Water Source for Drilling Operations:
Directional, Deviated or Ho	rizontal wellbore?)	Yes No	Well Farm Pond Other:
If Yes, true vertical depth: _				
Bottom Hole Location:				DWK Femili #
KCC DKT #:				(Note: Apply for Fernill With DWT
				If Yes, proposed zone:
				ii ies, proposed zone.
			AF	FIDAVIT
The undersigned hereby	affirms that the c	drilling, comp	letion and eventual p	lugging of this well will comply with K.S.A. 55 et. seq.
It is agreed that the follow	ving minimum red	quirements w	vill be met:	
Notify the appropri	ate district office	nrior to some	dding of well:	
2. A copy of the appropri				sh drilling rig:
17			'	t by circulating cement to the top; in all cases surface pipe shall be set
				he underlying formation.
4. If the well is dry ho	le, an agreemen	t between the	e operator and the di	strict office on plug length and placement is necessary prior to plugging;
The appropriate di	strict office will be	e notified bef	ore well is either plug	gged or production casing is cemented in;
				ed from below any usable water to surface within 120 DAYS of spud date.
				#133,891-C, which applies to the KCC District 3 area, alternate II cementing
must be completed	d within 30 days o	of the spud d	ate or the well shall b	be plugged. In all cases, NOTIFY district office prior to any cementing.
ubmitted Electro	nically			
				Remember to:
For KCC Use ONLY				- File Certification of Compliance with the Kansas Surface Owner Notification
API # 15 -				Act (KSONA-1) with Intent to Drill;
				- File Drill Pit Application (form CDP-1) with Intent to Drill;
Conductor pine required		f	eet	- File Completion Form ACO-1 within 120 days of spud date;
Minimum surface pipe red	quired	fee	t per ALT. I III	- File acreage attribution plat according to field proration orders;
Minimum surface pipe red	quired			
Minimum surface pipe red	· 			- File acreage attribution plat according to field proration orders;
Minimum surface pipe red	s:			File acreage attribution plat according to field proration orders;Notify appropriate district office 48 hours prior to workover or re-entry;

For KCC Use ONLY	
API # 15	

IN ALL CASES PLOT THE INTENDED WELL ON THE PLAT BELOW

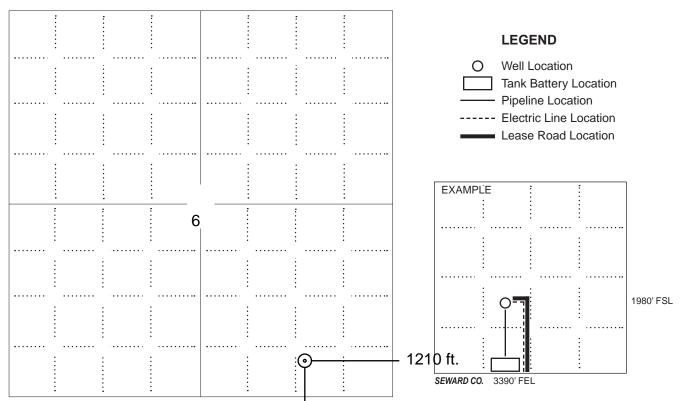
In all cases, please fully complete this side of the form. Include items 1 through 5 at the bottom of this page.

Operator:	Location of Well: County:
Lease:	feet from N / S Line of Section
Well Number:	feet from E / W Line of Section
Field:	Sec Twp S. R 🗌 E 🔲 W
Number of Acres attributable to well:	Is Section: Regular or Irregular
	If Section is Irregular, locate well from nearest corner boundary. Section corner used: NE NW SE SW

PLAT

Show location of the well. Show footage to the nearest lease or unit boundary line. Show the predicted locations of lease roads, tank batteries, pipelines and electrical lines, as required by the Kansas Surface Owner Notice Act (House Bill 2032).

You may attach a separate plat if desired.




NOTE: In all cases locate the spot of the proposed drilling locaton.

495 ft.

In plotting the proposed location of the well, you must show:

- 1. The manner in which you are using the depicted plat by identifying section lines, i.e. 1 section, 1 section with 8 surrounding sections, 4 sections, etc.
- 2. The distance of the proposed drilling location from the south / north and east / west outside section lines.
- 3. The distance to the nearest lease or unit boundary line (in footage).
- 4. If proposed location is located within a prorated or spaced field a certificate of acreage attribution plat must be attached: (C0-7 for oil wells; CG-8 for gas wells).
- 5. The predicted locations of lease roads, tank batteries, pipelines, and electrical lines.




KANSAS CORPORATION COMMISSION OIL & GAS CONSERVATION DIVISION

Form CDP-1 May 2010 Form must be Typed

APPLICATION FOR SURFACE PIT

Submit in Duplicate

Operator Name:		License Number:			
Operator Address:					
Contact Person:		Phone Number:			
Lease Name & Well No.:			Pit Location (QQQQ):		
Type of Pit: Emergency Pit Burn Pit Settling Pit Drilling Pit Workover Pit Haul-Off Pit (If WP Supply API No. or Year Drilled)	Pit is: Proposed If Existing, date con Pit capacity:	Existing extructed: extructed: extructed: extracted	SecTwpR East WestFeet from North / South Line of SectionFeet from East / West Line of SectionCounty		
Is the pit located in a Sensitive Ground Water A	rea? Yes	No	Chloride concentration: mg/l (For Emergency Pits and Settling Pits only)		
Is the bottom below ground level? Yes No Artificial Liner? Yes No		lo	How is the pit lined if a plastic liner is not used?		
Pit dimensions (all but working pits):	Length (fee	et)	Width (feet)		
Depth fro	om ground level to dee	epest point:	(feet) No Pit		
material, thickness and installation procedure.			acluding any special monitoring.		
Distance to nearest water well within one-mile of pit:		Depth to shallo Source of infor	west fresh water feet. mation:		
feet Depth of water well	feet	measured	well owner electric log KDWR		
Emergency, Settling and Burn Pits ONLY:		Drilling, Work	over and Haul-Off Pits ONLY:		
Producing Formation:		Type of materia	ıl utilized in drilling/workover:		
Number of producing wells on lease:		Number of world	king pits to be utilized:		
Barrels of fluid produced daily:		Abandonment	procedure:		
Does the slope from the tank battery allow all s flow into the pit? Yes No	pilled fluids to	Drill pits must b	e closed within 365 days of spud date.		
Submitted Electronically					
KCC OFFICE USE ONLY Liner Steel Pit RFAC RFAS					
Date Received: Permit Num	ber:	Permi	t Date: Lease Inspection: Yes No		



KANSAS CORPORATION COMMISSION OIL & GAS CONSERVATION DIVISION

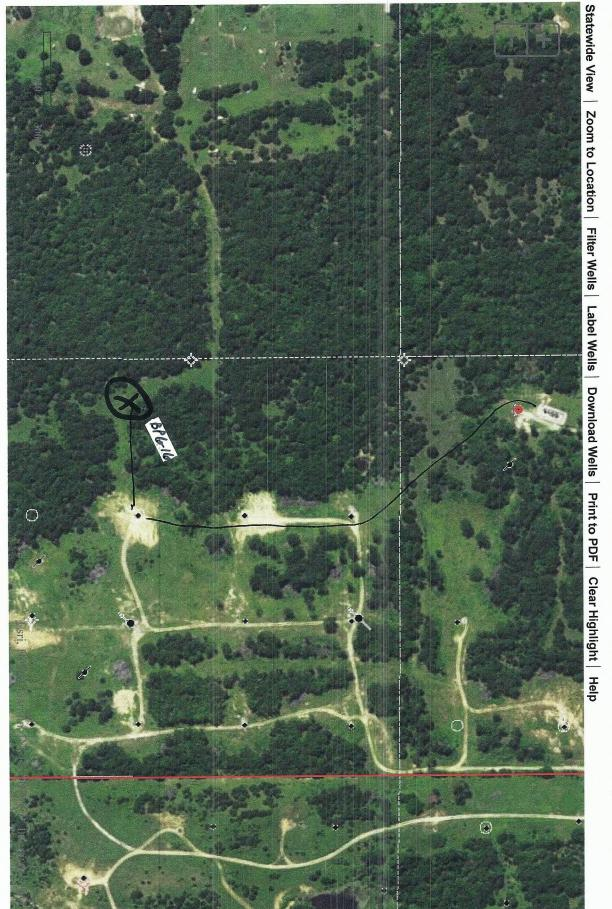
Form KSONA-1
January 2014
Form Must Be Typed
Form must be Signed
All blanks must be Filled

CERTIFICATION OF COMPLIANCE WITH THE KANSAS SURFACE OWNER NOTIFICATION ACT

This form must be submitted with all Forms C-1 (Notice of Intent to Drill); CB-1 (Cathodic Protection Borehole Intent); T-1 (Request for Change of Operator Transfer of Injection or Surface Pit Permit); and CP-1 (Well Plugging Application).

Any such form submitted without an accompanying Form KSONA-1 will be returned.

Select the corresponding form being filed: C-1 (Intent) C	CB-1 (Cathodic Protection Borehole Intent) T-1 (Transfer) CP-1 (Plugging Application)
OPERATOR: License #	Well Location:
Name:	
Address 1:	•
Address 2:	
City:	the lease helpw:
Contact Person:	_
Phone: () Fax: () Email Address:	
Surface Owner Information:	
Name:	
Address 1:	sheet listing all of the information to the left for each surface owner. Surface owner information can be found in the records of the register of deeds for the
Address 2:	county, and in the real estate property tax records of the county treasurer.
City: State: Zip:+	
the KCC with a plat showing the predicted locations of lease roads	Cathodic Protection Borehole Intent), you must supply the surface owners and s, tank batteries, pipelines, and electrical lines. The locations shown on the plat red on the Form C-1 plat, Form CB-1 plat, or a separate plat may be submitted.
owner(s) of the land upon which the subject well is or will	tice Act (House Bill 2032), I have provided the following to the surface I be located: 1) a copy of the Form C-1, Form CB-1, Form T-1, or Form form being filed is a Form C-1 or Form CB-1, the plat(s) required by this fax, and email address.
KCC will be required to send this information to the surface	s). I acknowledge that, because I have not provided this information, the ce owner(s). To mitigate the additional cost of the KCC performing this dress of the surface owner by filling out the top section of this form and the KCC, which is enclosed with this form.
If choosing the second option, submit payment of the \$30.00 han form and the associated Form C-1, Form CB-1, Form T-1, or Form	ndling fee with this form. If the fee is not received with this form, the KSONA-1 or CP-1 will be returned.
Submitted Electronically	



Conservation Division 266 N. Main St., Ste. 220 Wichita, KS 67202-1513



Phone: 316-337-6200 Fax: 316-337-6211 http://kcc.ks.gov/

Sam Brownback, Governor

Pat Apple, Chairman Shari Feist Albrecht, Commissioner Jay Scott Emler, Commissioner

August 23, 2017

P J Buck Jones & Buck Development, LLC PO BOX 68 SEDAN, KS 67361-0068

Re: Drilling Pit Application BP 6-16 SE/4 Sec.06-34S-12E Chautaugua County, Kansas

Dear P J Buck:

District staff has inspected the above referenced location and has determined that the reserve pit shall be constructed **without slots**, the bottom shall be flat and reasonably level, and the free fluids must be removed. The fluids are to be removed from the reserve pit as soon as practical after drilling operations have ceased.

If production casing is set all completion fluids shall be removed from the working pits daily. NO completion fluids or non-exempt wastes shall be placed in the reserve pit.

The fluids should be taken to an authorized disposal well. Please call the District Office at (620) 432-2300 when the fluids have been removed. Please file form CDP-5 (August 2008), Exploration and Production Waste Transfer, through KOLAR within 30 days of fluid removal.

A copy of this letter should be posted in the doghouse along with the approved Intent to **Drill**. If you have any questions or concerns please feel free to contact the District Office at (620) 432-2300.