

Inc

Lease: Cunningham #1

SEC: 19 TWN: 18S RNG: 24W

County: NESS State: Kansas

Drilling Contractor: L. D. Drilling, Inc -

Rig 1

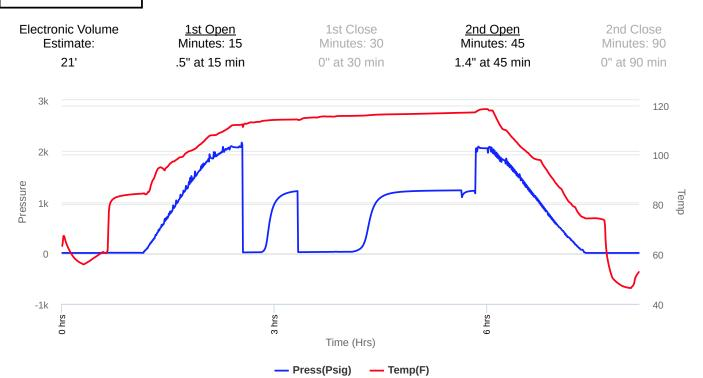
Elevation: 2337 GL Field Name: Wildcat Pool: WILDCAT Job Number: 66

DATE
October
09
2017

DST #1 Formation: Fort Test Interval: 4240 - Total Depth: 4300' Scott 4300'

Time On: 09:27 10/09 Time Off: 17:23 10/09

Time On Bottom: 11:56 10/09 Time Off Bottom: 14:56 10/09





Inc

Lease: Cunningham #1

SEC: 19 TWN: 18S RNG: 24W

County: NESS State: Kansas

Drilling Contractor: L. D. Drilling, Inc -

Rig 1

Elevation: 2337 GL Field Name: Wildcat Pool: WILDCAT Job Number: 66

DATE October 09 2017

DST #1 Formation: Fort Test Interval: 4240 -4300' Scott

Total Depth: 4300'

Time On: 09:27 10/09 Time Off: 17:23 10/09

Time On Bottom: 11:56 10/09 Time Off Bottom: 14:56 10/09

Recovered

Description of Fluid Foot BBLS Gas % Oil % Water % Mud % 30 0.3078 Μ 0 0 0 100

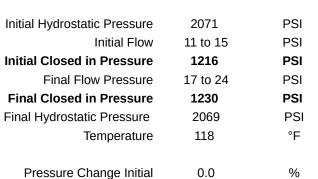
Total Recovered: 30 ft

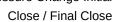
Total Barrels Recovered: 0.3078



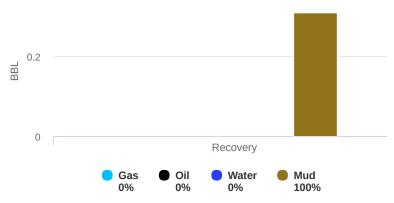








Recovery at a glance





Inc

Lease: Cunningham #1

SEC: 19 TWN: 18S RNG: 24W

Total Depth: 4300'

County: NESS State: Kansas

Drilling Contractor: L. D. Drilling, Inc -

Rig 1

Elevation: 2337 GL Field Name: Wildcat Pool: WILDCAT Job Number: 66

October **09** 2017

DST #1 Formation: Fort Test Interval: 4240 - Scott 4300'

Time On: 09:27 10/09 Time Off: 17:23 10/09

Time On Bottom: 11:56 10/09 Time Off Bottom: 14:56 10/09

REMARKS:

Initial Flow: 3/4 in. blow. Initial Shut-in: No blow back.

Final Flow: 1 in. blow.

Final Shut-in: No blow back.

Tool Sample: 100% mud



Inc

Lease: Cunningham #1

SEC: 19 TWN: 18S RNG: 24W

County: NESS State: Kansas

Drilling Contractor: L. D. Drilling, Inc -

Rig 1

Elevation: 2337 GL Field Name: Wildcat Pool: WILDCAT Job Number: 66

DATE October 09 2017 DST #1 Formation: Fort Test Interval: 4240 - Total Depth: 4300' Scott 4300'

Time On: 09:27 10/09 Time Off: 17:23 10/09

Time On Bottom: 11:56 10/09 Time Off Bottom: 14:56 10/09

Down Hole Makeup

Heads Up: 9.74 FT **Packer 1:** 4235.1 FT

Drill Pipe: 4217.27 FT **Packer 2:** 4240.1 FT

ID-3 1/4 Top Recorder: 4224.52 FT

Weight Pipe: 0 FT Bottom Recorder: 4278 FT

ID-2 7/8 Well Bore Size: 7 7/8

ID-2 1/4 Surface Choke: 1"

Test Tool: 33.57 FT **Bottom Choke:** 5/8"

ID-3 1/2-FH

Collars:

Jars

Safety Joint

Total Anchor: 59.9

Anchor Makeup

0 FT

Packer Sub: 1 FT

Perforations: (top): 3 FT

4 1/2-FH

Change Over: 1 FT

Drill Pipe: (in anchor): 30.90 FT

ID-3 1/4

Change Over: 1 FT

Perforations: (below): 23 FT

4 1/2-FH



Inc

Lease: Cunningham #1

SEC: 19 TWN: 18S RNG: 24W

Total Depth: 4300'

County: NESS State: Kansas

Drilling Contractor: L. D. Drilling, Inc -

Rig 1

Elevation: 2337 GL Field Name: Wildcat Pool: WILDCAT Job Number: 66

DATE October 09 2017

DST #1 Formation: Fort Test Interval: 4240 -Scott

4300'

Time On: 09:27 10/09 Time Off: 17:23 10/09

Time On Bottom: 11:56 10/09 Time Off Bottom: 14:56 10/09

Mud Properties

Mud Type: Chemical Weight: 9.1 Viscosity: 53 Filtrate: 7.4 Chlorides: 2,500 ppm