KOLAR Document ID: 1401820

### KANSAS CORPORATION COMMISSION OIL & GAS CONSERVATION DIVISION

Form ACO-4 Form must be typed March 2009

# APPLICATION FOR COMMINGLING OF Commingling ID # \_ PRODUCTION (K.A.R. 82-3-123) OR FLUIDS (K.A.R. 82-3-123a)

OPERATOR: License #					
		_	Feet from  North /	South Line of Section	
		_	Feet from East /	West Line of Section	
		Contact	Person:	_ County:	
Phone:	()	Lease Name:	Well #:		
1.	Name and upper and lower limit of each production interval to be	commingled:			
	Formation:	(Perfs):			
	Formation:	(Perfs):			
	Formation:	(Perfs):			
	Formation:	(Perfs):			
	Formation:	(Perfs):			
	Formation:  Formation:  Formation:	BOPD:	MCFPD:  MCFPD:  MCFPD:  MCFPD:	BWPD:	
□ 3.	Plat map showing the location of the subject well, all other wells o the subject well, and for each well the names and addresses of the	•	· ·	thin a 1/2 mile radius of	
4.	Signed certificate showing service of the application and affidavit	of publication as required i	n K.A.R. 82-3-135a.		
For Con	mmingling of PRODUCTION ONLY, include the following:				
<u> </u>	Wireline log of subject well. Previously Filed with ACO-1:				
6.	Complete Form ACO-1 (Well Completion form) for the subject well	I.			
For Con	mmingling of FLUIDS ONLY, include the following:				
7.	Well construction diagram of subject well.				
8.	Any available water chemistry data demonstrating the compatibilit	y of the fluids to be commi	ngled.		
AFFIDA'	VIT: I am the affiant and hereby certify that to the best of my				

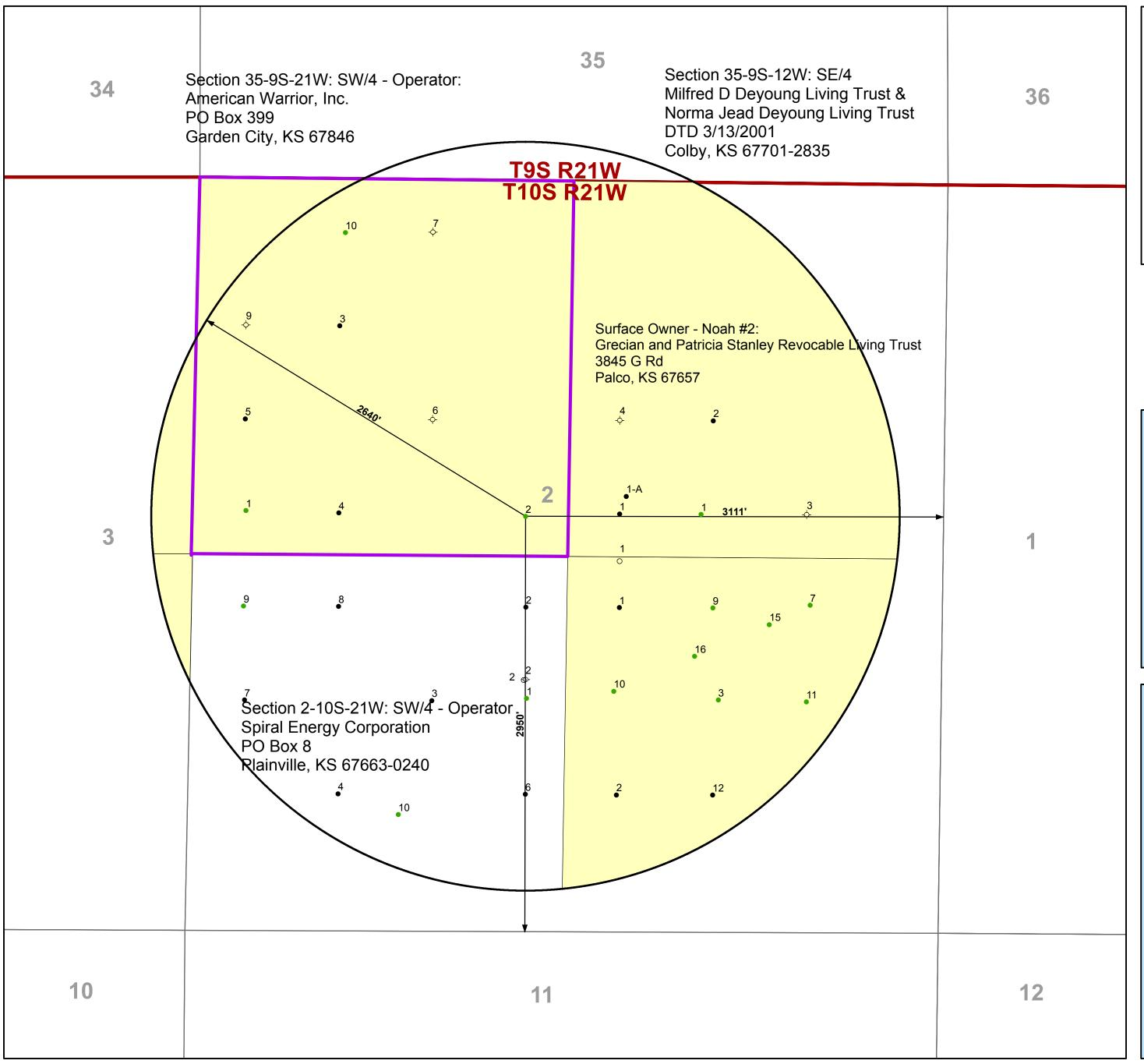
**AFFIDAVIT:** I am the affiant and hereby certify that to the best of my current information, knowledge and personal belief, this request for commingling is true and proper and I have no information or knowledge, which is inconsistent with the information supplied in this application.

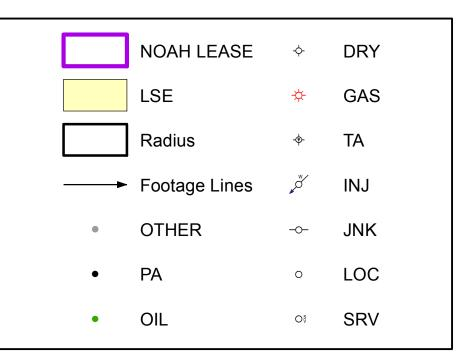
# Submitted Electronically

KCC Office Use Only				
☐ Denied ☐ Approved				
15-Day Periods Ends:				
Approved By:	Date:			

Protests may be filed by any party having a valid interest in the application. Protests must be in writing and comply with K.A.R. 82-3-135b and must be filed wihin 15 days of publication of the notice of application.

# NOAH 2

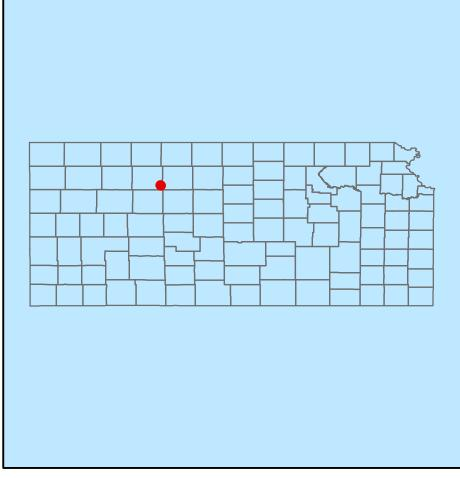






# **Graham County, KS**

Cooper Field - Noah 2
API: 1506501661
T10S R21W S2
SE SE SE NW
2650 FNL 3111 FWL





### LEGAL PROOF OF PUBLICATION

Account #	Ad Number	Identification	PO	Amount	Cols	Lines
516230	0003578013	BEFORE THE STATE CORPORATION COMMIS		\$259.48	1	44

#### Attention:

CITATION OIL & GAS CORP. PO BOX 690688 HOUSTON, TX 772690688

BEFORE THE STATE CORPORATION
COMMISSION OF THE STATE OF
KANSAS
NOTICE OF FILING APPLICATION

RE: Citation Oil & Gas Corp. -- Application for a permit to authorize the downhole commingling of the LKC and Arbuckle zones in the Noah 2 well located in Graham County, Kan-

sas. TO: All Oil and Gas Producers, Unleased Mineral Interest Owners, Landowners, and all persons whom-ever concerned. You, and each of you, are hereby no-tified that Citation Oil & Gas Corp.

Integrand Control of U.S. Gas. Corp. has filed an application to commence the downhole commingling of the LKC and Arbuckle Formations in the Noah 2 well, located in the SE SE SE NW of Section 2, Township 10 South, Range 21 West, Graham County,

NW of Section 2, Township 10 South, Range 21 West, Graham County, Kansas.

Any persons who object to or protest this application shall be required to file their objections or protests with the Conservation Division of the State of Kansas within fifteen (15) days from the date of this publication. These protests shall be filed pursuant to Commission or Full dipursuant to Commission regulations and must state specific reasons why the grant of the application may cause waste, violate carrelative rights or pollute the natural resources of the state of Kansas.

All persons interested or concerned shall take notice of the foregoing and shall govern themselves accordingly. Citation Oil & Gas Corp.
P.O. Box 690688

Houston, Texas 77269
Phone: 281-891-1000

In The STATE OF KANSAS In and for the County of Sedgwick AFFIDAVIT OF PUBLICATION

Insertions

Beginning issue of:

03/21/2018

Ending issue of:

03/21/2018

STATE OF KANSAS)

SS

County of Sedgwick)

Dale Seiwert, of lawful age, being first duly sworn, deposeth and saith: That he is Record Clerk of The Wichita Eagle, a daily newspaper published in the City of Wichita, County of Sedgwick, State of Kansas, and having a general paid circulation on a daily basis in County, said which newspaper has been continuously and uninterruptedly published in said County for more than one year prior to the first publication of the notice hereinafter mentioned, and which said newspaper has been entered as second class mail matter at the United States Post Office in Wichita, Kansas, and which said newspaper is not a trade, religious or fraternal publication and that a notice of a true copy is hereto attached was published in the regular and entire Morning issue of said The Wichita Eagle from 3/21/2018 to 03/21/2018.

I certify (or declare) under the penalty of perjury that the foregoing is true and correct.

edgwick County, Kansas

Seme?

(Signature of Principal Clerk)

DATED: 3/21/2018

JENNIFER RAE BAILEY Notary Public - State of Kansas My Appt Expires (

First Published In The Hill City Times, Thursday, March 22, 2018.

BEFORE THE STATE CORPORATION COMMISSION OF THE STATE OF KANSAS

#### NOTICE OF FILING APPLICATION

RE: Citation Oil & Gas Corp. -

Application for a permit to authorize the downhole commingling of the LKC and Arbuckle zones in the Noah 2 well located in Graham County, Kansas.

TO: All Oil and Gas Producers, Unleased Mineral Interest Owners, Landowners, and all persons whomever concerned.

You, and each of you, are hereby notified that Citation Oil & Gas Corp. has filed an application to commence the downhole commingling of the LKC and Arbuckle Formations in the Noah 2 well, located in the SE SE SE NW of Section 2, Township 10 South, Range 21 West, Graham County, Kansas.

Any persons who object to or protest this application shall be required to file their objections or protests with the Conservation Division of the State Corporation Commission of the State of Kansas within fifteen (15) days from the date of this publication. These protests shall be filed pursuant to Commission regulations and must state specific reasons why the grant of the application may cause waste, violate correlative rights or pollute the natural resources of the state of Kansas.

All persons interested or concerned shall take notice of the foregoing and shall govern themselves accordingly.

Citation Oil & Gas Corp. P.O. Box 690688 Houston, Texas 77269 Phone: 281-891-1000

38-1

# AFFIDAVIT OF PUBLICATION State of Kansas, County of Graham, ss:

JIM LOGBACK, of lawful age, being duly sworn, upon oath states that he is publisher of THE HILL CITY TIMES;

THAT said newspaper has been published weekly at least fifty (50) times a year and has been published at least five (5) years in Graham County, Kansas prior to the first publication of the attached notice;

THAT said newspaper has a general PAID circulation in GRAHAM COUNTY, KANSAS, and is NOT a trade, religious or fraternal publication.

THAT said newspaper is PRINTED IN KANSAS and PUBLISHED in GRAHAM COUNTY, KANSAS, and entered as second class mail matter at the post office of its publication in HILL CITY, KANSAS;

THAT, a notice of which the attached is a true and correct copy,
7
was published in a regular issue of said newspaper for consecutive
weeks commencing with the issue of $March 21$ , $2018$ .
Jim XM
750
Publication Fee SUBSCRIBED and sworn
Affidavits @ 75¢ \$ to before me this 2/57
Extra Copies @ 50¢ \$ day of Maych,
TOTAL LEGAL FEE\$ 2018.
# Sneig Dixkel
My commission expires 64. 216. 2020 Notary Publi



### Offset Operators, Surface Owners and Unleased Mineral owners with in a 1/2 mile radius

American Warrior, Inc.	Legal Description of Leasehold: Sec. 35-9S-21W: SW/4		
Milfred D Deyoung Living Trust & Norma Jead Deyoung Living Trust	Sec. 35-9S-12W: SE/4		
Grecian and Patricia Stanley Revocable Living Trust (Surface Owner)	SE SE SE NW of Sec.2-10S-21W		
Spiral Energy Corporation	Sec. 2-10S-21W: SW/4		
I hereby certify that the statements made herein are true and correct to the bes	2 2 2 2		
Applican	Por Duly Authorized Agent		
Subscribed and sworn before	me this 27 day of April 2018		
SHARON WARD Notary F	charou Warel		
MY COMMISSION EXPIRES November 28, 2019  My Comm	Public mission Expires: 11/28/2019		

#### Instructions:

- Fully complete application, including page 4 (plat map) showing subject well and all known oil, gas and input wells, including wells being drilled, inactive wells, or dry holes, within one-half mile. Show lease names and operators or unleased mineral rights owners of all lands within one-half mile. Show well numbers and elevations of producing formation tops.
- 2. Attach some type of log (drillers log, electric log, etc.).
- 3. Attach some type of verification of cementing for surface casing, longstring, D.V. tool, perforations, etc. (Cement ticket and job log, bond log, etc.)
- 4. Attach Affidavit of Notice.
- 5. Fill in schematic drawing of subsurface facilities including: size, setting depth, amount of cement, measured or calculated tops of cement for each of surface, intermediate (if any) and production casing; size and setting depth of tubing and packer; geological zone of injection showing top and bottom of injection interval.
- 6. The original and one copy of the application and all attachments shall be mailed to the State Corporation Commission, Conservation Division.
- 7. Deliver or mail one (1) copy of the application to the landowner on whose land the injection well is located and to each operator or lessee of record and each unleased mineral rights owner within one-half mile of the applicant well.
- 8. Approval of this application, if granted, is valid only as long as there are no substantial changes in operation set forth in the application. A substantial change requires the approval of a new application. No injection well may be used without prior written authorization.
- 9. All application fees must accompany the application.

## STATE OF KANSAS

CORPORATION COMMISSION CONSERVATION DIVISION 266 N. MAIN ST., STE. 220 WICHITA, KS 67202-1513



PHONE: 316-337-6200 FAX: 316-337-6211 http://kec.ks.gov/

#### GOVERNOR JEFF COLYER, M.D.

SHARI FEIST ALBRECHT, CHAIR | JAY SCOTT EMLER, COMMISSIONER | DWIGHT D. KEEN, COMMISSIONER

May 14, 2018

Sandra Goncalves Citation Oil & Gas Corp 14077 Cutten Rd Houston, TX 77269-0688

RE: Approved Commingling CO041802

Noah #2

API No. 15-065-01661-00-00

Dear Ms. Goncalves:

Your Application for Commingling (ACO-4) for the above described well has been reviewed and approved by the Kansas Corporation Commission (KCC) per K.A.R. 82-3-123. Notice was examined and found to be proper per K.A.R. 82-3-135a. No protest had been filed within the 15-day protest period.

Based upon the depth of the Arbuckle formation perforations, total oil production shall not exceed 100 BOPD and total gas production shall not exceed 50% of the absolute open flow (AOF).

File form ACO-1 upon completion of the well to commingle.

Sincerely,

Rick Hestermann Production Department