KOLAR Document ID: 1412650

KANSAS CORPORATION COMMISSION OIL & GAS CONSERVATION DIVISION

Form CP-111 July 2017 Form must be Typed Form must be signed

## TEMPORARY ABANDONMENT WELL APPLICATION

i omi masi be rypea	
Form must be signed	
II blanks must be complete	

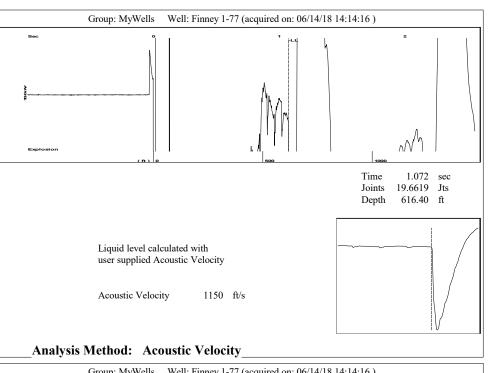
Phone 620.902.6450

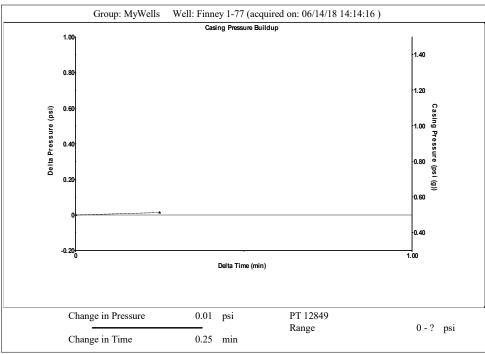
Phone 785.261.6250

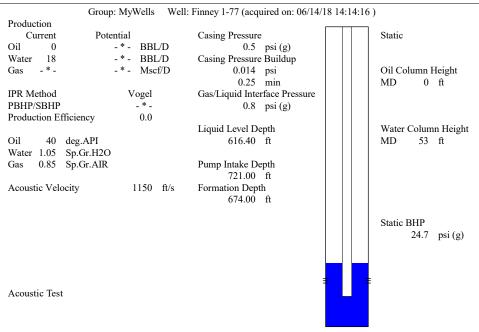
OPERATOR: License#				API No. 15-				
OPERATOR: License#				API No. 15-  Spot Description:				
Address 1:				Sec Twp S. R E W				
			feet from N / S Line of Section					
Address 2:					feet from E / W Line of Section			
				GPS Location: Lat:, Long:				
Contact Person:				Datum: NAD27 NAD83 WGS84				
Phone:()					County: Elevation: GL KB Lease Name: Well #:			
Contact Person Email:					Well Type: (check one) Oil Gas OG WSW Other:			
Field Contact Person:					SWD Permit #: ENHR Permit #:			
Field Contact Person Phone: ( )				Gas Storage Permit #:				
				Spud Date:		Date Shut-In:		
	Conductor	Surface	Pr	oduction	Intermediate	Liner	Tubing	
Size								
Setting Depth								
Amount of Cement								
Top of Cement								
Bottom of Cement								
Casing Fluid Level from Su	ırface:	How	Determined'	7			Date:	
							Date:	
				(ιορ)	(bottom)			
Do you have a valid Oil & C	_							
Depth and Type:	in Hole at	Tools in Hole at	depth)	asing Leaks:	Yes No Depth	of casing leak(s):		
							sack of cement	
Packer Type:		• •				(depui)		
Total Depth:	Plua B	ack Denth:		Plug Back Meth	od.			
	1 ldg 2	201 Dopuii.		r rag Baok Woth				
Geological Date:								
Formation Name Formation Top Formation Base Completion Information								
1 to Feet Perfo				pration Interval to Feet or Open Hole Interval to Feet				
2	At:	to F	eet Perfo	oration Interval -	to Fee	et or Open Hole Interv	al toFeet	
IINDED DENALTY OF DE	B IIIBV I LIEBEBV ATT	EST TUAT THE INCOM	MATION CO	MITAINIED LIED	EIN IS TRUE AND CO	DDECT TO THE DECT	OF MV I/MOMI EDGE	
		Subm	itted Ele	ectronicall	<b>v</b>			
				•	,			
Do NOT Write in This Date Tested: Results:					Date Plugged:	Date Repaired: Da	te Put Back in Service:	
Space - KCC USE ONL)	·	_						
Review Completed by:			Comi	ments:				
TA Approved: Yes	Denied Date	:						
		Mail to the A	appropriate	KCC Conserv	ration Office:			
No. 144 145 145 145 145 145 145 145 145 145	KCC Dis	trict Office #1 - 210 E. F					Phone 620.682.7933	
	4-3					27006		
	KCC DIS	trict Office #2 - 3450 N	i. Ruck Road	, bullaing 600, S	ouite ou i, wichita, KS (	01220	Phone 316.337.7400	

KCC District Office #3 - 137 E. 21st St., Chanute, KS 66720

KCC District Office #4 - 2301 E. 13th Street, Hays, KS 67601-2651







Group: MyWells Well: Finney 1-77 (acquired on: 06/14/18 14:14:16)

Entered Acoustic Velocity for Liquid Level depth determination

TOTAL WELL MANAGEMENT by ECHOMETER Company

06/15/18 10:58:44

## STATE OF KANSAS

Corporation Commission Conservation Division District Office No. 2 3450 N. Rock Road Building 600, Suite 601 Wichita, KS 67226



PHONE: 316-337-7400 FAX: 316-630-4005 http://kec.ks.gov/

## GOVERNOR JEFF COLYER, M.D.

SHARI FEIST ALBRECHT, CHAIR | JAY SCOTT EMLER, COMMISSIONER | DWIGHT D. KEEN, COMMISSIONER

June 15, 2018

Michelle Henning Vess Oil Corporation 1700 WATERFRONT PKWY BLDG 500 WICHITA, KS 67206-6619

Re: Temporary Abandonment API 15-015-22340-00-01 FINNEY I 77 SW/4 Sec.29-25S-05E Butler County, Kansas

## Dear Michelle Henning:

"Your temporary abandonment (TA) application for the well listed above has been approved. In accordance with K.A.R. 82-3-111 the TA status of this well will expire 06/15/2019.

- \* If you return this well to service or plug it, please notify the District Office.
- \* If you sell this well you are required to file a Transfer of Operator form, T-1.
- \* If the well will remain temporarily abandoned, you must submit a new TA application, CP-111, before 06/15/2019.

You may contact me at the number above if you have questions.

Very truly yours,

Duane Krueger"