

### KANSAS CORPORATION COMMISSION OIL & GAS CONSERVATION DIVISION

Form ACO-4 Form must be typed March 2009

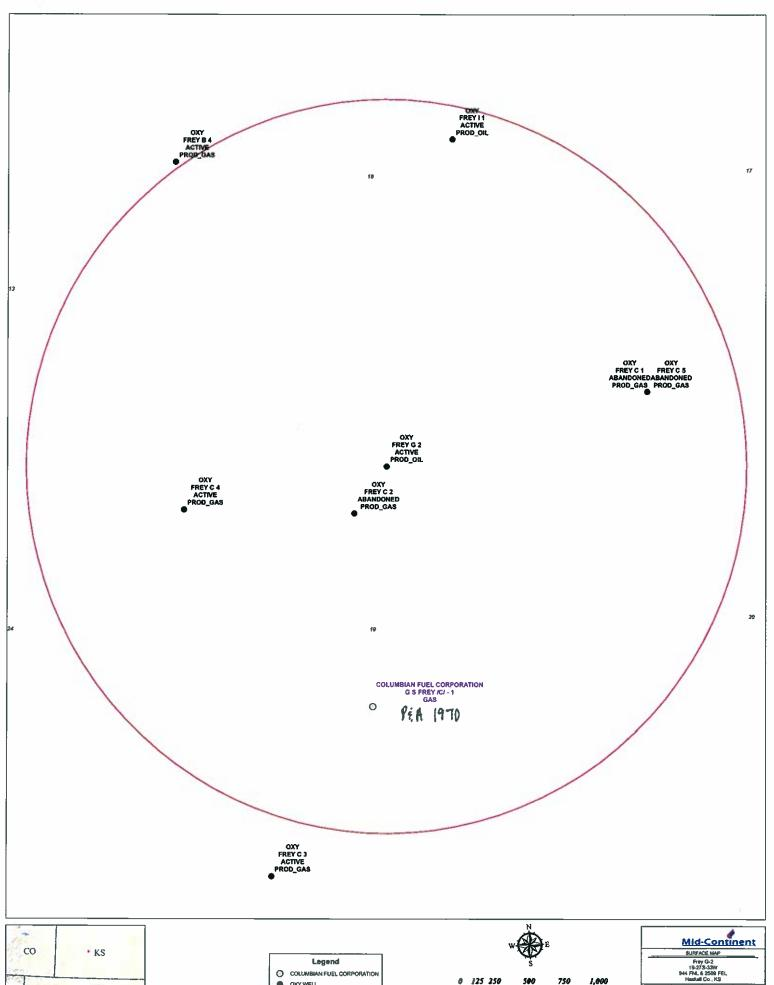
#### APPLICATION FOR COMMINGLING OF Commingling ID #\_ PRODUCTION (K.A.R. 82-3-123) OR FLUIDS (K.A.R. 82-3-123a)

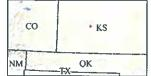
OPERATOR: License #		API No. 15					
Name:_		Spot Description:					
Address	1:		Sec Twp	S. R East West			
Address	2:		Feet from Nort	th / South Line of Section			
City:			Feet from Eas	t / West Line of Section			
Contact	Person:	County:					
Phone:	()	Lease Name:	Well :	#:			
_							
1.	Name and upper and lower limit of each production interval to	be commingled:					
	Formation:	(Perfs): .					
	Formation:	(Perfs):					
	Formation:	(Perfs): _					
	Formation:	(Perfs): .					
	Formation:	(Perfs):					
☐ 2.	Estimated amount of fluid production to be commingled from e	each interval:					
	Formation:		MCFPD:	BWPD:			
	Formation:			BWPD:			
	Formation:			BWPD:			
	Formation:		-	BWPD:			
	Formation:			BWPD:			
3.	Plat map showing the location of the subject well, all other well the subject well, and for each well the names and addresses of	•	•	es within a 1/2 mile radius of			
4.	Signed certificate showing service of the application and affida	avit of publication as required	in K.A.R. 82-3-135a.				
For Con	nmingling of PRODUCTION ONLY, include the following:						
<u> </u>	Wireline log of subject well. Previously Filed with ACO-1:	Yes No					
<u> </u>	Complete Form ACO-1 (Well Completion form) for the subject	well.					
For Con	nmingling of FLUIDS ONLY, include the following:						
7.	Well construction diagram of subject well.						
8.	Any available water chemistry data demonstrating the compati	ibility of the fluids to be comm	ningled.				
current in mingling	VIT: I am the affiant and hereby certify that to the best of my nformation, knowledge and personal belief, this request for comis true and proper and I have no information or knowledge, which existent with the information supplied in this application.	Su	bmitted Electronic	cally			
KCC	C Office Use Only	Protests may be filed by any	party having a valid interest i	in the application. Protests must be			
	nied Approved	in writing and comply with K.A.R. 82-3-135b and must be filed wihin 15 days of publication of the notice of application.					

Date: \_

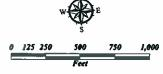
Approved By:

15-Day Periods Ends: \_\_











### **AFFIDAVIT OF NOTICE SERVED**

KE:	Application for : _			OXY USA Inc.				
	Well Name:	Frey G-2	_	Legal Location	SW NW NE S-	19 T-27S R-33	<u>w</u>	
The un	ndersigned hereby cert	tifies that he/she	is a duly au	thorized agent for	the applicant, and	that on the	14th	
day of	March_	, 201	2, a true	and correct copy	of the applicatio	n referenced a	bove was	
delive	red or mailed to the fo	llowing parties:						
NOTE:	A copy of this affidavit m	ust be served as a par	t of the applic	eation.				
Name			Address	(attach additional	sheets if necessar	y.)		
McBride Oxy US	e Three Partnership (Surfac A. Inc.	e Owner)	1504 S. Eisenhower, Hugoton, KS 67951 P.O. Box 2528, Liberal, KS 67905					
Signed	I this <u>14th</u> day of <u>Ma</u>	rch, 2012.						
	ANITA PETER Notary Public - State My Appt. Expires October	of Kansas			Am Brh F	Seth Hickert		
_		<u></u>			Applicant or Du		Agent	
Subscr	ribed and sworn to bef	ore me this	44	day of Mar	ch			
				and	a Detoros	m		
Му Со	ommission Expires:	Oct. 1, 2	013		Notar	y Public		

Protests may be filed by any party having a valid interest in the application. Petitions for protests shall be in writing and shall clearly identify the name and address of the Protestant and the title of the application. The petition shall include a clear and concise statement of the direct and substantial interest of the Protestant in the proceedings, including the manner in which the Protestant may be affected, and the nature, extent, character and grounds of the protest. Protestants shall serve the protests upon the applicant by mail or personal service at the same time or before the Protestant files the protest with the Conservation Division.

#### **AFFIDAVIT**

STATE OF KANSAS

- SS.

County of Sedgwick

Mark Fletchall, of lawful age, being first duly sworn, deposeth and saith: That he is Record Clerk of The Wichita Eagle, a daily newspaper published in the City of Wichita, County of Sedgwick, State of Kansas, and having a general paid circulation on a daily basis in said County, which said newspaper has been continuously and uninterruptedly published in said County for more than one year prior to the first publication of the notice hereinafter mentioned, and which said newspaper has been entered as second class mail matter at the United States Post Office in Wichita, Kansas, and which said newspaper is not a trade, religious or fraternal publication and that a notice of a true copy is hereto attached was published in the regular and entire Morning issue of said The Wichita Eagle for \_1\_ issues, that the first publication of said notice was

made as aforesaid on the 29th of

## December A.D. 2011, with

subsequent publications being made on the following dates:

And affiant further says that he has personal knowledge of the statements above set forth and that they are true.

Subscribed and sworn to before me this

29th day of December, 2011

PENNY L. CASE Notary Public - State My Appt. Expires

Notary Public Sedgwick County, Kansas

Printer's Fee : \$113.20

### LEGAL PUBLICATION

PUBLISHED IN THE WICHITA EAGLE
DECEMBER 29, 2011 (3160889)
BEFORE THE STATE CORPORATION
COMMISSION OF THE STATE OF KANSAS
MOTICE OF FILLING APPLICATION
RE: OXY, USA Inc. Application for order to
commingle Lansing, Kansas City, and
Morrow sources of supply in Frey G-2
well, located in Sec. 19 Twp 27S R 33W,
Haskell County, Kansas.
TO: All Oil and Gas Producers, Unleased
Minerals Interest Owners, Landowners,
and all persons whosoever concerned.
You, and each of you, are hereby notified
that OXY USA Inc. has filed an application
to commingie the production from the
Lansing, Kansas City, and Morrow sources
of supply in the Frey G-2 well, located
in the NE/4 of Sec. 19 Twp 27S R 33W in
Haskell County, Kansas.
Any persons who object to or protest
this application shall be required to
file their objections or protests with
the Conservation Division of the State
Corporation Commission of the State
Corporation Cor shall be filed pursuant to Commission regulations and must state specific reasons why the grant of the application may cause waste, violate correlative rights or pollute the natural resources of the State of Kansas. If no protests are received, this application may be granted through a summary proceeding, if valid protests are received, this matter will be set for hearing. All persons interested or concerned shall take notice of the toregoing and shall govern themselves accordingly.

OXY USA Inc.
P.O. Box 2528
Liberal, KS 67905

Liberal, KS 67905 (620)-629-4200

# Proof of Publication

STATE OF KANSAS COUNTY OF HASKELL

being first duly sworn, deposes and says that he/she is editor of THE HASKELL COUNTY MONITOR-CHIEF, a weekly newspaper printed in the State of Kansas and published in and of general circulation in Haskell County, Kansas, with a general paid circulation on a weekly basis in Haskell County, Kansas and that said newspaper is not a trade, religious or fraternal publication.

Said newspaper is a weekly, published at least weekly 50 times a year; has been so published continuously and uninterruptedly in said county and state for a period of more than five years prior to the first publication of said notice; and has been admitted at the post office of Sublette in said county as second class matter.

That the attached notice is a true copy thereof, and was published in the regular and entire issue of said newspaper for \_\_\_1 \_\_ consecutive week(s). The first

publication thereof b	eing mac	le as aforesaid on the
d day of	Jan	, 20 <u>12</u> ,
with subsequent p	ublication	s being made on the
following dates:		
		, 20
		, 20
		, 20
		, 20
		, 20
(Sign) ROL	$\subseteq \cup$	ungelas 4 day of
Witness my hand thi	<u> </u>	day of
Trialogo my nana an	-(1)	1 , 20 12
	<u> </u>	, 20 100
Delly C	Shou	ron)
, O (N	otary Pul	blic)
My commission expi	res	2-7-14
Publication fee		
Affidavit,		
Notary's Fee	\$	
Additional Copies	\$	
Total Fee	\$	5040

Notary Public - State of Kanses KELLY C. ANDERSON

My Appt. Expires February 7, 2014.

**Total Fee** (Seal)

# Legal Notice

(Published in the Haskell County Monitor-Chief on January 4, 2012.)

BEFORE THE STATE CORPORATION COMMISSION OF THE STATE OF KANSAS

NOTICE OF FILING APPLICATION

RE: OXY USA Inc. Application for order to commingle Lansing, Kansas City, and Morrow sources of supply in Frey G-2 well, located in Sec. 19 Twp 27S R 33W, Haskell County, Kansas.

TO: All Oil and Gas Producers, Unleased Minerals Interest Owners, Landowners, and all persons whosoever concerned.

You, and each of you, are hereby notified that OXY USA Inc. has filed an application to commingle the production from the Lansing, Kansas City, and Morrow sources of supply in the Frey G-2 well, located in the NE/4 of Sec. 19 Twp 27S R 33W in Haskell County, Kansas.

Any persons who object to or protest this application shall be required to file their objections or protests with the Conservation Division of the State Corporation Commission of the State of Kansas within fifteen (15) days from the date of this publication. These protests shall be filed pursuant to Commission regulations and must state specific reasons why the grant of the application may cause waste, violate correlative rights or pollute the natural resources of the

State of Kansas. If no protests are received, this application may be granted through a summary proceeding. If valid protests are received, this matter will be set for hearing.

All persons interested or concerned shall take notice of the foregoing and shall govern themselves accordingly.

OXY USA Inc. P.O. Box 2528 Liberal, KS 67905 (620)-629-4200



# CONFIDENTIAL COMPLETION COMMISSION OIL & GAS CONSERVATION DIVISION ONE OF THE PROPERTY OF TH

1069201

Form ACO-1 June 2009 Form Must Be Typed Form must be Signed All blanks must be Filled

# WELL COMPLETION FORM WELL HISTORY - DESCRIPTION OF WELL & LEASE

OPERATOR: License # 5447	API No. 15
Name: OXY USA Inc.	Spot Description:
Address 1: 5 E GREENWAY PLZ	NW_SW_NK_NE Sec. 19 Twp. 27 S. R. 33 ☐ East ♥ West
Address 2: PO BOX 27570	944 Feet from V North / South Line of Section
City: HOUSTON State: TX Zip: 77227 + 7570	2509 Feet from 🗹 East / 🗌 West Line of Section
Contact Person:LAURA BETH HICKERT	Footages Calculated from Nearest Outside Section Corner:
Phone: ( 620 ) 629-4253	☑ NE □NW □ SE □SW
CONTRACTOR: License # 34602	County:_Haskell
Name: Key Energy Services, LLC	Lease Name: FREY G Well #: 2
Wellsite Geologist: N/A	Field Name:
Purchaser:	Producing Formation: MORROW, KANSAS CITY, LANSING
Designate Type of Completion:	Elevation: Ground: 2962 Kelly Bushing: 2974
☐ New Well ☐ Re-Entry ☑ Workover	Total Depth: 5490 Plug Back Total Depth: 5445
☑ Oil	Amount of Surface Pipe Set and Cemented at: 1750 Feet  Multiple Stage Cementing Collar Used?    ✓ Yes  No
☐ OG ☐ GSW ☐ Temp. Abd.	If yes, show depth set: 3131 Feet
CM (Coal Bed Methane)	
Cathodic Other (Core, Expl., etc.):	If Alternate II completion, cement circulated from:
If Workover/Re-entry: Old Well Info as follows:	feet depth to:w/sx cmt
Operator: OXY USA, INC.	
Well Name: FREY G-2	Drilling Fluid Management Plan
Original Comp. Date; 12/04/2001 Original Total Depth: 5490	(Deta must be collected from the Reserve Pit)
☐ Deepening	Chloride content: ppm Fluid volume: bbls
Conv. to GSW	Dewatering method used:
Plug Back: Plug Back Total Depth	Location of fluid disposal if hauled offsite:
✓ Commingled Permit #:	Operator Name:
Dual Completion Permit #:	Operator Name:
☐ SWD Permit #:	Lease Name: License #:
☐ ENHR Permit #:	Quarter Sec TwpS. R East West
GSW Permit #:	County: Permit #:
08/03/2011 08/23/2011	
Spud Date or Date Reached TD Completion Date or Recompletion Date	

### AFFIDAVIT

I am the affiant and I hereby certify that all requirements of the statutes, rules and regulations promulgated to regulate the oil and gas industry have been fully complied with and the statements herein are complete and correct to the best of my knowledge.

**Submitted Electronically** 

	KCC Office Use ONLY
Letter of C	onfidentiality Received /30/2011
☐ Confidenti	al Release Date:
Wireline Lo	og Received
☐ Geologist	Report Received
UIC Distrib	2 (4)
ALT 🗹 I 🗌 II	I III Approved by: NAOMI JAMES Date: 11/30/2011

Side Two



Operator Name: OX	Y USA Inc.		Lease	Name: 🛄	FRETG		Well #:2		
Sec. 19 Twp.27	s. R. <u>33</u>	☐ East 🗹 West	Coun	<sub>ty:</sub> <u>Hask</u>	ell				
time tool open and cle recovery, and flow rat	now important tops and osed, flowing and shut- les if gas to surface test Attach final geological w	in pressures, whether t, along with final cha	r shut-in pre	ssure read	ched static level	, hydrostatic p	ressures, bottom h	ole temp	erature, fluid
Drill Stem Tests Taker		Yes No		<b></b> ✓Lo	og Formatio	n (Top), Depth	and Datum		Sample
Samples Sent to Geo	ological Survey	☐ Yes 🗸 No		Nam			Тор		Datum
Cores Taken Electric Log Run Electric Log Submitte (If no, Submit Cop)	Yes No Yes No		SEEC	PRIGINAL					
List All E. Logs Run:									
		CASIN Report all strings se	IG RECORD	_	_	ion etc			
Purpose of String	Size Hole	Size Casing	We	eight	Setting	Type of	# Sacks		and Percent
, ,	Drilled	Set (In O.D.)	Lbs	i. / Ft.	Depth	Cement	Used	A	dditives
Books		ADDITION	AL CEMENT	ING / SQL	JEEZE RECORD				
Purpose:  —— Perforate	Depth Top Bottom	Type of Cement	# Saci	ks Used		Type a	nd Percent Additives		
Protect Casing Plug Back TD	-								
Plug Off Zone									
Shots Per Foot	lugs Set/Type Perforated	) 		cture, Shot, Cer mount and Kind o	ment Squeeze Recor of Material Used)	3	Depth		
6 4580-4585 KANSAS CITY B									4580-4585
6	345 LANSING G			ACID 48 BB	L 15% HCL	FLUSH 25 BBL	4% KCL	4340-4366	
						<del></del> -			
TUBING RECORD:	Size:	Set At:	Packer	At:	Liner Run:		<u></u>		
	2.875	5193				Yes	] No		
Date of First, Resumed 08/24/2011	Production, SWD or ENH	R. Producing M	lethod:  Pump	ing 🔲	Gas Lift 🔲	Other (Explain) _			
Estimated Production Per 24 Hours	Oil BI 1.6	bls. Gas 0	Mcf	Wate 1	er E 8.35	bls.	Gas-Oil Ratio		Gravity
DISPOSITI	ON OF GAS:		METHOD C	F COMPLE	ETION:	<u> </u>	PRODUCTION	ON INTER	VAL:
Vented Solo	-	Open Hole	Perf.	☐ Dually	Comp. 🗸 Co	mmingled	MORROW, KA		
(If vented, Su		(Submit A	ACO-5) (Sub	omit AČO-4)	LANSING				

Conservation Division Finney State Office Building 130 S. Market, Rm. 2078 Wichita, KS 67202-3802



Phone: 316-337-6200 Fax: 316-337-6211 http://kcc.ks.gov/

Sam Brownback, Governor

Mark Sievers, Chairman Ward Loyd, Commissioner Thomas E. Wright, Commissioner

March 29, 2012

Laura Beth Hickert OXY USA, Inc. 5 E Greenway Plz Houston, TX 77227-7570

RE: Approved Commingling CO031202

Frey G 2, Sec.19-T27S-R33W, Haskell County

API No. 15-081-21428-00-01

Dear Ms. Hickert:

Your Application for Commingling (ACO-4) for the above described well has been reviewed and approved by the Kansas Corporation Commission (KCC) per K.A.R. 82-3-123. Notice was examined and found to be proper per K.A.R. 82-3-135a. No protest had been filed within the 15-day protest period. This application, which was received by the KCC on March 14, 2012, concerns approval to simultaneously produce from the following sources of supply through the same tubing string in the same wellbore:

	Estimated Current Production			
Source of Supply	BOPD	MCFPD	BWPD	Perf Depth
Morrow	1	0	0	5094-5138
Kansas City	0	0	14	4580-4585
Lansing	1	0	4	4340-4366
Total Estimated Current Production	2	0	18	

Based upon the depth of the Morrow formation perforations, total oil production shall not exceed 200 BOPD and total gas production shall not exceed 50% of the absolute open flow (AOF).

Commingling ID number CO031202 has been assigned to this approved application. Use this number for well completion reports (ACO-1) and other correspondence that may concern this approved commingling.

Sincerely,

Rick Hestermann Production Department