#### KANSAS CORPORATION COMMISSION OIL & GAS CONSERVATION DIVISION

All blanks must be complete

# TEMPORARY ABANDONMENT WELL APPLICATION

OPERATOR: License#				API No. 1	API No. 15					
Name:				Spot Des	Spot Description:					
Address 1:					Sec Twp S. R E  W feet from N / S Line of Section					
City:	State:	Zip:	+		feet from E / W Line of Section					
Contact Person:				GPS LOC	GPS Location: Lat: , Long:    Datum:  NAD27  NAD83  WGS84    County:   Elevation:     Lease Name:   Well #:					
				1 NI						
Field Contact Person:					Well Type: (check one)    Oil    Gas    OG    WSW    Other:      SWD Permit #:    ENHR Permit #:    ENHR Permit #:					
Field Contact Person Phone				SWD						
	.()			Gas S						
				Spud Dat	te:	Date	e Shut-In:			
	Conductor	Surfa	ace	Production	Intermed	liate	Liner	Tubin	g	
Size										
Setting Depth										
Amount of Cement										
Top of Cement										
Bottom of Cement										
Casing Fluid Level from Sur	face		How Deter	mined?			Dat	<u>ه</u> .		
Casing Squeeze(s):	(bottom)	·		(top)	(bottom)		or comont. Du			
Do you have a valid Oil & G	as Lease? Yes	No								
Depth and Type: 🗌 Junk i	in Hole at	Tools in Ho	le at	Casing Leaks:	Yes No	Depth of casing le	ak(s):			
Type Completion:									of cement	
Packer Type:							pth)			
Total Depth:	Plug B	ack Depth:		Plug Back Me	ethod:					
Geological Date:										
Formation Name	Formatio	n Top Formati	on Base		Con	npletion Information	I			
Formation Name		10	Foot	Perforation Interv	al to	Feet or Open	Hole Interval	to	Foot	
1	At:	10	I 661	I enotation interva			Those initer val_	10	1 661	

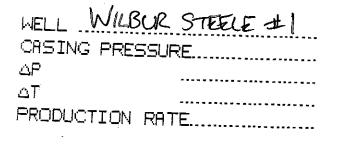
### Submitted Electronically

Do NOT Write in This Space - KCC USE ONLY	Date Tested:	Results:	Date Plugged:	Date Repaired:	Date Put Back in Service:
Review Completed by:		Comments:			
TA Approved: 🗌 Yes 🗌 De	enied Date:				

#### Mail to the Appropriate KCC Conservation Office:

There has no no the se and have been been been	KCC District Office #1 - 210 E. Frontview, Suite A, Dodge City, KS 67801	Phone 620.682.7933
Norm    Norm <td< th=""><td>KCC District Office #2 - 3450 N. Rock Road, Building 600, Suite 601, Wichita, KS 67226</td><td>Phone 316.337.7400</td></td<>	KCC District Office #2 - 3450 N. Rock Road, Building 600, Suite 601, Wichita, KS 67226	Phone 316.337.7400
No.    No. <td>KCC District Office #3 - 137 E. 21st St., Chanute, KS 66720</td> <td>Phone 620.902.6450</td>	KCC District Office #3 - 137 E. 21st St., Chanute, KS 66720	Phone 620.902.6450
And here the first the termination of ter	KCC District Office #4 - 2301 E. 13th Street, Hays, KS 67601-2651	Phone 785.261.6250

## ECHOMETER COMPANY PHONE-940-767-4334



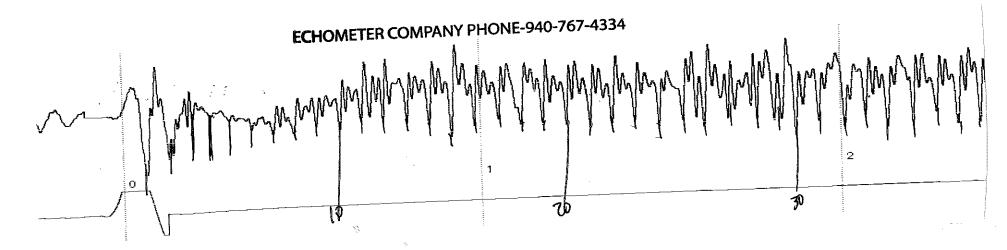
ţ


JOINTS TO LIQUID.	
DISTANCE TO LIQUI	
PBHP	
SBHP	***
PROD RATE EFF, %	
MAX PRODUCTION	

01/17/2019 15:20:16

COLLAR P-P mV 0, 136 A: 8, 42 UPPER

LIQUID P-P mV 0.167 A: 5.27





Conservation Division District Office No. 1 210 E. Frontview, Suite A Dodge City, KS 67801



Phone: 620-682-7933 http://kcc.ks.gov/

Dwight D. Keen, Chair Shari Feist Albrecht, Commissioner Jay Scott Emler, Commissioner Laura Kelly, Governor

February 12, 2019

Peter Fiorini Ritchie Exploration, Inc. 8100 E 22ND ST N # 700 BOX 783188 WICHITA, KS 67278-3188

Re: Temporary Abandonment API 15-083-21382-00-01 WILBUR STEELE 1 NW/4 Sec.12-21S-24W Hodgeman County, Kansas

Dear Peter Fiorini:

"Your temporary abandonment (TA) application for the well listed above has been approved. In accordance with K.A.R. 82-3-111 the TA status of this well will expire 02/12/2020.

\* If you return this well to service or plug it, please notify the District Office.

\* If you sell this well you are required to file a Transfer of Operator form, T-1.

\* If the well will remain temporarily abandoned, you must submit a new TA application, CP-111, before 02/12/2020.

You may contact me at the number above if you have questions.

Very truly yours,

Michael Maier"