KANSAS CORPORATION COMMISSION OIL & GAS CONSERVATION DIVISION

July 2017 Form must be Typed Form must be signed

## TEMPORARY ABANDONMENT WELL APPLICATION

All blanks must be complete

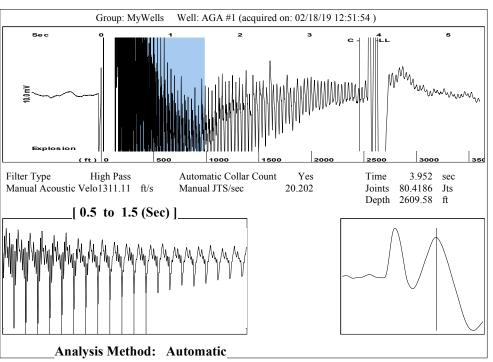
Phone 620.902.6450

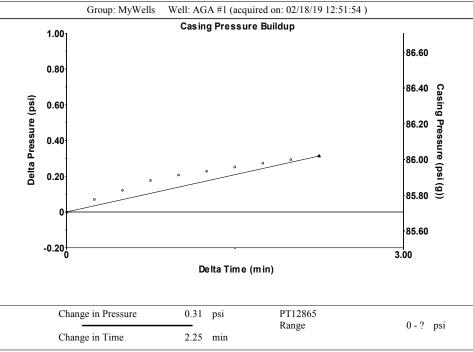
Phone 785.261.6250


ODEDATOR: License#				ADI No. 15				
OPERATOR: License#				API No. 15-  Spot Description:				
Address 1:					•		R DE W	
							I / S Line of Section	
Address 2:				feet from DE / DW Line of Section				
Contact Person:				GPS Location: Lat:, Long:				
Phone:( )				Datum:         NAD27         NAD83         WGS84           County:				
					Ele			
							Other:	
				SWD Permit #:         ■ ENHR Permit #:           Gas Storage Permit #:         ■				
	Conductor	Surface	Pro	oduction	Intermediate	Liner	Tubing	
Size								
Setting Depth								
Amount of Cement								
Top of Cement								
Bottom of Cement								
Casing Fluid Level from Sur	face:	How Do	atermined?	1		r	Oato:	
Casing Fluid Level from Surface:       How Determined?       Date:         Casing Squeeze(s):       to to								
(top)	(bottom)			(top)	(bottom)	danc or comoni. I		
Do you have a valid Oil & G	as Lease? Yes	] No						
Depth and Type:	n Hole at	Tools in Hole at	Ca	sing Leaks:	Yes No Depth of	casing leak(s):		
Type Completion: ALT.								
Packer Type:						, , ,		
Total Depth:	Plug Bac	k Depth:		Plug Back Meth	od:			
Geological Date:								
Formation Name	Formation -	Ton Formation Base			Completion Ir	formation		
	·				ration Interval to Feet or Open Hole Interval to Feet			
2					ration Interval to Feet or Open Hole Interval to Feet			
Σ	/nt	10 1 66	1 6110	nation interval	10	or open note interve	101 661	
IINDED DENALTY OF DED	IIIDV I UEDEDV ATTE	PT TUAT TUE INCODM	ATION CO	NTAINED HEE	EIN ICTUIE AND COD	DECTTO THE DEST	OE MV KNOW! EDGE	
		Submit	ted Ele	ctronicall	V			
					,			
Do NOT Write in This Date Tested: Results:					Date Plugged:	Date Repaired: Date	te Put Back in Service:	
Space - KCC USE ONLY								
Review Completed by:			Comr	nents:				
TA Approved: Yes	Denied Date:							
		Mail to the App	oropriate	KCC Conserv	vation Office:			
Depart State State State State State State State State State	KCC Distri	KCC District Office #1 - 210 E. Frontview, Suit				Phone 620.682.7933		
	KCC Distri	KCC District Office #2 - 3450 N. Rock Road,			Suite 601, Wichita. KS 67	Phone 316.337.7400		

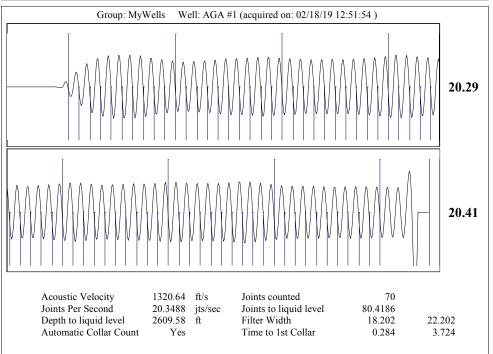
KCC District Office #3 - 137 E. 21st St., Chanute, KS 66720

KCC District Office #4 - 2301 E. 13th Street, Hays, KS 67601-2651









Conservation Division District Office No. 1 210 E. Frontview, Suite A Dodge City, KS 67801



Phone: 620-682-7933 http://kcc.ks.gov/

Laura Kelly, Governor

Dwight D. Keen, Chair Shari Feist Albrecht, Commissioner Jay Scott Emler, Commissioner

March 05, 2019

Melody C. Fletcher Oil Producers Inc. of Kansas 1710 WATERFRONT PKWY WICHITA, KS 67206-6603

Re: Temporary Abandonment API 15-175-20621-00-00 AGA 1-33 SW/4 Sec.33-33S-32W Seward County, Kansas

## Dear Melody C. Fletcher:

"Your temporary abandonment (TA) application for the well listed above has been approved. In accordance with K.A.R. 82-3-111 the TA status of this well will expire 03/05/2020.

- \* If you return this well to service or plug it, please notify the District Office.
- \* If you sell this well you are required to file a Transfer of Operator form, T-1.
- \* If the well will remain temporarily abandoned, you must submit a new TA application, CP-111, before 03/05/2020.

You may contact me at the number above if you have questions.

Very truly yours,

Michael Maier"