KANSAS CORPORATION COMMISSION OIL & GAS CONSERVATION DIVISION

Form must be signed

All blanks must be complete

TEMPORARY ABANDONMENT WELL APPLICATION

OPERATOR: License#				API No. 15-	API No. 15				
Name:				Spot Descri	Spot Description:				
Address 1:				.	Sec Twp S. R E [W				
Address 2:				-		feet from N /			
City:	State:	Zip:	_ +		feet from E / W Line of Section				
Contact Person: Contact Person: PP					GPS Location: Lat:, Long:, Long: Datum: NAD27 NAD83 WGS84				
					County: Elevation: GL KB				
					Lease Name: Well #:				
Field Contact Person:				Well Type: (d	check one) 🗌	Oil Gas OG WSW Ot	ner:		
Field Contact Person Phon						ENHR Permit #	:		
	//								
				Spud Date:		Date Shut-In:			
	Conductor	Surface		Production	Intermedi	ate Liner	Tubing	1	
Size									
Setting Depth									
Amount of Cement									
Top of Cement									
Bottom of Cement									
Casing Fluid Level from Su	rface:		How Determine	d?		Date	:		
Casing Squeeze(s):	to w	/ sa	cks of cement,	to	(bottom) w /	sacks of cement. Date	:		
Do you have a valid Oil & G	Gas Lease? 🗌 Yes	No							
Depth and Type: Junk	in Hole at	Tools in Hole	at	Casing Leaks:	Yes No	Depth of casing leak(s):			
						Port Collar: w /			
Packer Type:			,					. comon	
Раскег Туре:	Size: _		In	ch Set at:		Feet			
Total Depth:	Plug B	ack Depth:		Plug Back Method	od:				
Geological Date:									
Formation Name	rmation Name Formation Top Formation Base			Com	pletion Information				
	. .	to	Feet Pe	rforation Interval	to	Feet or Open Hole Interval	to	Feet	
1	At:								

Submitted Electronically

<i>Do NOT Write in This Space -</i> KCC USE ONLY	Date Tested:	Results:	Date Plugged:	Date Repaired:	Date Put Back in Service:
Review Completed by:		Comments:			
TA Approved: 🗌 Yes 🗌 D	Denied Date:				

Mail to the Appropriate KCC Conservation Office:


	KCC District Office #1 - 210 E. Frontview, Suite A, Dodge City, KS 67801	Phone 620.682.7933
	KCC District Office #2 - 3450 N. Rock Road, Building 600, Suite 601, Wichita, KS 67226	Phone 316.337.7400
	KCC District Office #3 - 137 E. 21st St., Chanute, KS 66720	Phone 620.902.6450
	KCC District Office #4 - 2301 E. 13th Street, Hays, KS 67601-2651	Phone 785.261.6250


m
O
Ï
ō
ž
HOMETER
R
÷
0
0
2
-
ER COMPANY
Z
~
J
I
0
Z
n
PHONE-940-7
2
5
5
ñ
-787-/
2
3
2


PHONE 940 - 767 - 4334 FAX 940 - 723 - 7507 E-MAIL INFOMECHOMETER, COM	5001 DITTO LANE WICHITA FALLS, TEXAS 76302	ECHOMETER MODEL M V2.3.3 SERIAL NO: 6147 ECHOMETER COMPANY	
BATTERY 11.7 VOLTS	PASS DRIVE	POWER ON TURN SELF TEST ON	

PRODUCTION RATE	WELL UV CUSTER VALLEY #2 CASING PRESSURE Ø	
PROD RATE EFF, X	JOINTS TO LIQUID. 34.5 DISTANCE TO LIQUID	ECHOMETER
P-P 0.012	₩ Ħ 9 R	ECHOMETER COMPANY PHONE-940-767-4334
e B B	n∼ H	10-767-4334 14: 50: 46
0, 5 5	9,5 P	4 6

GENERATE 11.6 Vol.TS - marine of the mail of the baseline of the here the manual manual and a second of the property of the propert 5 ECHOMETER COMPAN







Conservation Division District Office No. 4 2301 E. 13th Street Hays, KS 67601-2651 Kansas Corporation Commission

Phone: 785-261-6250 Fax: 785-625-0564 http://kcc.ks.gov/

Dwight D. Keen, Chair Shari Feist Albrecht, Commissioner Susan K. Duffy, Commissioner Laura Kelly, Governor

July 22, 2019

Ken Walker Stroke of Luck Energy & Exploration LLC PO BOX 98 TECUMSEH, KS 66542

Re: Temporary Abandonment API 15-051-26853-00-00 CUSTER VALLEY 02-1116 NE/4 Sec.25-11S-19W Ellis County, Kansas

Dear Ken Walker:

"Your temporary abandonment (TA) application for the well listed above has been approved. In accordance with K.A.R. 82-3-111 the TA status of this well will expire 07/22/2020.

* If you return this well to service or plug it, please notify the District Office.

* If you sell this well you are required to file a Transfer of Operator form, T-1.

* If the well will remain temporarily abandoned, you must submit a new TA application, CP-111, before 07/22/2020.

You may contact me at the number above if you have questions.

Very truly yours,

RICHARD WILLIAMS "