KOLAR Document ID: 1468500

KANSAS CORPORATION COMMISSION OIL & GAS CONSERVATION DIVISION

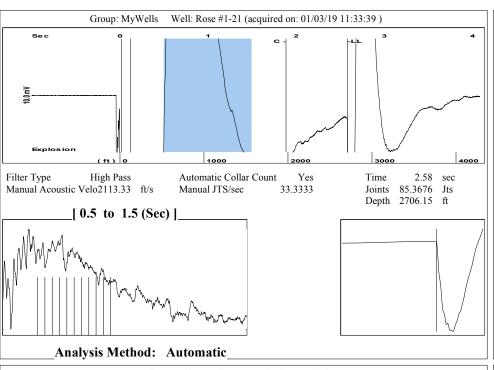
Form CP-111
July 2017
Form must be Typed
Form must be signed
All blanks must be complete

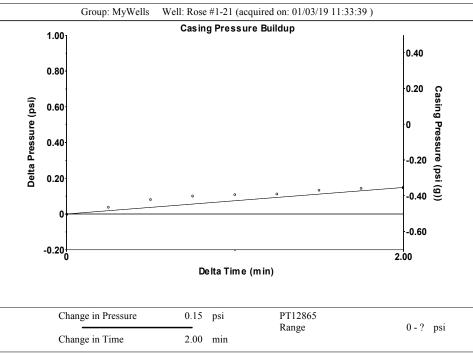
TEMPORARY ABANDONMENT WELL APPLICATION

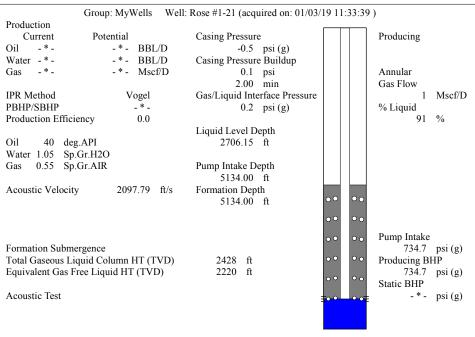
Space - KCC USE ONLY											
Do NOT Write in This Date Tested:		Res	ults:		Date Plugge	d: Date	e Repaired:	Date Put I	Back in Serv	vice:	
		Submitte	d Electro	nically	,						
INDED DENALTY OF BED	IIIDV I LIEDEDV ATTECT	FUAT THE INCODMAT	IONI CONITAINI	ED HEDE	IN ICTOLIE AN	ID COBBE	^T T^ TUE !	DEST OF M	A NUMI E	:DCE	
2	At:	to Feet	Perforation	Interval _	to	Feet or	Open Hole	nterval	to	Feet	
1	At:	to Feet	Perforation	Interval _	to	Feet or	Open Hole	nterval	to	Feet	
Formation Name	Formation Top	Formation Base			Comp	letion Infor	mation				
Geological Date:											
Total Depth:	Plug Back De	epth:	Plug B	ack Metho	d:		-				
	Size: Ind										
Type Completion: ALT.							(depth)	w /	Saok c	1 ocmen	
										of cemen	
Depth and Type:	n Hole at To	ools in Hole at	Casing L	eaks:	Yes No [Depth of ca	sing leak(s):				
Do you have a valid Oil & Ga			. , ,	,	,						
Casing Squeeze(s):	to w /	sacks of cem	ent,	to	bottom) W / _		sacks of cen	ent. Date: _			
Casing Fluid Level from Surf	face:	How Dete	rmined?					Date: _			
Bottom of Cement											
Top of Cement											
Amount of Cement											
Setting Depth											
Size											
	Conductor	Surface	Productio	n	Intermedia	te	Liner		Tubing	,	
			Spi	ud Date:_			Date Shut-	ln:			
Field Contact Person Phone	::()				age Permit #:						
Field Contact Person:				Well Type: (check one) Oil Gas OG WSW Other:							
Contact Person Email:											
Phone:()				County: Elevation: GL KE							
Contact Person:	—— Da	Datum: NAD27 NAD83 WGS84									
City:			l Gr	S Locatio	n: Lat:	g. xx.xxxxx)	, Long:	(e.	gxxx.xxxxx)		
Address 2:											
Address 1:					Sec		•				
Name:											
OPERATOR: License#				API No. 15- Spot Description:							

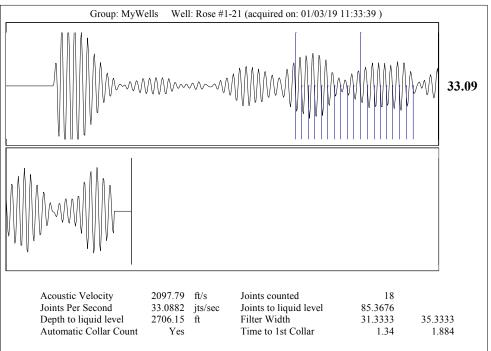
Mail to the Appropriate KCC Conservation Office:

Name have been now toke on and from boungs und was been been	KCC District Office #1 - 210 E. Frontview, Suite A, Dodge City, KS 67801	Phone 620.682.7933
1000 1000 1000 1000 1000 1000 1000 100	KCC District Office #2 - 3450 N. Rock Road, Building 600, Suite 601, Wichita, KS 67226	Phone 316.337.7400
The second of th	KCC District Office #3 - 137 E. 21st St., Chanute, KS 66720	Phone 620.902.6450
Size State S	KCC District Office #4 - 2301 E. 13th Street, Hays, KS 67601-2651	Phone 785.261.6250









Conservation Division District Office No. 1 210 E. Frontview, Suite A Dodge City, KS 67801



Phone: 620-682-7933 http://kcc.ks.gov/

Laura Kelly, Governor

Dwight D. Keen, Chair Shari Feist Albrecht, Commissioner Susan K. Duffy, Commissioner

August 20, 2019

Melody C. Fletcher Oil Producers Inc. of Kansas 1710 WATERFRONT PKWY WICHITA, KS 67206-6603

Re: Temporary Abandonment API 15-097-21598-00-00 ROSE 1-21 SE/4 Sec.21-29S-19W Kiowa County, Kansas

Dear Melody C. Fletcher:

"Your temporary abandonment (TA) application for the well listed above has been approved. In accordance with K.A.R. 82-3-111 the TA status of this well will expire 08/20/2020.

- * If you return this well to service or plug it, please notify the District Office.
- * If you sell this well you are required to file a Transfer of Operator form, T-1.
- * If the well will remain temporarily abandoned, you must submit a new TA application, CP-111, before 08/20/2020.

You may contact me at the number above if you have questions.

Very truly yours,

Michael Maier"