

Operation:

Uploading recovery &

pressures

Company: Mustang Energy Corporation

Lease: Gaskill Range #1

SEC: 23 TWN: 12S RNG: 36W

County: LOGAN State: Kansas

Drilling Contractor: Discovery Drilling

Company, Inc. - Rig 4 Elevation: 3199 EGL Field Name: Wildcat Pool: WILDCAT Job Number: 410

API #: 15-109-21600-00-00

DATE November 05

2019

DST #2 Formation: Myrick Test Interval: 4495 - Total Depth: 4545' Station 4545'

Time On: 05:23 11/05 Time Off: 10:49 11/05
Time On Bottom: 07:49 11/05 Time Off Bottom: 09:04 11/05

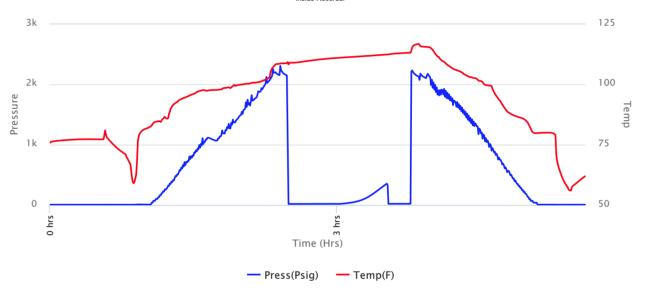
Electronic Volume Estimate:

33'

1st Open Minutes: 30 Current Reading: 1" at 30 min Max Reading: 1"

1st Close Minutes: 30 Current Reading: 0" at 30 min Max Reading: 0" 2nd Open Minutes: 15 Current Reading: 0" at 15 min Max Reading: 0" 2nd Close N/A

Inside Recorder





Company: Mustang Energy Corporation

Lease: Gaskill Range #1

SEC: 23 TWN: 12S RNG: 36W

County: LOGAN State: Kansas

Drilling Contractor: Discovery Drilling

Company, Inc. - Rig 4 Elevation: 3199 EGL Field Name: Wildcat Pool: WILDCAT Job Number: 410

API #: 15-109-21600-00-00

Operation: Uploading recovery & pressures

> **DATE** November 05 2019

Formation: Myrick Station

Test Interval: 4495 -

Total Depth: 4545'

Mud %

100

4545'

Time On: 05:23 11/05 Time Off: 10:49 11/05 Time On Bottom: 07:49 11/05 Time Off Bottom: 09:04 11/05

Recovered

Foot **BBLS Description of Fluid** Gas % Oil % Water % 5 0.0246 М 0 0

Total Recovered: 5 ft

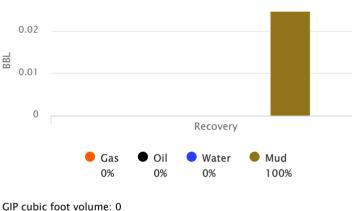
Total Barrels Recovered: 0.0246

Reversed	Out
NO	

Initial Hydrostatic Pressure	2192	PSI
Initial Flow	17 to 20	PSI
Initial Closed in Pressure	354	PSI
Final Flow Pressure	20 to 21	PSI
Final Closed in Pressure	0	PSI
Final Hydrostatic Pressure	2170	PSI
Temperature	113	°F
Pressure Change Initial	0.0	%
Close / Final Close		

DST #2

Recovery at a glance





Operation:

Uploading recovery &

pressures

Company: Mustang Energy Corporation

Lease: Gaskill Range #1

SEC: 23 TWN: 12S RNG: 36W

County: LOGAN State: Kansas

Drilling Contractor: Discovery Drilling

Company, Inc. - Rig 4 Elevation: 3199 EGL Field Name: Wildcat Pool: WILDCAT Job Number: 410

API #: 15-109-21600-00-00

DATE
November
05

2019

DST #2 Formation: Myrick Test Interval: 4495 - Total Depth: 4545' Station 4545'

Time On: 05:23 11/05 Time Off: 10:49 11/05 Time On Bottom: 07:49 11/05 Time Off Bottom: 09:04 11/05

BUCKET MEASUREMENT:

1st Open: Weak surface blow built to 1" over 30 min.

1st Close: No Return 2nd Open: No Blow

2nd Close: Pulled tools during FSI.

REMARKS:

Tool Sample: 0% Gas .1% Oil 0% Water 99.9% Mud



SEC: 23 TWN: 12S RNG: 36W

County: LOGAN State: Kansas

Drilling Contractor: Discovery Drilling

Company, Inc. - Rig 4



Lease: Gaskill Range #1

Elevation: 3199 EGL Field Name: Wildcat Pool: WILDCAT Job Number: 410

API #: 15-109-21600-00-00

DATE
November
05
2019

DST #2 Formation: Myrick Test Interval: 4495 - Total Depth: 4545' Station 4545'

Time On: 05:23 11/05 Time Off: 10:49 11/05
Time On Bottom: 07:49 11/05 Time Off Bottom: 09:04 11/05

Down Hole Makeup

Heads Up: 35.26 FT **Packer 1:** 4490.32 FT

Drill Pipe: 4473.89 FT **Packer 2:** 4495.32 FT

ID-3 1/2

31.53 FT

Top Recorder: 4482.32 FT

Weight Pipe: 0 FT

Bottom Recorder: 4498 FT

ID-2 7/8

Well Bore Size: 7 7/8

ID-2 1/4 Surface Choke: 1"

Test Tool: 26.16 FT Bottom Choke: 5/8"

ID-3 1/2-FH

Collars:

Total Anchor: 49.68

Anchor Makeup
Packer Sub: 1 FT

Perforations: (top): 13 FT

4 1/2-FH

Change Over: .5 FT

Drill Pipe: (in anchor): 31.68 FT

ID-3 1/2

Change Over: .5 FT

Perforations: (below): 3 FT

4 1/2-FH

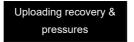


SEC: 23 TWN: 12S RNG: 36W

County: LOGAN State: Kansas

Drilling Contractor: Discovery Drilling

Company, Inc. - Rig 4 Elevation: 3199 EGL Field Name: Wildcat



Pool: WILDCAT Job Number: 410

API #: 15-109-21600-00-00

DATE
November
05
2019

DST #2 Formation: Myrick Test Interval: 4495 - Total Depth: 4545' Station 4545'

Time On: 05:23 11/05 Time Off: 10:49 11/05
Time On Bottom: 07:49 11/05 Time Off Bottom: 09:04 11/05

Mud Properties

Mud Type: Chem Weight: 8.7 Viscosity: 51 Filtrate: 8.8 Chlorides: 7500 ppm



Operation:

Company: Mustang Energy Corporation

Lease: Gaskill Range #1

SEC: 23 TWN: 12S RNG: 36W

County: LOGAN State: Kansas

Drilling Contractor: Discovery Drilling

Company, Inc. - Rig 4 Elevation: 3199 EGL Field Name: Wildcat Pool: WILDCAT Job Number: 410

API#: 15-109-21600-00-00



DATE
November
05
2019

DST #2 Formation: Myrick Test Interval: 4495 - Total Depth: 4545' Station 4545'

Time On: 05:23 11/05 Time Off: 10:49 11/05
Time On Bottom: 07:49 11/05 Time Off Bottom: 09:04 11/05

Gas Volume Report

1st Open			2nd Open					
Time	Orifice	PSI	MCF/D		Time	Orifice	PSI	MCF/D