

Company: Vess Oil Corporation SEC: 8 TWN: 12S RNG: 15W County: RUSSELL Lease: Ed B. Oswald #11

State: Kansas

Drilling Contractor: WW Drilling, LLC -

Rig 108

Elevation: 1845 EGL Field Name: Fairport

Pool: Infield Job Number: 405

API #: 15-167-24096-00-00

Operation:

Uploading recovery & pressures

> **DATE** October

> > 16 2019

DST #5 Formation: LKC H-I-J-K-L

Test Interval: 3042 -3185'

Total Depth: 3253'

Time On: 06:38 10/16 Time Off: 13:33 10/16

Time On Bottom: 08:40 10/16 Time Off Bottom: 11:40 10/16

Electronic Volume Estimate:

21'

1st Open Minutes: 30 **Current Reading:**

.8" at 30 min

Max Reading: .8"

1st Close Minutes: 45 Current Reading:

0" at 45 min Max Reading: 0"

2nd Open Minutes: 45 **Current Reading:**

.15" at 45 min

Max Reading: .15"

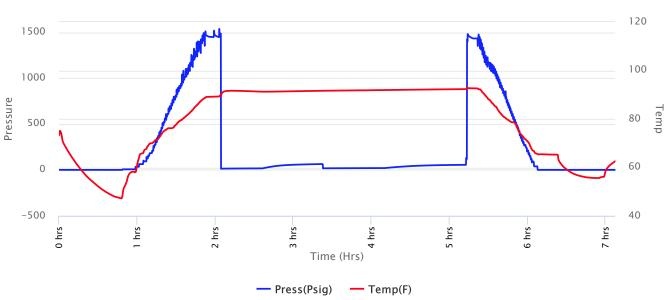
2nd Close Minutes: 60

Current Reading:

0" at 60 min

Max Reading: 0"

Inside Recorder





Company: Vess Oil Corporation SEC: 8 TWN: 12S RNG: 15W County: RUSSELL

Lease: Ed B. Oswald #11

State: Kansas

Drilling Contractor: WW Drilling, LLC -

Mud %

100

Rig 108

Elevation: 1845 EGL Field Name: Fairport

Pool: Infield Job Number: 405

API #: 15-167-24096-00-00

Operation:

Uploading recovery & pressures

DATE

16 2019

October

DST #5 Formation: LKC H-I-J-K-L

Test Interval: 3042 -

Total Depth: 3253'

Water %

3185'

Time On: 06:38 10/16 Time Off: 13:33 10/16

Time On Bottom: 08:40 10/16 Time Off Bottom: 11:40 10/16

Gas %

0

Recovered

BBLS Foot 20 0.0984 **Description of Fluid** Μ

<u>Oil %</u>

0 0

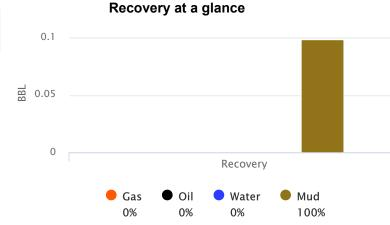
Total Recovered: 20 ft

Total Barrels Recovered: 0.0984

Reversed Out NO

Initial Hydrostatic Pressure	1447	PSI
Initial Flow	13 to 17	PSI
Initial Closed in Pressure	64	PSI
Final Flow Pressure	18 to 20	PSI
Final Closed in Pressure	56	PSI
Final Hydrostatic Pressure	1446	PSI
Temperature	93	°F
Pressure Change Initial	12.3	%

Close / Final Close



GIP cubic foot volume: 0



Company: Vess Oil Corporation SEC: 8 TWN: 12S RNG: 15W County: RUSSELL

Lease: Ed B. Oswald #11

State: Kansas

Drilling Contractor: WW Drilling, LLC -

Rig 108

Elevation: 1845 EGL Field Name: Fairport

Pool: Infield Job Number: 405

API #: 15-167-24096-00-00

Operation:

Uploading recovery & pressures

> **DATE** October

> > 16 2019

DST #5 Formation: LKC H-I-

Test Interval: 3042 -3185'

Total Depth: 3253'

J-K-L

Time On: 06:38 10/16 Time Off: 13:33 10/16

Time On Bottom: 08:40 10/16 Time Off Bottom: 11:40 10/16

BUCKET MEASUREMENT:

1st Open: 1/4" Blow. Built to 3/4 inch in 30 mins.

1st Close: NOBB

2nd Open: Weak Surface Below. Built to 1/8 inch in 45 mins

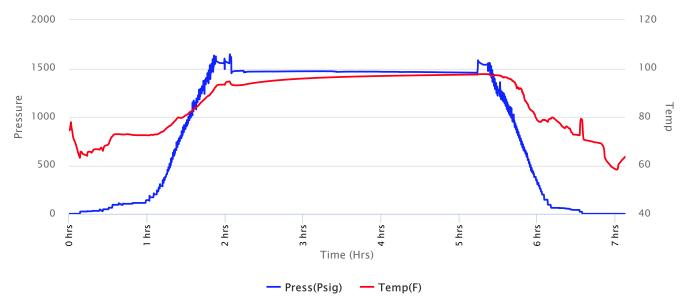
2nd Close: NOBB

REMARKS:

Straddle Packer Held. (1455 Pressure)

Tool Sample: 0% Gas 0% Oil 0% Water 100% Mud

Below Straddle Recorder





Operation:

Uploading recovery &

pressures

Company: Vess Oil Corporation SEC: 8 TWN: 12S RNG: 15W County: RUSSELL

Lease: Ed B. Oswald #11

State: Kansas

Drilling Contractor: WW Drilling, LLC -

Rig 108

Packer 3:

Top Recorder:

Surface Choke:

Elevation: 1845 EGL Field Name: Fairport

Pool: Infield Job Number: 405

API #: 15-167-24096-00-00

DATE

October

16 2019

DST #5 Formation: LKC H-I-

Test Interval: 3042 -

Total Depth: 3253'

3185 FT

1"

3026.38 FT

3185' J-K-L

Time Off: 13:33 10/16 Time On: 06:38 10/16

Time On Bottom: 08:40 10/16 Time Off Bottom: 11:40 10/16

Down Hole Makeup

Heads Up: 28.3 FT Packer 1: 3036.96 FT

Drill Pipe: 2918.54 FT Packer 2: 3041.96 FT

ID-3 1/2

Weight Pipe: FT

ID-2 7/8

Bottom Recorder: 3139 FT Collars: 119.15 FT

Below Straddle Recorder: 3251 FT ID-2 1/4

Well Bore Size: 7 7/8 **Test Tool:** 33.57 FT

ID-3 1/2-FH

Jars

Bottom Choke: 5/8" Safety Joint

Total Anchor: 143.04

Anchor Makeup

Packer Sub: 1 FT

Perforations: (top): 3 FT

4 1/2-FH

Change Over: .5 FT

Drill Pipe: (in anchor): 94.54 FT

ID-3 1/2

Change Over: 1 FT

Perforations: (below): 43 FT

4 1/2-FH

STRADDLE

Straddle Packer(s):

Change Over: .5 FT

Drill Pipe: 62.53 FT

ID-3 1/2"

Change Over: 1 FT

Perforations (in tail pipe): 3 FT

4 1/2-FH



Operation:

Uploading recovery &

pressures

Company: Vess Oil Corporation SEC: 8 TWN: 12S RNG: 15W County: RUSSELL

Lease: Ed B. Oswald #11

State: Kansas

Drilling Contractor: WW Drilling, LLC -

Rig 108

Elevation: 1845 EGL Field Name: Fairport

Pool: Infield Job Number: 405

API #: 15-167-24096-00-00

DATE October

16 2019 Formation: LKC H-I-J-K-L

DST #5

Test Interval: 3042 -3185'

Total Depth: 3253'

Time On: 06:38 10/16 Time Off: 13:33 10/16

Time On Bottom: 08:40 10/16 Time Off Bottom: 11:40 10/16

Mud Properties

Mud Type: Chem Weight: 9.1 Viscosity: 52 Filtrate: 7.2 Chlorides: 8 ppm



Operation:

Uploading recovery &

pressures

Company: Vess Oil Corporation SEC: 8 TWN: 12S RNG: 15W County: RUSSELL

Lease: Ed B. Oswald #11

State: Kansas

Drilling Contractor: WW Drilling, LLC -

Rig 108

Elevation: 1845 EGL Field Name: Fairport

Pool: Infield Job Number: 405

API #: 15-167-24096-00-00

DATE October

16 2019 **DST #5** Formation: LKC H-I- Test Interval: 3042 -

Total Depth: 3253'

J-K-L 3185'

Time On: 06:38 10/16 Time Off: 13:33 10/16

Time On Bottom: 08:40 10/16 Time Off Bottom: 11:40 10/16

Gas Volume Report

1st Open 2nd Open

Time	Orifice	PSI	MCF/D	Time	Orifice	PSI	MCF/D
				I			