

Company: L. D. Drilling, Inc Lease: Meadow #1-29

State: Kansas

County: THOMAS

Drilling Contractor: L. D. Drilling, Inc -

SEC: 29 TWN: 8S RNG: 34W

Rig 1

Elevation: 3255 EGL Field Name: Wildcat Pool: Infield Job Number: 418 API #: 15-193-21060

Operation: Uploading recovery & pressures

> **DATE** November

19

2019

DST #3 Formation: Metric St. / Johnson

Test Interval: 4549 -

Total Depth: 4675'

4675'

Time On: 23:58 11/19

Time Off: 07:38 11/20

Time On Bottom: 03:27 11/20 Time Off Bottom: 05:27 11/20

2nd Open

Minutes: 30

Current Reading:

Electronic Volume Estimate:

23'

1st Open Minutes: 30 **Current Reading:** 1.6" at 30 min

Max Reading: 1.6"

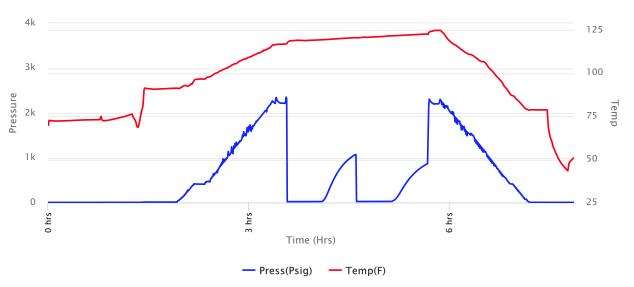
1st Close Minutes: 30 **Current Reading:** 0" at 30 min

.2" at 30 min Max Reading: 0" Max Reading: .2"

2nd Close Minutes: 30 **Current Reading:** 0" at 30 min

Max Reading: 0"

Inside Recorder





Company: L. D. Drilling, Inc Lease: Meadow #1-29

State: Kansas

County: THOMAS

SEC: 29 TWN: 8S RNG: 34W

Drilling Contractor: L. D. Drilling, Inc -

Rig 1

Elevation: 3255 EGL Field Name: Wildcat Pool: Infield Job Number: 418 API #: 15-193-21060

Operation: Uploading recovery & pressures

DATE

November 19 2019

DST #3 Formation: Metric

St. / Johnson

Test Interval: 4549 -

Total Depth: 4675'

4675'

Time On: 23:58 11/19

Time Off: 07:38 11/20

Time On Bottom: 03:27 11/20 Time Off Bottom: 05:27 11/20

Recovered

<u>Foot</u> **BBLS** 10 0.1026 **Description of Fluid** M (trace O)

Gas % 0

Oil % .1

Water % 0

Mud % 99.9

Total Recovered: 10 ft

Total Barrels Recovered: 0.1026

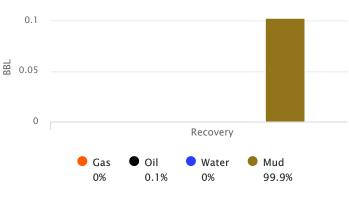
NO

2219	PSI
22 to 24	PSI
1057	PSI
26 to 27	PSI
840	PSI
2206	PSI
123	°F
20.5	%
	22 to 24 1057 26 to 27 840 2206 123

Close / Final Close

Reversed Out

Recovery at a glance



GIP cubic foot volume: 0



Company: L. D. Drilling, Inc Lease: Meadow #1-29

SEC: 29 TWN: 8S RNG: 34W County: THOMAS State: Kansas

Drilling Contractor: L. D. Drilling, Inc -

Rig 1

Elevation: 3255 EGL Field Name: Wildcat Pool: Infield Job Number: 418 API #: 15-193-21060

Operation:
Uploading recovery & pressures

DATE
November
19
2019

DST #3 Formation: Metric Test Interval: 4549 - Total Depth: 4675' St. / Johnson 4675'

Time On: 23:58 11/19 Time Off: 07:38 11/20 Time On Bottom: 03:27 11/20 Time Off Bottom: 05:27 11/20

BUCKET MEASUREMENT:

1st Open: 1/8" Blow built to 1 1/2" over 30 min.

1st Close: No Return

2nd Open: Weak Surface blow started at 7 min. 32sec. Built to 1/8" over 30 min..

2nd Close: No Return

REMARKS:

Tool Sample: 0% Gas .1% Oil 0% Water 99.9% Mud



SEC: 29 TWN: 8S RNG: 34W County: THOMAS State: Kansas

Drilling Contractor: L. D. Drilling, Inc -

Rig 1

Elevation: 3255 EGL



Field Name: Wildcat Pool: Infield Job Number: 418 API#: 15-193-21060

7 7/8

DATE November 19 2019

DST #3 Total Depth: 4675' Formation: Metric Test Interval: 4549 -St. / Johnson 4675'

Time Off: 07:38 11/20 Time On: 23:58 11/19 Time On Bottom: 03:27 11/20 Time Off Bottom: 05:27 11/20

Down Hole Makeup

Heads Up: 22.35 FT Packer 1: 4543.51 FT

Drill Pipe: 4538.29 FT Packer 2: 4548.51 FT

ID-3 1/4 Top Recorder: 4532.93 FT

Well Bore Size:

Weight Pipe: 0 FT

Bottom Recorder: 4551 FT ID-2 7/8

Collars: 0 FT **Surface Choke:** ID-2 1/4

Bottom Choke: 5/8" **Test Tool:** 33.57 FT

ID-3 1/2-FH Jars

Total Anchor: 126.49

Anchor Makeup Packer Sub: 1 FT

Safety Joint

Perforations: (top): 27 FT

4 1/2-FH

Change Over: .5 FT

Drill Pipe: (in anchor): 94.49 FT

ID-3 1/4

Change Over: .5 FT

Perforations: (below): 3 FT

4 1/2-FH



Company: L. D. Drilling, Inc

Lease: Meadow #1-29

SEC: 29 TWN: 8S RNG: 34W County: THOMAS

State: Kansas

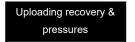
Drilling Contractor: L. D. Drilling, Inc -

Rig 1

Elevation: 3255 EGL Field Name: Wildcat

Pool: Infield

Operation:



Job Number: 418 API #: 15-193-21060

DATE
November
19
2019

DST #3 Formation: Metric Test Interval: 4549 - Total Depth: 4675' St. / Johnson 4675'

Time On: 23:58 11/19 Time Off: 07:38 11/20 Time On Bottom: 03:27 11/20 Time Off Bottom: 05:27 11/20

Mud Properties

Mud Type: Chem Weight: 9.6 Viscosity: 57 Filtrate: 10.4 Chlorides: 5500 ppm



Company: L. D. Drilling, Inc Lease: Meadow #1-29



SEC: 29 TWN: 8S RNG: 34W County: THOMAS

State: Kansas

Drilling Contractor: L. D. Drilling, Inc -

Rig 1

Elevation: 3255 EGL Field Name: Wildcat Pool: Infield Job Number: 418 API #: 15-193-21060 DATE November 19 2019 DST #3 Formation: Metric Test Interval: 4549 - Total Depth: 4675' St. / Johnson 4675'

Time On: 23:58 11/19 Time Off: 07:38 11/20 Time On Bottom: 03:27 11/20 Time Off Bottom: 05:27 11/20

Gas Volume Report

Time	Orifice	PSI	MCF/D	Tim

2nd Open						
Time	Orifice	PSI	MCF/D			