KANSAS CORPORATION COMMISSION OIL & GAS CONSERVATION DIVISION

Form CP-111 July 2017 Form must be Typed Form must be signed

## TEMPORARY ABANDONMENT WELL APPLICATION

All blanks must be complete

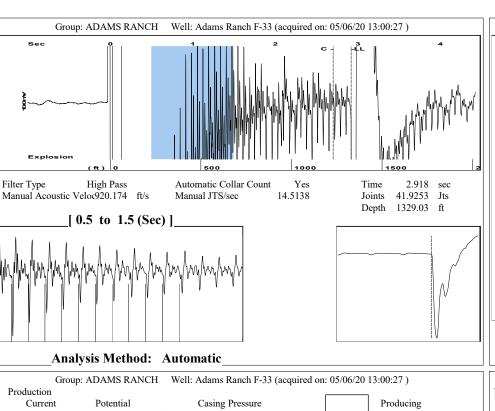
Phone 620.902.6450

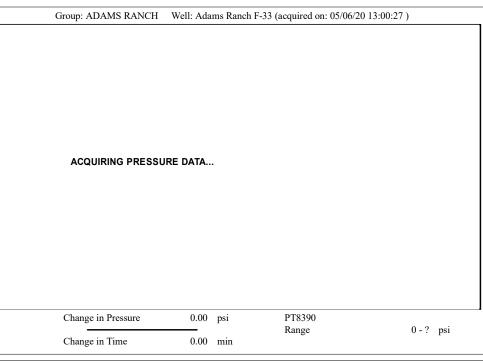
Phone 785.261.6250

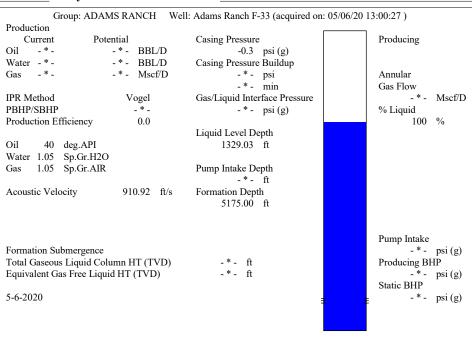
OPERATOR: License#					API No. 15			
Name:				Spot Description:				
Address 1:				Sec Twp S. R EW				
Address 2:				feet from N / S Line of Section feet from E / W Line of Section				
City:								
Contact Person:				GPS Location: Lat:, Long:, Long:, Long:				
Phone:( )							GL KB	
Contact Person Email:  Field Contact Person:  Field Contact Person Phone: ( )					ie:			
				Well Type: (check one)  Oil  Gas  OG  WSW  Other:				
								Spud Date:
	Conductor	Surface	Pro	oduction	Intermediate	Liner	Tubing	
Size								
Setting Depth								
Amount of Cement								
Top of Cement								
Bottom of Cement								
Casing Fluid Level from Su	ırface:	How	Determined?			Г	late:	
Casing Fluid Level from Surface:       How Determined?         Casing Squeeze(s):       to to sacks of cement, to w / sacks of cement								
(top	(bottom)			(top)	(bottom)			
Do you have a valid Oil & 0	Gas Lease? Yes	No						
Depth and Type:	in Hole at	Tools in Hole at	Ca	sing Leaks:	Yes No Depth o	f casing leak(s):		
Type Completion: AL								
Packer Type:						(======================================		
Total Depth:	Plug Ba	ck Depth:		Plug Back Meth	od:			
Geological Date:								
Formation Name	Formation	Top Formation Base			Completion I	nformation		
.  1 to to Feet Perforation Interval to Feet or Open Hole Interval to							l to Feet	
					ation Interval to Feet or Open Hole Interval to Feet			
IINDED DENALTY OF DE	D IIIDV I LIEDEDV ATTI	ECT TUAT TUE INICAD	MATION CO	NTAINED HEE	DEIN IS TOLIE AND COR	DECTIONED BEST	DE MV I/NOMI EDGE	
		Subm	itted Ele	ctronicall	у			
5 NOTW: : T:	5.7.1		- ·		D . D			
Do NOT Write in This Date Tested: Results:  Space - KCC USE ONLY					Date Plugged:	Date Repaired: Date	e Put Back in Service:	
Space - NOO OOL ONL	·							
Review Completed by:			Comr	nents:				
TA Approved: Yes	Denied Date:							
		Mail to the A	ppropriate	KCC Conser	ation Office:			
Object bade from the both out bade	KCC Dist	rict Office #1 - 210 E. F	Frontview, Su	ite A, Dodge C	ity, KS 67801		Phone 620.682.7933	
these these these these trees these these the	5-3	KCC District Office #2 - 3450 N. Rock Road,			Out - 004 Winkin KO 0	Phone 316.337.7400		

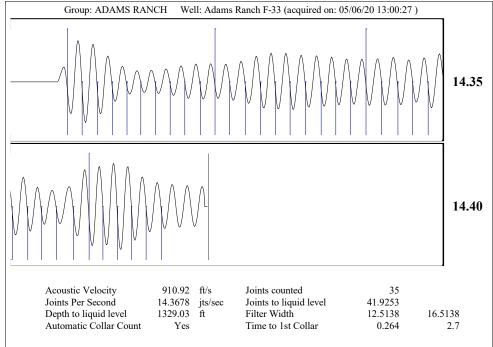
KCC District Office #3 - 137 E. 21st St., Chanute, KS 66720

KCC District Office #4 - 2301 E. 13th Street, Hays, KS 67601-2651









Conservation Division District Office No. 1 210 E. Frontview, Suite A Dodge City, KS 67801



Phone: 620-682-7933 http://kcc.ks.gov/

Laura Kelly, Governor

Susan K. Duffy, Chair Shari Feist Albrecht, Commissioner Dwight D. Keen, Commissioner

May 13, 2020

Penny Plumlee Urban Oil and Gas Group LLC 1000 E 14TH ST SUITE 300 PLANO, TX 75074-6214

Re: Temporary Abandonment API 15-119-20775-00-00 ADAMS RANCH F-33 SE/4 Sec.04-35S-29W Meade County, Kansas

## Dear Penny Plumlee:

"Your temporary abandonment (TA) application for the well listed above has been approved. In accordance with K.A.R. 82-3-111 the TA status of this well will expire 05/13/2021.

- \* If you return this well to service or plug it, please notify the District Office.
- \* If you sell this well you are required to file a Transfer of Operator form, T-1.
- \* If the well will remain temporarily abandoned, you must submit a new TA application, CP-111, before 05/13/2021.

You may contact me at the number above if you have questions.

Very truly yours,

Michael Maier"