KOLAR Document ID: 1530325

KANSAS CORPORATION COMMISSION OIL & GAS CONSERVATION DIVISION

July 2017 Form must be Typed Form must be signed

TEMPORARY ABANDONMENT WELL APPLICATION

All blanks must be complete

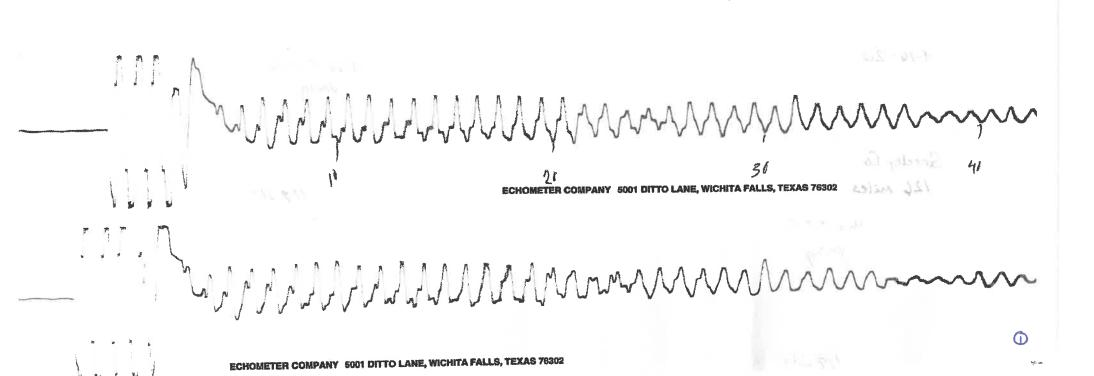
Phone 620.902.6450

Phone 785.261.6250

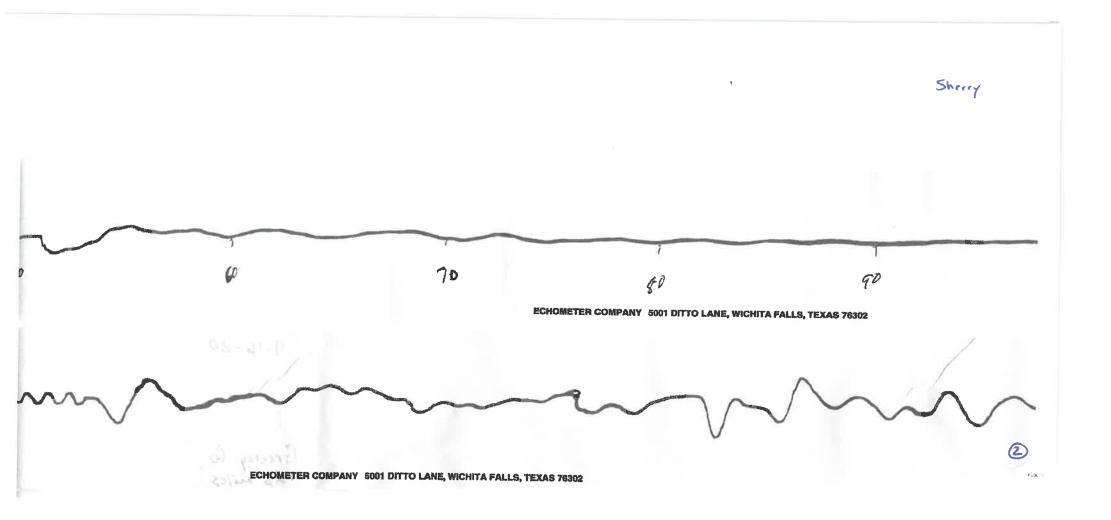
OPERATOR: License#				API No. 15-											
Name:				Spot Description:											
Address 1:					•	Twp S.									
Address 2:						feet from	N / S Line of Se								
						feet from									
City: +				GPS Location: Lat:											
						3									
Phone:() Contact Person Email: Field Contact Person: Field Contact Person Phone:()						Elevation W									
				Well Type: (check one) Oil Gas OG WSW Other: SWD Permit #: ENHR Permit #:											
												Spud Date:		Date Shut-In: _	
									Conductor	Surface	Pr	oduction	Intermediate	Liner	Tubing
Size															
Setting Depth															
Amount of Cement															
Top of Cement															
Bottom of Cement															
Casing Fluid Level from Surfa	ace.	Hov	w Determined	>			Date:								
Casing Squeeze(s):															
Do you have a valid Oil & Gas		_		(top)	(bottom)										
•		-		_											
Depth and Type:	Hole at		Ca	asing Leaks:	Yes No De	epth of casing leak(s):									
Type Completion: ALT. I	ALT. II Depth of	f: DV Tool:	denth) W /	sacks	s of cement Po	rt Collar: w	/ sack of ce								
Packer Type:		,													
Total Depth:	Plug Bac	k Depth:		Plug Back Meth	od:										
Geological Date:															
Formation Name	Formation ⁻	Formation Top Formation Base			Completion Information										
1	At:	to	Feet Perfo	oration Interval	to	Feet or Open Hole Inter	val to								
2	At:	to	Feet Perfo	oration Interval -	to	Feet or Open Hole Inter	val to								
UNDER BENALTY OF BER I		OT TILLT THE INCO			EIN 10 TRUE AND										
TRINES DERINITO AL DEST	THE THE BEBLOOK ATTE					TABLET IN THE BEST									
		Subr	nitted Ele	ectronicall	У										
Do NOT Write in This Date Tested: Results			Results:	Date Plugged: Date Repaired: Date Put Back in Service:											
Space - KCC USE ONLY	Date lested.	Pate resieu. Results:			Date Hugged. Date Repaired. Date Fut Back in Oct Vice.										
Review Completed by:			Comi	ments:											
TA Approved: Yes	Denied Date:														
		Mail to the	Appropriate	KCC Conserv	ration Office:										
Down late from the late and had	KCC Distri	KCC District Office #1 - 210 E. Frontview, Suite A, Dodge City, KS 67801					Phone 620.682.79								
		KCC Dietrict Office #2 - 2450 N. Pock Poad Building 600 Suite 601 Wichita KS 67226													

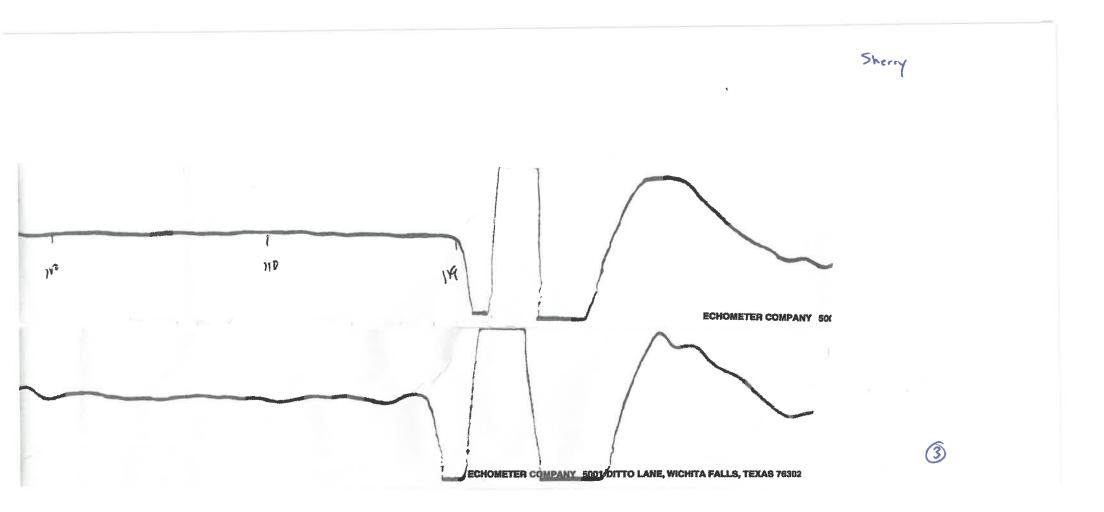
KCC District Office #3 - 137 E. 21st St., Chanute, KS 66720

KCC District Office #4 - 2301 E. 13th Street, Hays, KS 67601-2651



Sherry





Sept 16 2020

Hers C. I Co Back of Tope
Shery Dark

Greeley Co
126 miles

126 Js

Sherry Unil

Greeley Co
126 miles

Conservation Division District Office No. 1 210 E. Frontview, Suite A Dodge City, KS 67801



Phone: 620-682-7933 http://kcc.ks.gov/

Susan K. Duffy, Chair Dwight D. Keen, Commissioner Andrew J. French, Commissioner

September 22, 2020

Bryan Hess Hess Oil Company PO BOX 1009 MCPHERSON, KS 67460-1009

Re: Temporary Abandonment API 15-071-20761-00-00 SHERRY 1 SW/4 Sec.22-16S-42W Greeley County, Kansas

Dear Bryan Hess:

"Your temporary abandonment (TA) application for the well listed above has been approved. In accordance with K.A.R. 82-3-111 the TA status of this well will expire 09/22/2021.

- * If you return this well to service or plug it, please notify the District Office.
- * If you sell this well you are required to file a Transfer of Operator form, T-1.
- * If the well will remain temporarily abandoned, you must submit a new TA application, CP-111, before 09/22/2021.

You may contact me at the number above if you have questions.

Very truly yours,

Michael Maier"