KOLAR Document ID: 1533952

KANSAS CORPORATION COMMISSION OIL & GAS CONSERVATION DIVISION

Form CP-111
July 2017
Form must be Typed
Form must be signed
All blanks must be complete

## TEMPORARY ABANDONMENT WELL APPLICATION


Space - KCC USE ONLY										
Do NOT Write in This	Date Tested:	Res	ults:		Date Plugge	d: Date	e Repaired:	Date Put I	Back in Serv	vice:
		Submitte	d Electro	nically	,					
INDED DENALTY OF BED	IIIDV I LIEDEDV ATTECT	FUAT THE INCODMAT	IONI CONITAINI	ED HEDE	IN ICTOLIE AN	ID COBBE	^T T^ TUE !	DEST OF M	A NUMI E	:DCE
2	At:	to Feet	Perforation	Interval _	to	Feet or	Open Hole	nterval	to	Feet
1	At:	to Feet	Perforation	Interval _	to	Feet or	Open Hole	nterval	to	Feet
Formation Name	Formation Top	Formation Base			Comp	letion Infor	mation			
Geological Date:										
Total Depth:	Plug Back De	epth:	Plug B	ack Metho	d:		-			
Type Completion: ALT.  Packer Type:							(depth)	w /	Saok c	1 ocmen
										of cemen
Depth and Type:	n Hole at To	ools in Hole at	Casing L	eaks:	Yes No [	Depth of ca	sing leak(s):			
Do you have a valid Oil & Ga			. , ,	,	,					
Casing Squeeze(s):	to w /	sacks of cem	ent,	to	bottom) W / _		sacks of cen	ent. Date: _		
Casing Fluid Level from Surf	face:	How Dete	rmined?					Date: _		
Bottom of Cement										
Top of Cement										
Amount of Cement										
Setting Depth										
Size										
	Conductor	Surface	Productio	n	Intermedia	te	Liner		Tubing	,
			Spi	ud Date:_			Date Shut-	ln:		
Field Contact Person Phone	::()				age Permit #:					
Field Contact Person:					rmit #:					
Contact Person Email:					heck one) 🗌 C					
Phone:( )					:					
Contact Person:			—— Da	tum: 💹 l	NAD27 🔛 NAI	083 W	GS84			
City:			l Gr	S Locatio	n: Lat:	g. xx.xxxxx)	, Long:	(e.	gxxx.xxxxx)	
Address 2:										
Address 1:					Sec		•			
Name:					otion:					
OPERATOR: License#				API No. 15-						

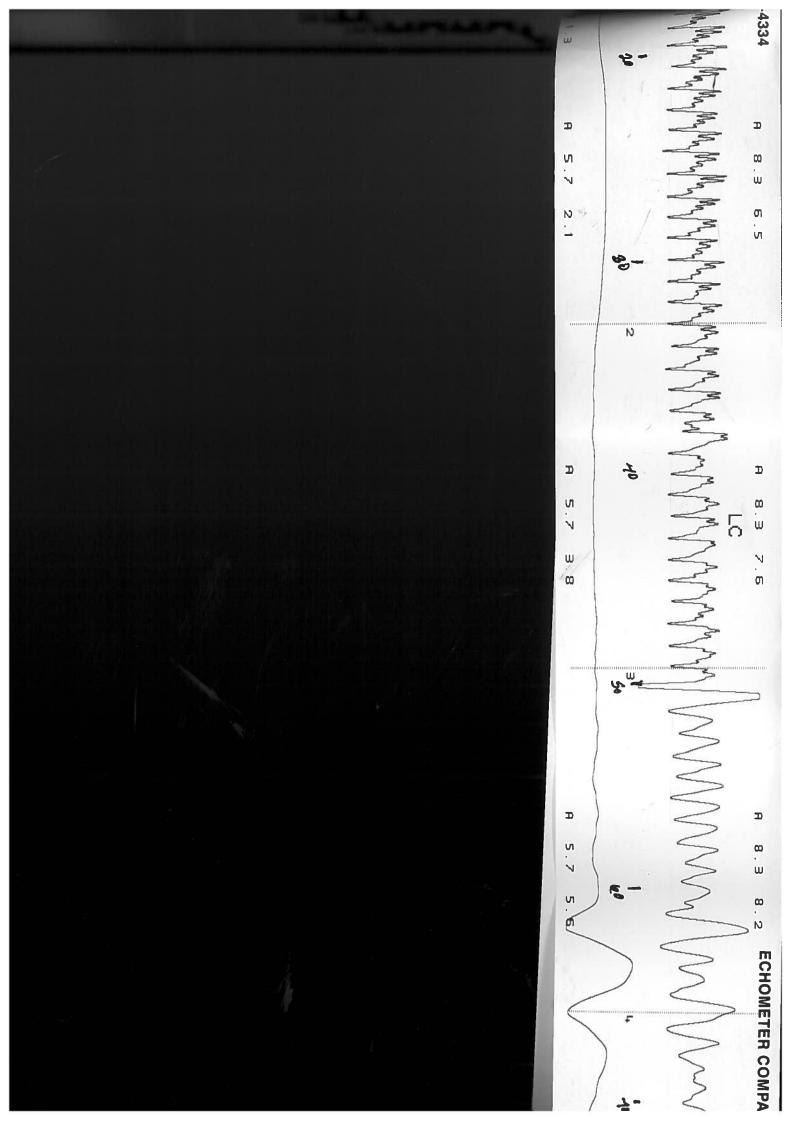
## Mail to the Appropriate KCC Conservation Office:


No.	KCC District Office #1 - 210 E. Frontview, Suite A, Dodge City, KS 67801	Phone 620.682.7933
	KCC District Office #2 - 3450 N. Rock Road, Building 600, Suite 601, Wichita, KS 67226	Phone 316.337.7400
The control of the co	KCC District Office #3 - 137 E. 21st St., Chanute, KS 66720	Phone 620.902.6450
Size State S	KCC District Office #4 - 2301 E. 13th Street, Hays, KS 67601-2651	Phone 785.261.6250


## **ECHOMETER COMPANY PHONE-940-767-4334**

	AT- PRODUCTION RATE	ΔΡ	CASING PRESSURE	WELL Wilkpassow
MAX PRODUCTION	PROD RATE EFF, //	PBH	DISTANCE TO LIQUID 2880	JOINTS TO LIGHT 90
LIQUID LEVEL A P-P 0, 194 mV		P-P 0, 131 mV	UPPER COLLARS A:	10/12/2020
av ⊕:		3	₽	=
A: 5.7			ω ω	11: 06: 03
12,3 VOLTS			PULSE	









Conservation Division District Office No. 2 3450 N. Rock Road Building 600, Suite 601 Wichita, KS 67226



Phone: 316-337-7400 Fax: 316-630-4005 http://kcc.ks.gov/

Laura Kelly, Governor

Susan K. Duffy, Chair Dwight D. Keen, Commissioner Andrew J. French, Commissioner

November 04, 2020

Catherine Stucky
Hartman Oil Co., Inc.
10500 E BERKELEY SQ PKWY STE 100
WICHITA, KS 67206-6816

Re: Temporary Abandonment API 15-015-24121-00-00 WILKONSON 1-32 NE/4 Sec.32-24S-03E Butler County, Kansas

## Dear Catherine Stucky:

"Your temporary abandonment (TA) application for the well listed above has been approved. In accordance with K.A.R. 82-3-111 the TA status of this well will expire 11/04/2021.

- \* If you return this well to service or plug it, please notify the District Office.
- \* If you sell this well you are required to file a Transfer of Operator form, T-1.
- \* If the well will remain temporarily abandoned, you must submit a new TA application, CP-111, before 11/04/2021.

You may contact me at the number above if you have questions.

Very truly yours,

Neal Rupp ECRS"