

Company: Raymond Oil Company, Inc

Operation:

Uploading recovery & pressures

Lease: Michaelis #4

SEC: 3 TWN: 14S RNG: 32W

County: LOGAN State: Kansas

Drilling Contractor: L. D. Drilling, Inc -

Rig 1

Elevation: 2823 GL

Field Name: Rose Garden NW

Pool: WILDCAT Job Number: 213

DATE September

29 2018 **DST #1** Formation: 35 ft Test Interval: 3876 -Total Depth: 3892' 3892' zone

Time On: 09:58 09/29 Time Off: 18:20 09/29

Time On Bottom: 12:18 09/29 Time Off Bottom: 16:03 09/29

Electronic Volume Estimate:

34'

1st Open Minutes: 30 **Current Reading:** 1.9" at 30 min

Max Reading: 1.9"

1st Close Minutes: 60 **Current Reading:** 0" at 60 min

Max Reading: 0"

2nd Open Minutes: 45 **Current Reading:**

1.3" at 45 min

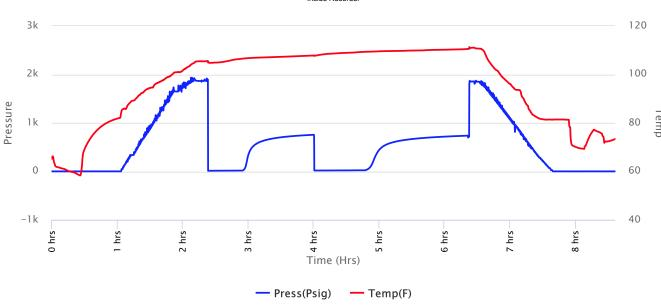
Max Reading: 1.3"

2nd Close Minutes: 90

Current Reading: 0" at 90 min

Max Reading: 0"

Inside Recorder





Company: Raymond Oil Company, Inc Lease: Michaelis #4

State: Kansas Drilling Contractor: L. D. Drilling, Inc -

Rig 1

Elevation: 2823 GL

County: LOGAN

Field Name: Rose Garden NW

SEC: 3 TWN: 14S RNG: 32W

Pool: WILDCAT Job Number: 213

Operation:

Uploading recovery & pressures

DATE

September

29

2018

Formation: 35 ft

Test Interval: 3876 -3892'

Total Depth: 3892'

zone

Time Off: 18:20 09/29

Time On: 09:58 09/29

Time On Bottom: 12:18 09/29 Time Off Bottom: 16:03 09/29

Recovered

| <u>Foot</u> | <u>BBLS</u> | Description of Fluid | | | |
|-------------|-------------|----------------------|--|--|--|
| 10 | 0.1026 | 0 | | | |
| 17 | 0.17442 | SLOCM | | | |

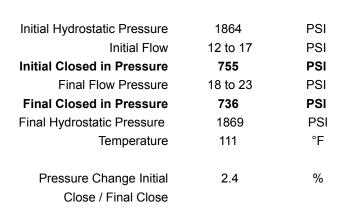
DST #1

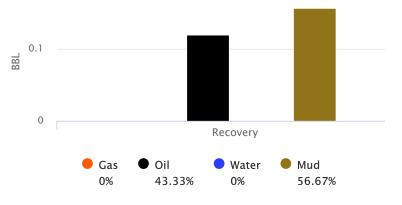
Gas % Oil % Water % Mud % 0 100 0 0 0 90 10 0

Total Recovered: 27 ft

Total Barrels Recovered: 0.27702

| Reversed Out |
|--------------|
| NO |







Company: Raymond Oil Company, Inc Lease: Michaelis #4

County: LOGAN

State: Kansas

SEC: 3 TWN: 14S RNG: 32W

Drilling Contractor: L. D. Drilling, Inc -

Rig 1

Elevation: 2823 GL

Field Name: Rose Garden NW

Pool: WILDCAT Job Number: 213

Operation: Uploading recovery & pressures

> **DATE** September

> > 29 2018

DST #1 Formation: 35 ft Test Interval: 3876 -Total Depth: 3892' 3892' zone

Time On: 09:58 09/29 Time Off: 18:20 09/29

Time On Bottom: 12:18 09/29 Time Off Bottom: 16:03 09/29

BUCKET MEASUREMENT:

1st Open: WSB. Built to 1 3/4 inch in 30 mins

1st Close: NOBB

2nd Open: WSB. Built to 1 1/4 inch in 45 mins

2nd Close: NOBB

REMARKS:

Tool Sample: 0% Gas 20% Oil 0% Water 80% Mud

Gravity: 25.3 @ 60 °F



Company: Raymond Oil Company, Inc Lease: Michaelis #4

Rig 1

State: Kansas Drilling Contractor: L. D. Drilling, Inc -

Elevation: 2823 GL

County: LOGAN

Field Name: Rose Garden NW

SEC: 3 TWN: 14S RNG: 32W

Pool: WILDCAT Job Number: 213

Operation:

Uploading recovery & pressures

DATE

September

29

2018

DST #1

Formation: 35 ft zone

Test Interval: 3876 -

Total Depth: 3892'

3892'

Time On: 09:58 09/29

Time Off: 18:20 09/29

Time On Bottom: 12:18 09/29 Time Off Bottom: 16:03 09/29

Down Hole Makeup

Heads Up: 31.08 FT Packer 1: 3871 FT

Drill Pipe: 3874.51 FT Packer 2: 3876 FT

ID-3 1/4

Top Recorder: 3860.42 FT

Weight Pipe: FT

Bottom Recorder:

3881 FT

ID-2 7/8

Well Bore Size: 7 7/8

Collars: 0 FT

ID-2 1/4

Surface Choke: 1"

Test Tool: 33.57 FT **Bottom Choke:** 5/8"

ID-3 1/2-FH

Jars

Safety Joint

Total Anchor: 16

Anchor Makeup Packer Sub: 1 FT

Perforations: (top): 3 FT

4 1/2-FH

Change Over: 0 FT

Drill Pipe: (in anchor): 0 FT

ID-3 1/4

Change Over: 0 FT

Perforations: (below): 12 FT

4 1/2-FH



Company: Raymond Oil Company, Inc

Lease: Michaelis #4

Operation:

Uploading recovery & pressures

DATE

September

29

2018

DST #1

Formation: 35 ft

Test Interval: 3876 - 3892'

Total Depth: 3892'

SEC: 3 TWN: 14S RNG: 32W

Field Name: Rose Garden NW

Drilling Contractor: L. D. Drilling, Inc -

County: LOGAN State: Kansas

Elevation: 2823 GL

Pool: WILDCAT

Job Number: 213

Rig 1

zone

Time On: 09:58 09/29 Time Off: 18:20 09/29

Time On Bottom: 12:18 09/29 Time Off Bottom: 16:03 09/29

Mud Properties

Mud Type: Chem Weight: 9.1 Viscosity: 54 Filtrate: 7.2 Chlorides: 3000 ppm



Operation:

Uploading recovery &

pressures

Company: Raymond Oil Company, Inc Lease: Michaelis #4 SEC: 3 TWN: 14S RNG: 32W

County: LOGAN State: Kansas

Drilling Contractor: L. D. Drilling, Inc -

Rig 1

Elevation: 2823 GL

Field Name: Rose Garden NW

Pool: WILDCAT Job Number: 213

DATE September

29 2018 DST #1 Formation: 35 ft zone

Test Interval: 3876 -

Total Depth: 3892'

3892'

Time On: 09:58 09/29 Time Off: 18:20 09/29

Time On Bottom: 12:18 09/29 Time Off Bottom: 16:03 09/29

Gas Volume Report

1st Open 2nd Open

| | | Time | Orifice | PSI | MCF/D | | Time | Orifice | PSI | MCF/D |
|--|--|------|---------|-----|-------|--|------|---------|-----|-------|
|--|--|------|---------|-----|-------|--|------|---------|-----|-------|