KOLAR Document ID: 1578510

Kansas Corporation Commission OIL & GAS CONSERVATION DIVISION

Form must be Typed

TEMPORARY ABANDON

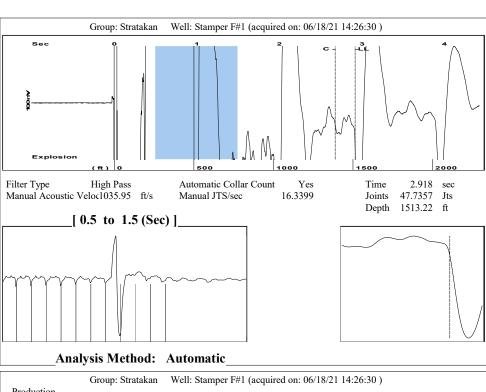
	TEMP	ORARY	ABAND	ONN	IENT W	ELL APP	LICAT	ΓΙΟΝ AII	Form must I blanks must be	_										
OPERATOR: License#					API No. 15-															
Name:																				
Address 1:					Sec Twp S. R EW															
Address 2:					1			feet from N /	=											
City: State: +																				
											Contact Person Email:					Lease Name: Well #:				
											Field Contact Person:								og wsw o	
Field Contact Person Phon	e:()_							ENHR Permit	t #:											
	,				_	orage Permit #: _		Date Shut-In:												
	Conductor	Surf	ace	Pro	duction	Intermedi	iate	Liner	Tubing	9										
Size																				
Setting Depth																				
Amount of Cement																				
Top of Cement																				
Bottom of Cement																				
Casing Fluid Level from Su	rface:		How Det	ermined?				Da	te:											
Casing Squeeze(s):	to w	/	sacks of cer	nent,	to	(bottom) W /	-	_ sacks of cement. Da	te:											
Do you have a valid Oil & G	Gas Lease? Yes	No																		
Depth and Type:	in Hole at	Tools in Ho	ole at	Ca	sing Leaks:	Yes No	Depth of	casing leak(s):												
Type Completion: ALT										of cemen										
Packer Type:								(аерт)												
Total Depth:	pth: Plug Back Depth: F				Plug Back Method:															
Geological Date:																				
ormation Name Formation Top Formation Base				Completion Information																
1	At:	to	Feet	Perfo	ration Interval .	to	Feet	or Open Hole Interval	to	Feet										
2	At:	to	Feet	Perfo	ration Interval -	to	Feet	or Open Hole Interval	to	Feet										
HINDED DENALTY OF DE	D IIIDV I LIEDEDV ATT				ctronically		ND CODE	PECT TO THE BEST OF	E RAV IZNIONAJI I	EDOE										


Submitted Ele

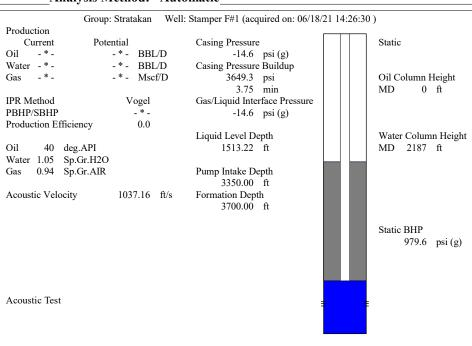
Do NOT Write in This Space - KCC USE ONLY	Date Tested:	Results:	Date Plugged:	Date Repaired:	Date Put Back in Service:
Review Completed by:		Comments:			
TA Approved: Yes	Denied Date:				

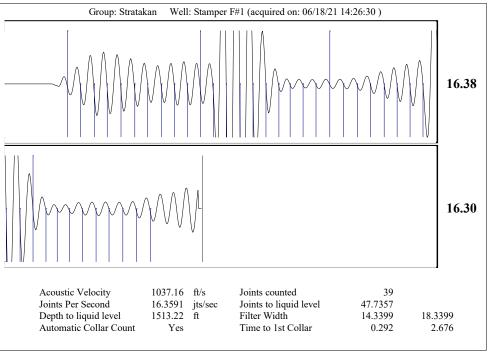
Mail to the Appropriate KCC Conservation Office:

Notice State Case case the talk case from the case of	KCC District Office #1 - 210 E. Frontview, Suite A, Dodge City, KS 67801	Phone 620.682.7933
1000 1000	KCC District Office #2 - 3450 N. Rock Road, Building 600, Suite 601, Wichita, KS 67226	Phone 316.337.7400
	KCC District Office #3 - 137 E. 21st St., Chanute, KS 66720	Phone 620.902.6450
Since there were first out to the total time to the time time time time time time time tim	KCC District Office #4 - 2301 E. 13th Street, Hays, KS 67601-2651	Phone 785.261.6250









Conservation Division District Office No. 4 2301 E. 13th Street Hays, KS 67601-2651



Phone: 785-261-6250 Fax: 785-625-0564 http://kcc.ks.gov/

Laura Kelly, Governor

Andrew J. French, Chairperson Dwight D. Keen, Commissioner Susan K. Duffy, Commissioner

June 21, 2021

Justin Prater StrataKan Exploration, LLC 100 S MAIN ST PLAINVILLE, KS 67663-2234

Re: Temporary Abandonment API 15-163-23242-00-00 STAMPER F 1 SE/4 Sec.29-08S-17W Rooks County, Kansas

Dear Justin Prater:

- "Your temporary abandonment (TA) application for the well listed above has been approved. In accordance with K.A.R. 82-3-111 the TA status of this well will expire 06/21/2022.
- * If you return this well to service or plug it, please notify the District Office.
- * If you sell this well you are required to file a Transfer of Operator form, T-1.
- * If the well will remain temporarily abandoned, you must submit a new TA application, CP-111, before 06/21/2022.

You may contact me at the number above if you have questions.

Very truly yours,

RICHARD WILLIAMS"