KOLAR Document ID: 1585183

Kansas Corporation Commission OIL & GAS CONSERVATION DIVISION

Form must be Typed

### **TEMPORARY ABANDON**

OPERATOR: License# \_\_\_\_\_

Contact Person Email: \_\_\_\_\_

Field Contact Person Phone: ( \_\_\_\_\_ ) \_\_\_\_

Casing Fluid Level from Surface:\_\_\_\_\_

Do you have a valid Oil & Gas Lease? Yes No

Conductor

Casing Squeeze(s): \_\_\_\_\_ to \_\_\_\_ w / \_\_\_\_ sacks of cement,

Type Completion: ALT. I ALT. II Depth of: DV Tool: \_\_\_\_w

2. \_\_\_\_\_ At: \_\_\_\_ to \_\_\_\_ Feet

LINDED DENALTY OF DED HIDY LUEDERY ATTEST THAT THE INCORMATION (

\_\_ Plug Back Depth: \_\_\_

Formation Top Formation Base \_\_\_\_\_ At: \_\_\_\_\_ to \_\_\_\_ Feet

\_\_\_\_\_ Size: \_\_\_\_

\_\_\_\_\_ State: \_\_\_\_ Zip: \_\_\_\_ + \_\_ \_ \_ \_

Surface

Address 1: \_\_\_ Address 2: \_\_\_\_

Size

Setting Depth Amount of Cement Top of Cement **Bottom of Cement** 

Packer Type: \_\_\_ Total Depth: \_\_\_

Geological Date: Formation Name

Contact Person: \_\_\_\_ Phone:( \_\_\_\_\_ ) \_\_\_

Field Contact Person: \_\_\_\_\_

|   | Tw                      | rp S. feet from N feet from E , Long: 84 We DG WSW ENHR Per | N / S<br>E / W<br>(e.gxxx)                         | Line of Section Line of Section  x.xxxxxx)  GL KI |
|---|-------------------------|---|--|---|
| iption: Sec   | Tw                      | rp S. feet from N feet from E , Long: 84 We DG WSW ENHR Per | N / S<br>E / W<br>(e.gxxx)                         | Line of Section Line of Section  x.xxxxxx)  GL KI |
| ion: Lat:  NAD27 NAD  NE:  (check one) Oiermit #:  prage Permit #:  | Tw                      | /p S. feet from   | N / S<br>E / W<br>(e.gxxx)                         | Line of Section Line of Section  x.xxxxxx)  GL KI |
| ion: Lat:   | .xx.xxxxx) 983          | feet from   | N / S<br>E / W<br>(e.gxxx)                         | Line of Section Line of Section  x.xxxxxx)  GL KI |
| ion: Lat:   | .xx.xxxxx) 183          | ieet from E  , Long:  84  We  OG WSW E  ENHR Per            | (e.gxx.  | Line of Section                                   |
| ion: Lat:   | WGS WGS Elevation:      | , Long:   | (e.gxx   | x.xxxxx)  |
| NAD27 NAD  NAD27 NAD  Ne:  (check one) Oi  ermit #:  prage Permit #:  | 183 WGS Levation: Gas C | 84 We DG WSW  ENHR Per                                      | ell #:<br>Other: _<br>mit #:                       | □GL □KI   |
| re:Oie: | Elevation:              | Web G WSW E ENHR Per  | ell #:<br>Other: _<br>mit #:                       |   |
| (check one) Oiermit #:  | Gas                     | OG WSW ENHR Per   | Other: _   |   |
| ermit #:<br>orage Permit #:   | Г                       | ENHR Per  | mit #:   |   |
| orage Permit #:   | C                       |   |  |   |
|   |                         | <br>Date Shut-In:   |  |   |
|   |                         | ate Shut-In:  |  |   |
| Intermediate  |                         |   |  |   |
|   | ₽                       | Liner   |  | Tubing  |
|   |                         |   |  |   |
|   |                         |   |  |   |
|   |                         |   |  |   |
|   |                         |   |  |   |
|   |                         |   |  |   |
| 1   |                         |   |  |   |
|   |                         |   |  |   |
| (bottom) w /  | sac                     | cks of cement.  | Date:  |   |
|   |                         |   |  |   |
| JVaa DNa D  | anth of oosin           | - la ak/a).   |  |   |
| Yes No D  |                         |   |  |   |
| s of cement P   | ort Collar:             | (depth) W /   |  | sack of ceme                                      |
|   | Feet                    | ,   |  |   |
| od:   |                         |   |  |   |
| ou  |                         |   |  |   |
|   |                         |   |  |   |
|   | etion Informa           | tion  |  |   |
| Compl   |                         | pen Hole Interv   | al   | toFee   |
|   | _ Feet or O             |   |  |   |
|   |                         | Completion Information                                      | Completion Information to Feet or Open Hole Interv |   |

# Submitted Electronically


| Do NOT Write in This Space - KCC USE ONLY | Date Tested: | Results:  | Date Plugged: | Date Repaired: | Date Put Back in Service: |
|---|--------------|-----------|---------------|----------------|---------------------------|
| Review Completed by:                      |              | Comments: |               |                |                           |
| TA Approved: Yes D                        | Denied Date: |           |               |                |                           |


## Mail to the Appropriate KCC Conservation Office:

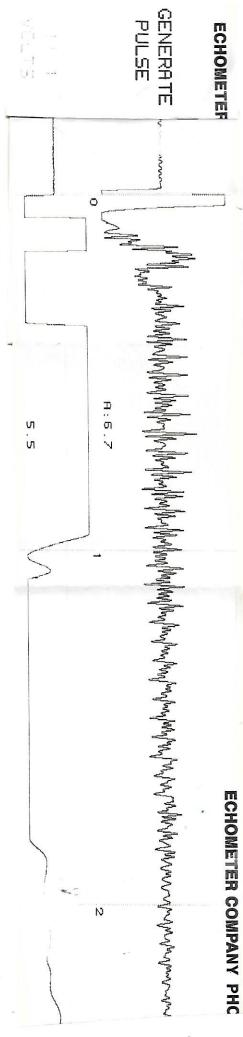
| Notes byte tree to the total and foots the total states that the total states the total sta | KCC District Office #1 - 210 E. Frontview, Suite A, Dodge City, KS 67801               | Phone 620.682.7933 |
|--|--|--------------------|
| The last the | KCC District Office #2 - 3450 N. Rock Road, Building 600, Suite 601, Wichita, KS 67226 | Phone 316.337.7400 |
|  | KCC District Office #3 - 137 E. 21st St., Chanute, KS 66720                            | Phone 620.902.6450 |
| Similar Description of the Contract of the Con | KCC District Office #4 - 2301 E. 13th Street, Hays, KS 67601-2651                      | Phone 785.261.6250 |


# PANY PHONE-940-767-4334

| 07/20/2021 | 22; 11; 24 UTC      |
|------------|---------------------|
|            | PRODUCTION RATE     |
|            | ΔΤ                  |
|            | ΔΡ                  |
|            | CASING PRESSURE     |
| P          | WELL W PETE STIKE + |









Conservation Division District Office No. 2 3450 N. Rock Road Building 600, Suite 601 Wichita, KS 67226



Phone: 316-337-7400 Fax: 316-630-4005 http://kcc.ks.gov/

Laura Kelly, Governor

Andrew J. French, Chairperson Dwight D. Keen, Commissioner Susan K. Duffy, Commissioner

September 07, 2021

KATHY SVITAK Randon Production Company Inc. 2863 SUNFLOWER MARION, KS 66861-9479

Re: Temporary Abandonment API 15-115-19059-00-00 STIKA, PETER 2 SE/4 Sec.16-18S-04E Marion County, Kansas

## Dear KATHY SVITAK:

Your application for Temporary Abandonment (TA) for the above-listed well is denied for the following reasons(s):

# Lack of Tubing, cement, and production information

Pursuant to K.A.R. 82-3-111, the well must be plugged, or returned to service, or obtain temporary abandonment status by 10/07/2021.

This deadline does NOT override any compliance deadline given to you in any Commission Order.

You may contact me if you have any questions.

Sincerely, Jerry Sparling KCC DISTRICT 2