

Company: Jaspar Company Lease: Webster #1

County: ROOKS State: Kansas

Drilling Contractor: Flex Drilling - Rig 1

2nd Close

Minutes: 30

Current Reading:

Elevation: 1839 EGL

Field Name: Roelfs Ext (1/2 E)

SEC: 36 TWN: 7S RNG: 18W

Pool: WILDCAT Job Number: 422 API #: 15-163-24406

Operation:

Uploading recovery & pressures

DATE

2019

November 18

DST #5 Formation: Arbuckle Test Interval: 3312 -Total Depth: 3320' 3320'

Time On: 09:05 11/18 Time Off: 14:32 11/18

Time On Bottom: 10:42 11/18 Time Off Bottom: 12:42 11/18

Electronic Volume Estimate:

15'

1st Open Minutes: 30 **Current Reading:** .8" at 30 min

Max Reading: .9"

1st Close Minutes: 30 Current Reading: 0" at 30 min

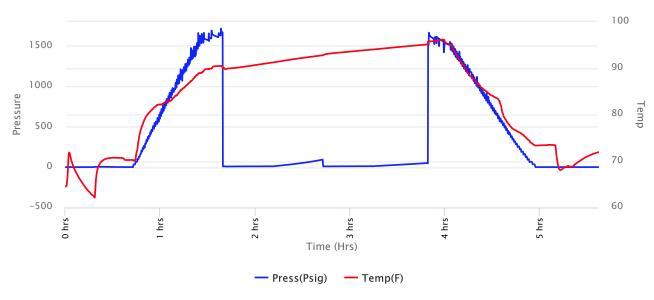
Max Reading: 0"

2nd Open Minutes: 30 **Current Reading:**

.8" at 30 min

0" at 30 min Max Reading: .8" Max Reading: 0"

Inside Recorder





Company: Jaspar Company Lease: Webster #1

SEC: 36 TWN: 7S RNG: 18W County: ROOKS

State: Kansas

Drilling Contractor: Flex Drilling - Rig 1

Elevation: 1839 EGL

Field Name: Roelfs Ext (1/2 E)

Pool: WILDCAT Job Number: 422 API #: 15-163-24406

Operation:

Uploading recovery & pressures

> **DATE** November

> > 18 2019

DST #5 Formation: Arbuckle Test Interval: 3312 -Total Depth: 3320' 3320'

Time On: 09:05 11/18 Time Off: 14:32 11/18

Time On Bottom: 10:42 11/18 Time Off Bottom: 12:42 11/18

Recovered

Foot BBLS		Description of Fluid	
3	0.04269	SLOCM	
3	0.04269	0	

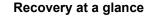
<u>Gas %</u>	<u>Oil %</u>	Water %	Mud %	
0	2	0	98	
0	100	0	0	

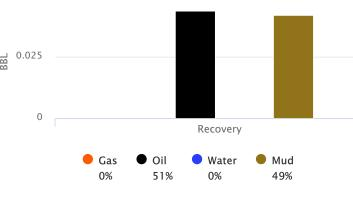
Total Recovered: 6 ft

Total Barrels Recovered: 0.08538

Reversed Out
NO

Initial Hydrostatic Pressure	1607	PSI
Initial Flow	8 to 10	PSI
Initial Closed in Pressure	94	PSI
Final Flow Pressure	11 to 12	PSI
Final Closed in Pressure	51	PSI
Final Hydrostatic Pressure	1607	PSI
Temperature	96	°F
Pressure Change Initial	45.7	%
Close / Final Close		





GIP cubic foot volume: 0



Company: Jaspar Company Lease: Webster #1

SEC: 36 TWN: 7S RNG: 18W County: ROOKS

County: ROOKS State: Kansas

Drilling Contractor: Flex Drilling - Rig 1

Elevation: 1839 EGL

Field Name: Roelfs Ext (1/2 E)

Pool: WILDCAT Job Number: 422 API #: 15-163-24406

Operation:

Uploading recovery & pressures

DATE November

2019

18 **18**

DST #5 Formation: Arbuckle Test Interval: 3312 - Total Depth: 3320'

Time On: 09:05 11/18 Time Off: 14:32 11/18

Time On Bottom: 10:42 11/18 Time Off Bottom: 12:42 11/18

BUCKET MEASUREMENT:

1st Open: WSB. Built to 1 inch in 30 mins

1st Close: NOBB

2nd Open: WSB. Built to 3/4 inch in 30 mins

2nd Close: NOBB

REMARKS:

Tool Sample: 0% Gas 40% Oil 0% Water 60% Mud

Gravity: 27.6 @ 60 °F



Company: Jaspar Company Lease: Webster #1

SEC: 36 TWN: 7S RNG: 18W

County: ROOKS State: Kansas

Drilling Contractor: Flex Drilling - Rig 1

Elevation: 1839 EGL

Field Name: Roelfs Ext (1/2 E)

Pool: WILDCAT Job Number: 422 API #: 15-163-24406

Operation:

Uploading recovery & pressures

DATE

November

18

2019

DST #5

Formation: Arbuckle

Test Interval: 3312 -

Total Depth: 3320'

3320'

Time On: 09:05 11/18

Time Off: 14:32 11/18

Time On Bottom: 10:42 11/18 Time Off Bottom: 12:42 11/18

Down Hole Makeup

Heads Up: 18.85 FT Packer 1: 3307 FT

Drill Pipe: 3305.69 FT Packer 2: 3312 FT

ID-3 1/3

Top Recorder: 3299 FT

Weight Pipe: FT

ID-2 7/8

3314 FT **Bottom Recorder:**

Collars: FT Well Bore Size: 7 7/8

ID-2 1/4

Surface Choke: 1"

Test Tool: 26.16 FT

Bottom Choke: 5/8"

ID-3 1/2-FH

Total Anchor:

Anchor Makeup

Packer Sub: 1 FT

Perforations: (top): FT

4 1/2-FH

Change Over: FT

Drill Pipe: (in anchor):

ID-3 1/3

Change Over: FT

Perforations: (below): 7 FT

4 1/2-FH



Company: Jaspar Company Lease: Webster #1

SEC: 36 TWN: 7S RNG: 18W

County: ROOKS State: Kansas

Drilling Contractor: Flex Drilling - Rig 1

Elevation: 1839 EGL

Field Name: Roelfs Ext (1/2 E)

Operation:

Uploading recovery & pressures

DATE

November

18

2019

Pool: WILDCAT Job Number: 422 API #: 15-163-24406

DST #5 Formation: Arbuckle Test Interval: 3312 - Total Depth: 3320'

3320'

Time On: 09:05 11/18 Time Off: 14:32 11/18

Time On Bottom: 10:42 11/18 Time Off Bottom: 12:42 11/18

Mud Properties

Mud Type: Chem Weight: 9.3 Viscosity: 50 Filtrate: 7.2 Chlorides: 2000 ppm



Operation:

Company: Jaspar Company

Lease: Webster #1

SEC: 36 TWN: 7S RNG: 18W

County: ROOKS State: Kansas

Drilling Contractor: Flex Drilling - Rig 1

Elevation: 1839 EGL

Field Name: Roelfs Ext (1/2 E)

Pool: WILDCAT

DST #5 for - Diamond Testing, LLC

11/18/2019

Uploading recovery & pressures

Job Number: 422 API #: 15-163-24406

DATE

18 2019

DST #5 Formation: Arbuckle Test Interval: 3312 - Total Depth: 3320'

Time On: 09:05 11/18 Time Off: 14:32 11/18

Time On Bottom: 10:42 11/18 Time Off Bottom: 12:42 11/18

Gas Volume Report

1st Open 2nd Open

Orifice PSI MCF/[Time O	rifice PSI MCF/D
-------------------	--------	------------------