

Company: Edison Operating Company, LLC

Operation:

Uploading recovery & pressures

Lease: Reissig #1-23

SEC: 23 TWN: 25S RNG: 13W

County: STAFFORD

State: Kansas

Drilling Contractor: Southwind Drilling,

Inc - Rig 2

Elevation: 1919 Sur Field Name: Leiss Pool: Infield Job Number: 427

API #: 15-185-24063-00-00

DATE December

09 2019 **DST #2** Formation: Simpson Test Interval: 4158 -Total Depth: 4199' Sand 4199'

Time On: 09:23 12/09 Time Off: 15:36 12/09

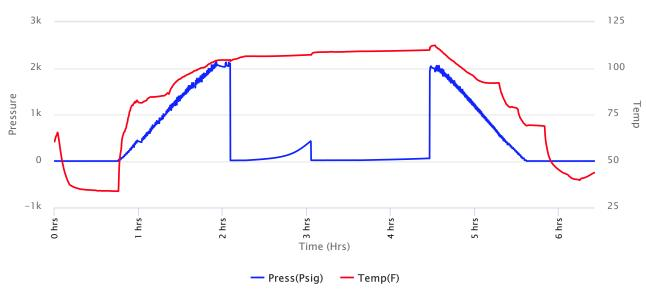
Time On Bottom: 11:26 12/09 Time Off Bottom: 14:36 12/09

Electronic Volume Estimate:

10'



Inside Recorder





Company: Edison Operating Company, LLC Lease: Reissig #1-23

Inc - Rig 2

State: Kansas Drilling Contractor: Southwind Drilling,

SEC: 23 TWN: 25S RNG: 13W

Elevation: 1919 Sur Field Name: Leiss Pool: Infield Job Number: 427

County: STAFFORD

API#: 15-185-24063-00-00

Operation: Uploading recovery & pressures

> **DATE** December

09

2019

DST #2 Formation: Simpson Sand

Test Interval: 4158 -

Total Depth: 4199'

4199'

Time On: 09:23 12/09 Time Off: 15:36 12/09

Time On Bottom: 11:26 12/09 Time Off Bottom: 14:36 12/09

Recovered

<u>Foot</u>	BBLS	Description of Fluid	
5	0.07115	M	
1	0.01423	SLOCM	

Gas % <u>Oil %</u> Water % Mud % 0 0 0 100 0 2 0 98

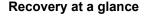
Total Recovered: 6 ft

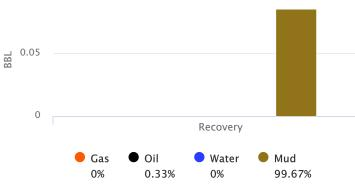
Total Barrels Recovered: 0.08538

Ī	Reversed Out
	NO

Initial Hydrostatic Pressure	2023	PSI
Initial Flow	13 to 16	PSI
Initial Closed in Pressure	430	PSI
Final Flow Pressure	17 to 19	PSI
Final Closed in Pressure	58	PSI
Final Hydrostatic Pressure	2002	PSI
Temperature	110	°F
Pressure Change Initial	86.7	%
Close / Final Close		







GIP cubic foot volume: 0



Company: Edison Operating Company, LLC Lease: Reissig #1-23

Drilling Contractor: Southwind Drilling,

SEC: 23 TWN: 25S RNG: 13W

Inc - Rig 2

Elevation: 1919 Sur Field Name: Leiss Pool: Infield Job Number: 427

County: STAFFORD State: Kansas

API #: 15-185-24063-00-00

Operation: Uploading recovery &

pressures

DATE

December

09

2019

DST #2

Formation: Simpson Sand

Test Interval: 4158 -

Total Depth: 4199'

4199'

Time On: 09:23 12/09

Time Off: 15:36 12/09

Time On Bottom: 11:26 12/09 Time Off Bottom: 14:36 12/09

BUCKET MEASUREMENT:

1st Open: WSB. Built to 3/4 inch in 10 mins

1st Close: NOBB

2nd Open: WSB. Blow Didn't build, died in 30 mins

2nd Close: NOBB

REMARKS:

Tool Sample: 0% Gas 2% Oil 0% Water 98% Mud



Operation:

Uploading recovery & pressures

Company: Edison Operating Company, LLC

Lease: Reissig #1-23

DST #2

SEC: 23 TWN: 25S RNG: 13W

County: STAFFORD

State: Kansas

Drilling Contractor: Southwind Drilling,

Inc - Rig 2

Elevation: 1919 Sur Field Name: Leiss Pool: Infield Job Number: 427

API#: 15-185-24063-00-00

DATE December

09

2019

Formation: Simpson Test Interval: 4158 -Total Depth: 4199' Sand 4199'

Time On: 09:23 12/09 Time Off: 15:36 12/09

Time On Bottom: 11:26 12/09 Time Off Bottom: 14:36 12/09

Down Hole Makeup

Heads Up: 28.43 FT Packer 1: 4153 FT

Drill Pipe: 4153.86 FT Packer 2: 4158 FT

ID-3 1/2 Top Recorder: 4142.42 FT

Weight Pipe: FT **Bottom Recorder:** 4163 FT

ID-2 7/8 Well Bore Size: 7 7/8

ID-2 1/4 **Surface Choke:**

Bottom Choke: Test Tool: 33.57 FT 5/8"

ID-3 1/2-FH

Collars:

Jars

Safety Joint

Total Anchor:

Anchor Makeup

1 FT

0 FT

Packer Sub:

Perforations: (top): 3 FT

4 1/2-FH

Change Over: FT

Drill Pipe: (in anchor): FT

ID-3 1/2

Change Over:

Perforations: (below): 37 FT

4 1/2-FH



SEC: 23 TWN: 25S RNG: 13W

County: STAFFORD

State: Kansas

Drilling Contractor: Southwind Drilling,

Inc - Rig 2 Elevation: 1919 Sur Operation:

Uploading recovery & pressures

Lease: Reissig #1-23

Field Name: Leiss Pool: Infield Job Number: 427

API #: 15-185-24063-00-00

DATE

December

09 2019

DST #2 Formation: Simpson Test Interval: 4158 - Total Depth: 4199' Sand 4199'

Time On: 09:23 12/09 Time Off: 15:36 12/09

Time On Bottom: 11:26 12/09 Time Off Bottom: 14:36 12/09

Mud Properties

Mud Type: Chem Weight: 9.6 Viscosity: 53 Filtrate: 8.8 Chlorides: 8200 ppm

Company: Edison Operating Company, LLC

Lease: Reissig #1-23

SEC: 23 TWN: 25S RNG: 13W

County: STAFFORD State: Kansas

Drilling Contractor: Southwind Drilling,

Inc - Rig 2 Elevation: 1919 Sur Field Name: Leiss 12/9/2019

Uploading recovery & pressures

Pool: Infield Job Number: 427

API #: 15-185-24063-00-00

DATE December

09 2019 DST #2 Formation: Simpson Test Interval: 4158 - Total Depth: 4199' Sand 4199'

Time On: 09:23 12/09 Time Off: 15:36 12/09

Time On Bottom: 11:26 12/09 Time Off Bottom: 14:36 12/09

Gas Volume Report

1st Open 2nd Open

Time Orifice PSI MCF/D Time Orifice PSI MCF
