KOLAR Document ID: 1637900

Kansas Corporation Commission OIL & GAS CONSERVATION DIVISION

TEMPORARY ABANDONI

_____ At: _____ to ____ Feet

Formation Top Formation Base

___ At: _____ to ____ Feet Perforation Interval ____

Geological Date: **Formation Name**

	TEMPO	OIL & GAS				ATION A	Form must be Typed Form must be signed I blanks must be complete	
OPERATOR: License#				API No. 15-				
Name:				Spot Descri	ption:			
Address 2:							S Line of Section	
City:				GPS Location: Lat:, Long:, Long:				
Contact Person:		•		GPS Location	on: Lat:	, Long:	(e.gxxx.xxxxx)	
Phone:()					NAD27 NAD83	wGS84	□GI □KB	
Contact Person Email:				-			#:	
				Well Type: (check one)	as OG WSW	Other:	
Field Contact Person: Field Contact Person Phone: ()				SWD Permit #: ENHR Permit #:				
ried Contact reison rhoi	iie.()				rage Permit #:			
	Conductor	Surface	Prod	duction	Intermediate	Liner	Tubing	
Size								
Setting Depth								
Amount of Cement								
Top of Cement								
Bottom of Cement								
Casing Fluid Level from S	urface:	How Det	ermined?_			Da	ite:	
Casing Squeeze(s):	p) to w /	sacks of cer	ment,	(top) to	(bottom) W /	sacks of cement. Da	ate:	
Do you have a valid Oil &	Gas Lease? Yes	No						
Depth and Type:								
Type Completion: AL	.T. I ALT. II Depth o	f: DV Tool:	w/	sacks	of cement Port Co	llar: w / _	sack of cement	
Packer Type:						(
Total Depth:	Plug Bac	k Depth:	P	Plug Back Metho	od:			

Completion Information

Perforation Interval ______ to _____ Feet or Open Hole Interval _____

____ to ______ Feet or Open Hole Interval _____ to _____ Feet

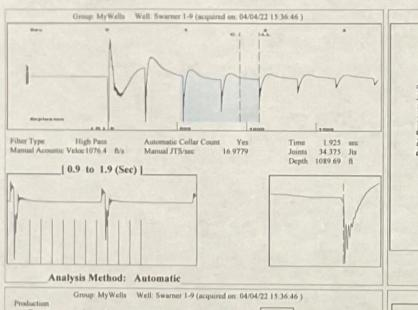
Submitted Electronically

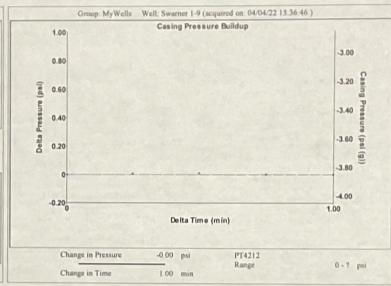
HINDED DENALTY OF DED HIDV I LIEDEDV ATTECT THAT THE INFORMATION CONTAINED LIEDEIN ICTOHE AND CODDECT TO THE DECT OF MY VINOMILEDCE

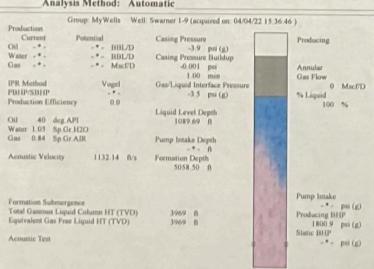
Do NOT Write in This Space - KCC USE ONLY	Date Tested:	Results:	Date Plugged:	Date Repaired:	Date Put Back in Service:
Review Completed by:		Comments:			
TA Approved: Yes C	Denied Date:				

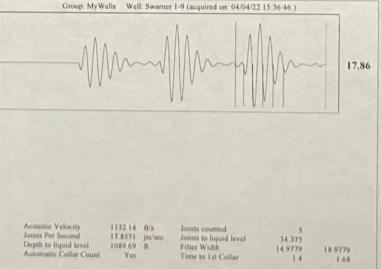
Mail to the Appropriate KCC Conservation Office:

KCC District Office #1 - 210 E.	Frontview, Suite A, Dodge City, KS 67801 Phor	ne 620.682.7933
KCC District Office #2 - 3450	N. Rock Road, Building 600, Suite 601, Wichita, KS 67226 Phor	ne 316.337.7400
KCC District Office #3 - 137 E.	21st St., Chanute, KS 66720 Phor	ne 620.902.6450
KCC District Office #4 - 2301 E	E. 13th Street, Hays, KS 67601-2651 Phor	ne 785.261.6250









Conservation Division District Office No. 1 210 E. Frontview, Suite A Dodge City, KS 67801



Phone: 620-682-7933 http://kcc.ks.gov/

Laura Kelly, Governor

Dwight D. Keen, Chair Susan K. Duffy, Commissioner Andrew J. French, Commissioner

April 07, 2022

Shayne G. Hayes Hayes Oil & Gas LLC 1081 W HWY 160 PO BOX 108 ATTICA, KS 67009-0108

Re: Temporary Abandonment API 15-033-20681-00-00 SWARNER 1-9 SW/4 Sec.09-31S-18W Comanche County, Kansas

Dear Shayne G. Hayes:

- "Your temporary abandonment (TA) application for the well listed above has been approved. In accordance with K.A.R. 82-3-111 the TA status of this well will expire 04/07/2023.
- * If you return this well to service or plug it, please notify the District Office.
- * If you sell this well you are required to file a Transfer of Operator form, T-1.
- * If the well will remain temporarily abandoned, you must submit a new TA application, CP-111, before 04/07/2023.

You may contact me at the number above if you have questions.

Very truly yours,

Michael Maier"