KOLAR Document ID: 1649630

Kansas Corporation Commission OIL & GAS CONSERVATION DIVISION

Form must be Typed

## **TEMPORARY ABANDON**

OPERATOR: License# \_\_\_\_\_

Contact Person Email:

Field Contact Person Phone: ( \_\_\_\_\_ ) \_\_\_\_

Casing Fluid Level from Surface:\_\_\_\_\_

Do you have a valid Oil & Gas Lease? Yes No

Conductor

Casing Squeeze(s): \_\_\_\_\_ to \_\_\_\_ w / \_\_\_\_ sacks of cement,

Type Completion: ALT. I ALT. II Depth of: DV Tool: (depth)

\_\_ Plug Back Depth: \_\_\_

Formation Top Formation Base \_\_\_\_\_ At: \_\_\_\_\_ to \_\_\_\_ Feet

\_\_\_\_\_ Size: \_\_\_

2. \_\_\_\_\_ At: \_\_\_\_ to \_\_\_\_ Feet

LINDED DENALTY OF DED HIDVI HEDERY ATTEST THAT THE INCODMATION OF

\_\_\_\_\_ State: \_\_\_\_ Zip: \_\_\_\_ + \_ \_ \_ \_ \_

Surface

Address 1: \_\_\_ Address 2: \_\_\_\_

Size

Setting Depth Amount of Cement Top of Cement **Bottom of Cement** 

Packer Type: \_\_\_ Total Depth: \_\_\_

Geological Date: Formation Name

Contact Person: \_\_\_\_ Phone:( \_\_\_\_\_ ) \_\_\_

Field Contact Person: \_\_\_

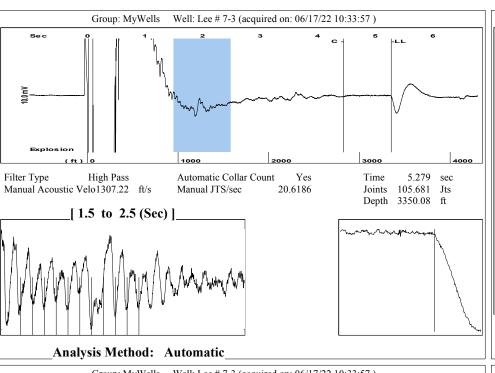
IENT W	ELL APPLICA	TION	Form must be signe All blanks must be complete
•	iption:		
			. R
			E / W Line of Section
GPS Locati	ion: Lat:	, Long:	(e.axxx xxxxx)
Datum:	NAD27 NAD83	WGS84	
,		'	GL
			ell #:
			Other:
	orage Permit #:		
	•		
	F 4		T.1:
luction	Intermediate	Liner	Tubing
	<u> </u>		
			Date:
to	W /	sacks of cement.	Date:
ing Leaks:	Yes No Depth of	casing leak(s):	
		lar: w (depth)	/ sack of cemer
Set at:	Feet		
lug Back Meth	od:		
	O-marketien ka	6	
ation later al	Completion In		
		·	val toFee
tion Interval .	to Feet	or Open Hole Inter	val toFee
FAINED HED	DEIN ISTOLIE AND COD	DECTTO THE DEC	T OF MV VNOW! EDGE

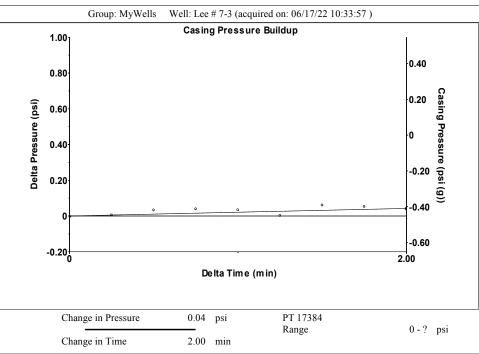
## Submitted Electronically

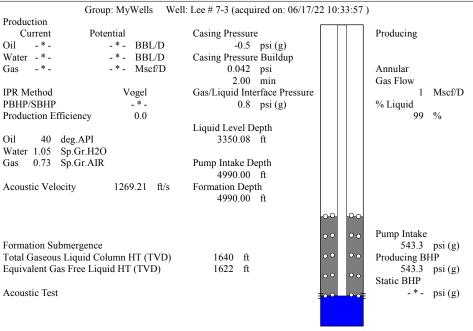
Do NOT Write in This Space - KCC USE ONLY	Date Tested:	Results:	Date Plugged:	Date Repaired:	Date Put Back in Service:
Review Completed by:		Comments:			
TA Approved: Yes [	Denied Date:				

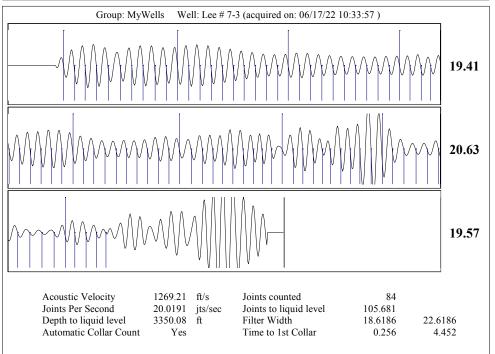
## Mail to the Appropriate KCC Conservation Office:

	KCC District Office #1 - 210 E. Frontview, Suite A, Dodge City, KS 67801	Phone 620.682.7933
	KCC District Office #2 - 3450 N. Rock Road, Building 600, Suite 601, Wichita, KS 67226	Phone 316.337.7400
	KCC District Office #3 - 137 E. 21st St., Chanute, KS 66720	Phone 620.902.6450
	KCC District Office #4 - 2301 E. 13th Street, Hays, KS 67601-2651	Phone 785.261.6250









Conservation Division District Office No. 1 210 E. Frontview, Suite A Dodge City, KS 67801



Phone: 620-682-7933 http://kcc.ks.gov/

Laura Kelly, Governor

Dwight D. Keen, Chair Susan K. Duffy, Commissioner Andrew J. French, Commissioner

June 26, 2022

MELODY FLETCHER Oil Producers, Inc. of Kansas 1710 WATERFRONT PKWY WICHITA, KS 67206-6603

Re: Temporary Abandonment API 15-093-20192-00-00 LEE 7-3 SE/4 Sec.33-25S-36W Kearny County, Kansas

## Dear MELODY FLETCHER:

- "Your temporary abandonment (TA) application for the well listed above has been approved. In accordance with K.A.R. 82-3-111 the TA status of this well will expire 06/26/2023.
- \* If you return this well to service or plug it, please notify the District Office.
- \* If you sell this well you are required to file a Transfer of Operator form, T-1.
- \* If the well will remain temporarily abandoned, you must submit a new TA application, CP-111, before 06/26/2023.

You may contact me at the number above if you have questions.

Very truly yours,

Michael Maier"