## KANSAS CORPORATION COMMISSION **OIL & GAS CONSERVATION DIVISION**

All blanks must be complete

## **TEMPORARY ABANDONMENT WELL APPLICATION**

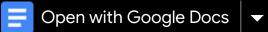
OPERATOR: License#				API No. 15												
				Spot Description:												
									Field Contact Person:				Well Type: (check one) Oil Gas OG WSW Other:			
										Tield Contact Person Phone: ( )			SWD Permit #: ENHR Permit #:			
										( /				rage Permit #:	Date Shut-In:	
													Spud Date:		Date Shut-In:	
										Conductor	Surface	Prod	uction	Intermediate	Liner	Tubing
									Size							
Setting Depth																
Amount of Cement																
Top of Cement																
Bottom of Cement																
Casing Fluid Level from S	urface:	How Dete	ermined? _			Date	e:									
Casing Squeeze(s):	to w /	sacks of cen	nent,	(top) to	(bottom) w /	sacks of cement. Dat	e:									
Do vou have a valid Oil &	Gas Lease? 🗌 Yes 🗌	No														
	( in Hole at	Tools in Hole at	Casi	ng Leaks:	Yes No De	pth of casing leak(s):										
Depth and Type: Dunk						pth of casing leak(s):										
Depth and Type: Juni	.T. I ALT. II Depth o	f: DV Tool:	w /	sacks	of cement Po	rt Collar: w /										
Depth and Type: Juni	.T. I ALT. II Depth o	f: DV Tool:	w /	sacks	of cement Po	rt Collar: w /										
Depth and Type: Juni Type Completion: AL Packer Type:	.T. I ALT. II Depth c	f: DV Tool:	w / Inch S	sacks et at:	of cement Po	rt Collar: w / ceet										
Depth and Type: Dunk	.T. I ALT. II Depth c	f: DV Tool:	w / Inch S	sacks et at:	of cement Po	rt Collar: w / ceet										
Depth and Type: Juni Type Completion: AL Packer Type: Total Depth:	.T. I ALT. II Depth o	f: DV Tool:	w / Inch S	sacks et at:	of cement Po	rt Collar: w / ceet										
Depth and Type: Junł Type Completion: AL Packer Type: Total Depth: Geological Date:	T. I ALT. II Depth of Size: Size: Plug Bad	f: DV Tool:	w / Inch S PI	sacks et at: lug Back Metho	of cement Po	rt Collar: w / <sup>-</sup> eet	sack of cement									

## Submitted Electronically

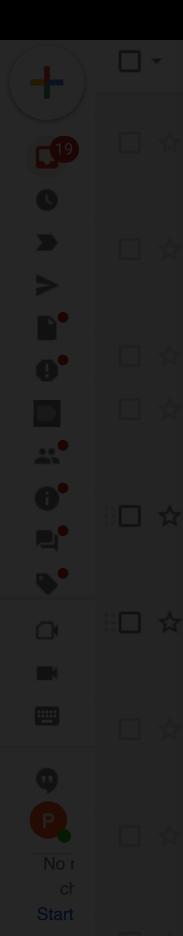
Do NOT Write in This Space - KCC USE ONLY	Date Tested:	Results:	Date Plugged:	Date Repaired:	Date Put Back in Service:
Review Completed by:		Comments:			
TA Approved: Yes	Denied Date:				

## Mail to the Appropriate KCC Conservation Office:

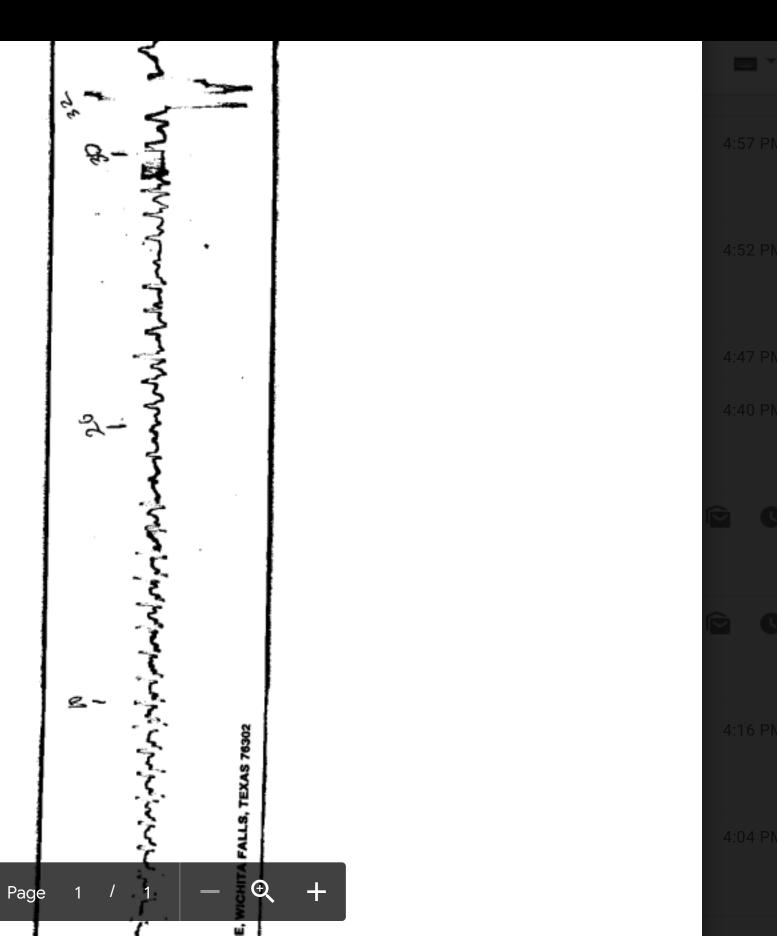
	KCC District Office #1 - 210 E. Frontview, Suite A, Dodge City, KS 67801	Phone 620.682.7933
	KCC District Office #2 - 3450 N. Rock Road, Building 600, Suite 601, Wichita, KS 67226	Phone 316.337.7400
	KCC District Office #3 - 137 E. 21st St., Chanute, KS 66720	Phone 620.902.6450
Anno been been for the been been been been been been been be	KCC District Office #4 - 2301 E. 13th Street, Hays, KS 67601-2651	Phone 785.261.6250







 $\leftarrow$ 



>

Conservation Division District Office No. 3 137 E. 21st Street Chanute, KS 66720



Phone: 620-902-6450 http://kcc.ks.gov/

Dwight D. Keen, Chair Susan K. Duffy, Commissioner Andrew J. French, Commissioner Laura Kelly, Governor

July 27, 2022

Patrick Garbutt Kloberdanz, Paul E. PO BOX 57756 OKLAHOMA CITY, OK 73157-7756

Re: Temporary Abandonment API 15-019-23290-00-00 ROGERS 1 SE/4 Sec.12-32S-08E Chautauqua County, Kansas

**Dear Patrick Garbutt:** 

"Your temporary abandonment (TA) application for the well listed above has been approved. In accordance with K.A.R. 82-3-111 the TA status of this well will expire 07/27/2023.

\* If you return this well to service or plug it, please notify the District Office.

\* If you sell this well you are required to file a Transfer of Operator form, T-1.

\* If the well will remain temporarily abandoned, you must submit a new TA application, CP-111, before 07/27/2023.

You may contact me at the number above if you have questions.

Very truly yours,

Thad Triboulet ECRS"