KOLAR Document ID: 1680885

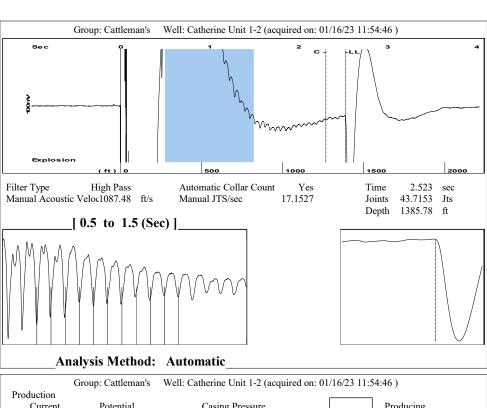
KANSAS CORPORATION COMMISSION OIL & GAS CONSERVATION DIVISION

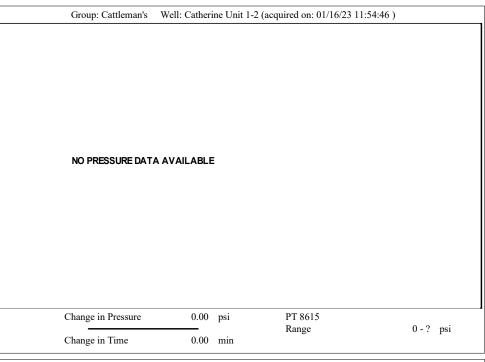
July 2017 Form must be Typed Form must be signed All blanks must be complete

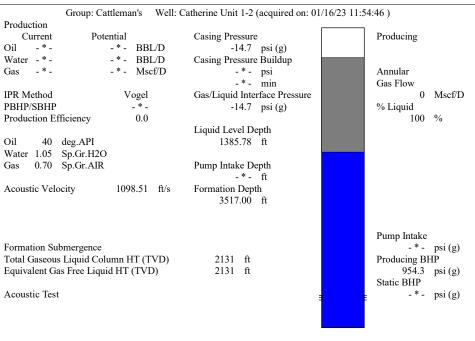
## TEMPORARY ABANDONMENT WELL APPLICATION

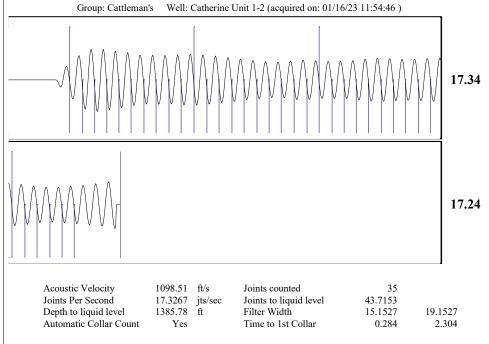
DPERATOR: License#				API No. 15  Spot Description:														
									Address 1:					Sec	Twp S. R.	D	<u> </u>	
Address 2:						feet from N /												
City:         State:         +				GPS Location:         Lat:														
									Field Contact Person Phone: ( )					SWD Permit #: ENHR Permit #:				
													_	•	Date Shut-In:			
										Conductor	Surface	Pro	oduction	Intermediate	Liner	Tubing		
Size																		
Setting Depth																		
Amount of Cement																		
Top of Cement																		
Bottom of Cement																		
Casing Fluid Level from Surf Casing Squeeze(s):																		
Do you have a valid Oil & Ga				, , ,	,													
			Ca	sing Looks:	Ves No Denth	of casing leak(s):												
Depth and Type:																		
Type Completion: ALT.							sack of	cement										
Packer Type:	Size:		Inch	Set at:	Feet													
otal Depth:	Plug Bac	k Depth:		Plug Back Meth	od:													
Geological Date:																		
Formation Name	Formation	Top Formation Book			Completion	Information												
		Top Formation Base	Dorfo	votion laterual	Completion		4-0	Гаа										
		to Feet				et or Open Hole Interval												
	At:	to Feet	Perio	ration interval.	to ree	et or Open Hole Interval -	10	Feet										
INDED DENALTY OF BED	IIIDV I LIEDEDV ATTE	CT TUAT TUE INCODMA	TION CO	NITAINED HER	EIN IS TOLIE AND CO	DDECTTO THE DEST OF	NV KNOWI EI	DOE										
		Submitt	어 티스	ctronicall	A.Z													
		Submitt	eu Ele	Cironican	у													
Do NOT Write in This Space - KCC USE ONLY					Date Plugged:	Date Repaired: Date F	Put Back in Servi	ce:										
Review Completed by:			Comp	nents:														
	Deter		5011111					_										
TA Approved: Yes	Denied Date:																	
		Mail to the Ann	ronriate	KCC Conser	vation Office:													

Stepper State Code code code cod and finally stated water State Code	KCC District Office #1 - 210 E. Frontview, Suite A, Dodge City, KS 67801	Phone 620.682.7933
100   100	KCC District Office #2 - 3450 N. Rock Road, Building 600, Suite 601, Wichita, KS 67226	Phone 316.337.7400
The second of th	KCC District Office #3 - 137 E. 21st St., Chanute, KS 66720	Phone 620.902.6450
Size there had been to be been some time to be been to be been to be been been been been been been been	KCC District Office #4 - 2301 E. 13th Street, Hays, KS 67601-2651	Phone 785.261.6250









Conservation Division District Office No. 4 2301 E. 13th Street Hays, KS 67601-2651



Phone: 785-261-6250 Fax: 785-625-0564 http://kcc.ks.gov/

Laura Kelly, Governor

Dwight D. Keen, Chair Susan K. Duffy, Commissioner Andrew J. French, Commissioner

January 17, 2023

Leo Dorzweiler Cattlemans Oil Operations LLC 2260 CATHERINE RD HAYS, KS 67601-4610

Re: Temporary Abandonment API 15-051-19413-00-00 CATHERINE UNIT 1-2 NE/4 Sec.10-13S-17W Ellis County, Kansas

## Dear Leo Dorzweiler:

- "Your temporary abandonment (TA) application for the well listed above has been approved. In accordance with K.A.R. 82-3-111 the TA status of this well will expire 01/17/2024.
- \* If you return this well to service or plug it, please notify the District Office.
- \* If you sell this well you are required to file a Transfer of Operator form, T-1.
- \* If the well will remain temporarily abandoned, you must submit a new TA application, CP-111, before 01/17/2024.

You may contact me at the number above if you have questions.

Very truly yours,

**RICHARD WILLIAMS"**