KOLAR Document ID: 1674700

KANSAS CORPORATION COMMISSION OIL & GAS CONSERVATION DIVISION

Form CP-111 July 2017 Form must be Typed Form must be signed

TEMPORARY ABANDONMENT WELL APPLICATION

All blanks must be complete

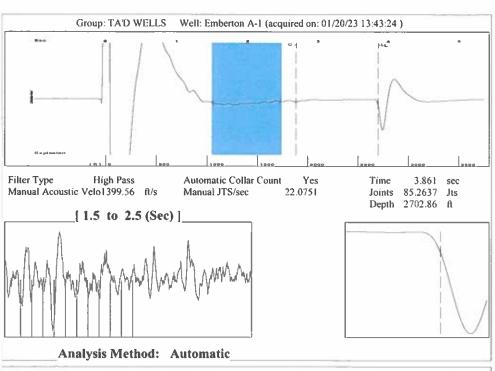
Phone 620.902.6450

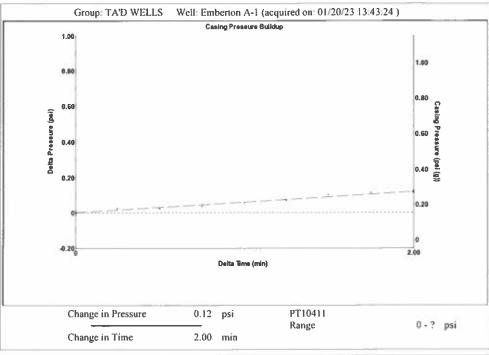
Phone 785.261.6250

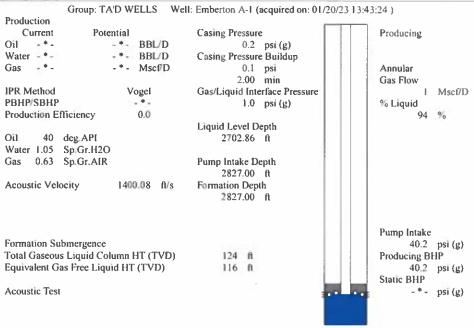
Size Setting Depth Amount of Cement Top of Cement Bottom of Cement Casing Fluid Level from Surface: How Determined? Casing Squeeze(s): (top) (top) Top of Cement	E We de of Section de of Section GL KB
Address 2:	e of Section e of Section GL KB
State: Zip: +	GL KB
City:State:Zip: +	GL KB
Contact Person:	GL KB
Phone:()	
Lease Name:	
Field Contact Person Phone: ()	
Gas Storage Permit #: Spud Date:	
Gas Storage Permit #: Spud Date: Date Shut-In:	
Size Setting Depth Amount of Cement Top of Cement Bottom of Cement Casing Fluid Level from Surface: How Determined? Casing Squeeze(s): (top) (top) Top of Cement	bing
Size Setting Depth Amount of Cement Top of Cement Bottom of Cement Casing Fluid Level from Surface: How Determined? Casing Squeeze(s): (top) (top) Top of Cement	
Setting Depth Amount of Cement Top of Cement Bottom of Cement Casing Fluid Level from Surface: How Determined? Casing Squeeze(s): (top) (top) Top of Cement Top o	
Amount of Cement Top of Cement Bottom of Cement Casing Fluid Level from Surface: How Determined? Date: Casing Squeeze(s): to w / sacks of cement, to w / sacks of cement. Date: Do you have a valid Oil & Gas Lease? Yes No	
Casing Fluid Level from Surface: How Determined? Date: Casing Squeeze(s): to to sacks of cement, to w / sacks of cement. Date: Do you have a valid Oil & Gas Lease?	
Casing Fluid Level from Surface: How Determined? Date: Casing Squeeze(s): to w / sacks of cement, to w / sacks of cement. Date: Do you have a valid Oil & Gas Lease? Yes No	
Casing Squeeze(s): to w / sacks of cement, to w / sacks of cement. Date: Do you have a valid Oil & Gas Lease?	
Casing Squeeze(s): to w / sacks of cement, to w / sacks of cement. Date: Do you have a valid Oil & Gas Lease?	
Do you have a valid Oil & Gas Lease? Yes No	
Depth and Type: Junk in Hole at Tools in Hole at Casing Leaks: Yes No Depth of casing leak(s):	
(depth) (depth) Type Completion: ALT. I Depth of: DV Tool: w / sacks of cement Port Collar: w / sacks of cement (depth)	ck of cement
(deptn) (deptn) Packer Type: Size: Inch Set at: Feet	
Total Depth: Plug Back Depth: Plug Back Method:	
Geological Date:	
Formation Name Formation Top Formation Base Completion Information	- .
1 At: to Feet Perforation Interval to Feet or Open Hole Interval to	
2 At: to Feet Perforation Interval to Feet or Open Hole Interval to	———Feet
I INDED DENALTY OF DED HIDV I LIEDEDV ATTECT THAT THE INCODMATION CONTAINED LIEDEIN IS THE AND CORDECT TO THE DEST OF MY KNOW	II EDGE
Submitted Electronically	
Do NOT Write in This Date Tested: Results: Date Plugged: Date Repaired: Date Put Back in S	Service:
Do NOT Write in This Date Tested: Results: Date Plugged: Date Repaired: Date Put Back in State Plugged: Space - KCC USE ONLY	Service:
	Service:
Space - KCC USE ONLY	Service:
Space - KCC USE ONLY Review Completed by:	Service:
Space - KCC USE ONLY Review Completed by: Comments:	

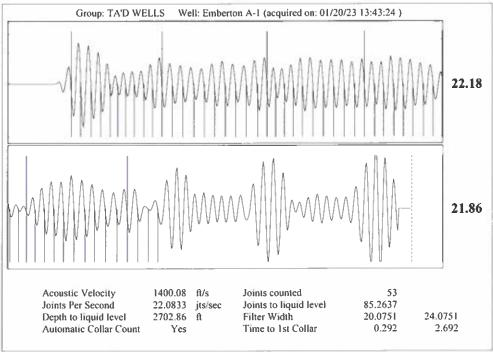
KCC District Office #3 - 137 E. 21st St., Chanute, KS 66720

KCC District Office #4 - 2301 E. 13th Street, Hays, KS 67601-2651









Conservation Division District Office No. 1 210 E. Frontview, Suite A Dodge City, KS 67801



Phone: 620-682-7933 http://kcc.ks.gov/

Laura Kelly, Governor

Susan K. Duffy, Chair Dwight D. Keen, Commissioner Andrew J. French, Commissioner

January 23, 2023

Katherine McClurkan Merit Energy Company, LLC 13727 Noel Road, Suite 1200 Dallas, TX 75240-7362

Re: Temporary Abandonment API 15-129-20222-00-00 Emberton A 1 NE/4 Sec.34-33S-40W Morton County, Kansas

Dear Katherine McClurkan:

- "Your temporary abandonment (TA) application for the well listed above has been approved. In accordance with K.A.R. 82-3-111 the TA status of this well will expire 01/23/2024.
- * If you return this well to service or plug it, please notify the District Office.
- * If you sell this well you are required to file a Transfer of Operator form, T-1.
- * If the well will remain temporarily abandoned, you must submit a new TA application, CP-111, before 01/23/2024.

You may contact me at the number above if you have questions.

Very truly yours,

Michael Maier"