KANSAS CORPORATION COMMISSION OIL & GAS CONSERVATION DIVISION

All blanks must be complete

TEMPORARY ABANDONMENT WELL APPLICATION

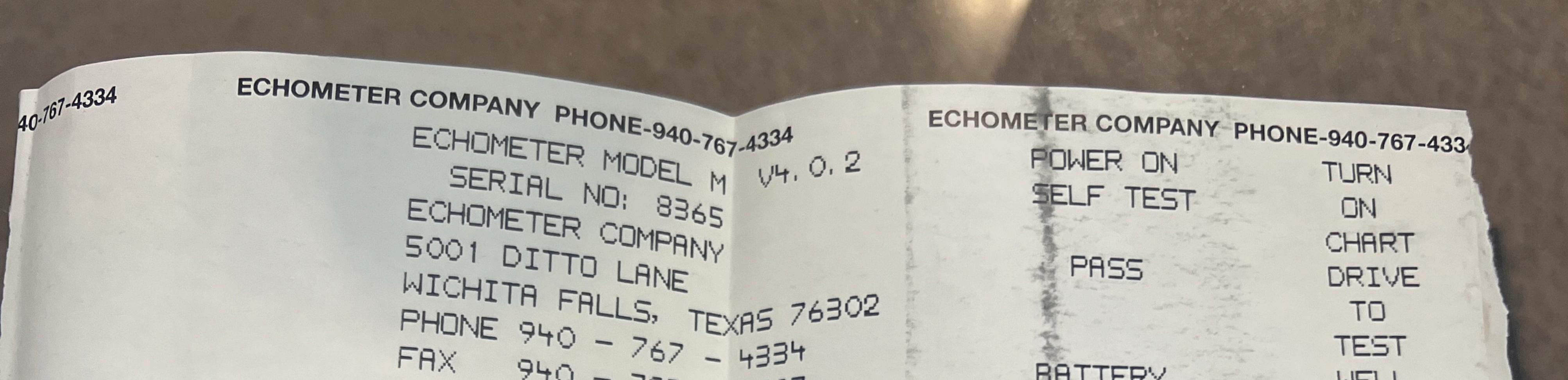
OPERATOR: License#				API No. 15	API No. 15					
				_ Spot Descrip						
Address 1:				_	Se	ec Twp S	S. R	E W		
Address 2:				_		feet from				
City:	State:	_ Zip:	_ +		feet from E / W Line of Section					
Contact Person:				GPS Localio	GPS Location: Lat: , Long: Datum: NAD27 NAD83 WGS84 County:					
Contact Person Email:						V				
Field Contact Person:				Well Type: (c	heck one) 🗌 (Dil 🗌 Gas 🗌 OG 🗌 WSW	Other:			
Field Contact Person Pho					SWD Permit #: ENHR Permit #:					
	//									
				Spud Date:_		Date Shut-In:				
	Conductor	Surface		Production	Intermedia	ate Liner	Tul	bing		
Size										
Setting Depth										
Amount of Cement										
Top of Cement										
Bottom of Cement										
Casing Fluid Level from S	urface:		How Determine	ed?			Date:			
0						sacks of cemen				
Do you have a valid Oil &	Gas Lease? 🗌 Yes [No								
Depth and Type: Juni	in Hole at	Tools in Hole	at	Casing Leaks:	Yes No	Depth of casing leak(s):				
						Port Collar: (depth)	w / sa	ck of cement		
Packer Type:	Size: _		In	ch Set at:		_ Feet				
Total Depth:	Plug Ba	ack Depth:		Plug Back Metho	d:					
Geological Date:										
Formation Name	Formation Top Formation Base				Completion Information					
	۸+-	to	Feet Pe	rforation Interval	to	Feet or Open Hole Inte	erval to _	Feet		
1	AL									
1	At:	to	Feet Pe	rforation Interval -	to	— Feet or Open Hole Inte	erval to _	Feet		

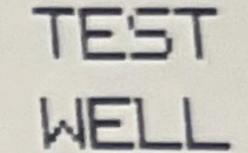
Submitted Electronically

<i>Do NOT Write in This Space -</i> KCC USE ONLY	Date Tested:	Results:	Date Plugged:	Date Repaired:	Date Put Back in Service:
Review Completed by:		Comments:			
TA Approved: 🗌 Yes 🗌 D	Denied Date:				

Mail to the Appropriate KCC Conservation Office:

$\begin{array}{ c c c c c c c c c c c c c c c c c c c$	KCC District Office #1 - 210 E. Frontview, Suite A, Dodge City, KS 67801	Phone 620.682.7933
	KCC District Office #2 - 3450 N. Rock Road, Building 600, Suite 601, Wichita, KS 67226	Phone 316.337.7400
	KCC District Office #3 - 137 E. 21st St., Chanute, KS 66720	Phone 620.902.6450
	KCC District Office #4 - 2301 E. 13th Street, Hays, KS 67601-2651	Phone 785.261.6250





2

ECHOMETER COMPANY PHONE-940-767-4334

WELL Reterson B1 CASING PRESSURE. ΔP ΔT PRODUCTION RATE. ------

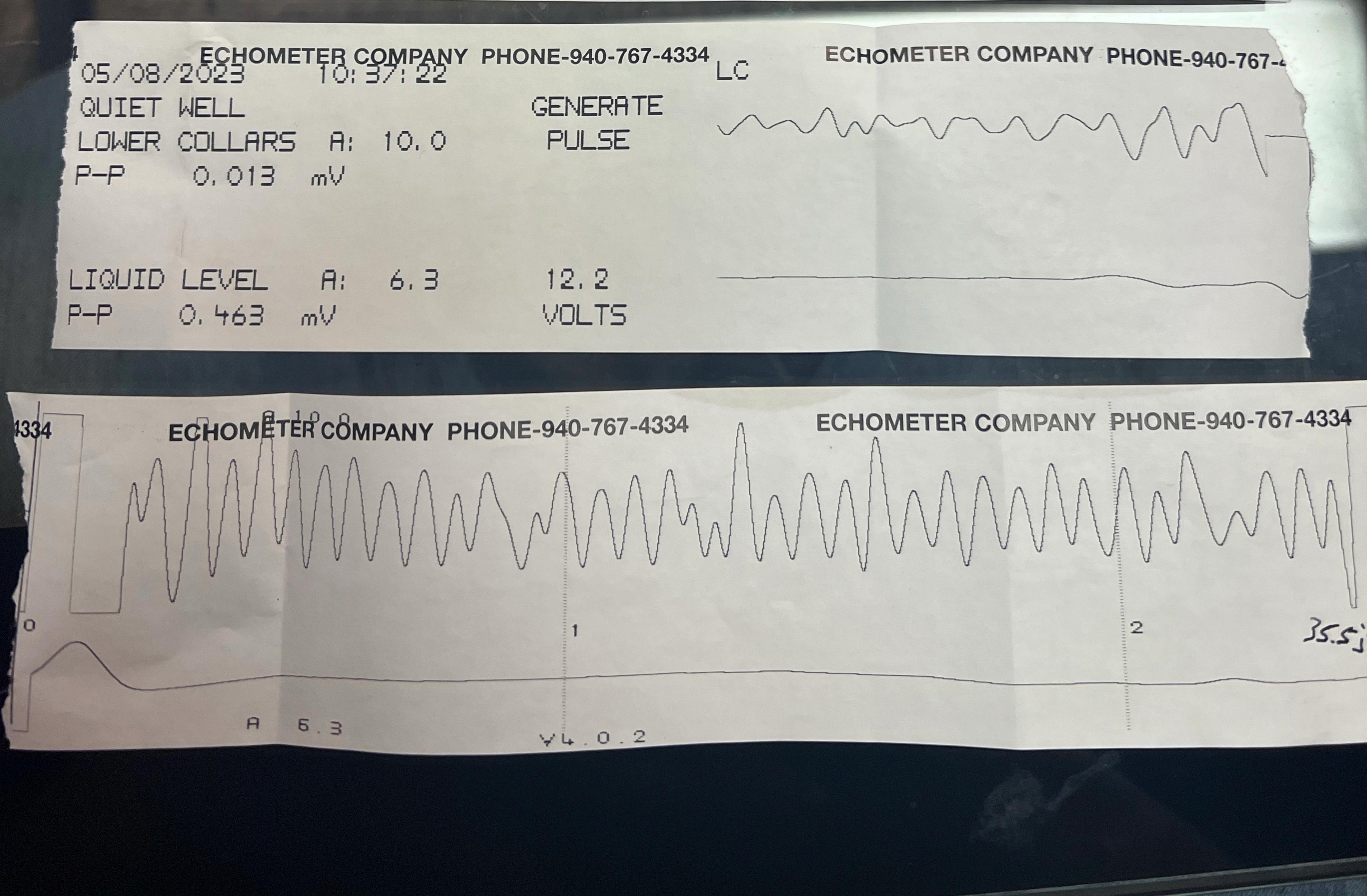
FAX 940 - 723 - 7507

E-MAIL INFOMECHOMETER, COM

ECHOMETER COMPANY PHONE-940-767-4334 JOINTS TO LIQUID. 1,118.25. DISTANCE TO LIQUID. 1,118.25. PBHP SBHP PROD RATE EFF, % MAX PRODUCTION

BATTERY

12.3 VOLTS



Conservation Division District Office No. 2 3450 N. Rock Road Building 600, Suite 601 Wichita, KS 67226



Phone: 316-337-7400 http://kcc.ks.gov/

Susan K. Duffy, Chair Dwight D. Keen, Commissioner Andrew J. French, Commissioner Laura Kelly, Governor

May 11, 2023

Chase Montgomery CK Oil & Gas LLC 3183 US HWY 56 HERINGTON, KS 67449-5000

Re: Temporary Abandonment API 15-127-20507-00-00 PETERSON B 1 SW/4 Sec.23-16S-05E Morris County, Kansas

Dear Chase Montgomery:

"Your temporary abandonment (TA) application for the well listed above has been approved. In accordance with K.A.R. 82-3-111 the TA status of this well will expire 05/11/2024.

* If you return this well to service or plug it, please notify the District Office.

* If you sell this well you are required to file a Transfer of Operator form, T-1.

* If the well will remain temporarily abandoned, you must submit a new TA application, CP-111, before 05/11/2024.

You may contact me at the number above if you have questions.

Very truly yours,

Jerry Sparling"