KOLAR Document ID: 1724404

Kansas Corporation Commission Oil & Gas Conservation Division

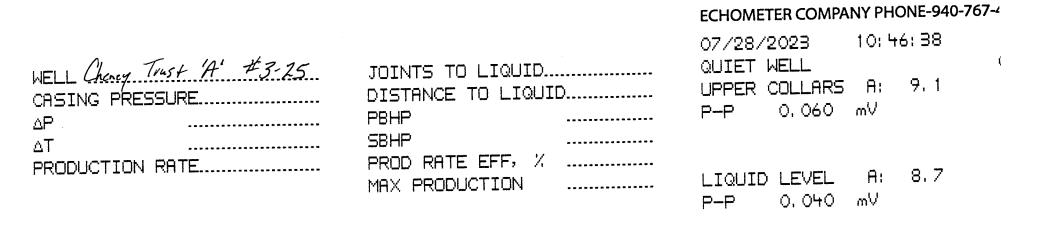
July 2017
Form must be Typed
Form must be signed
All blanks must be complete

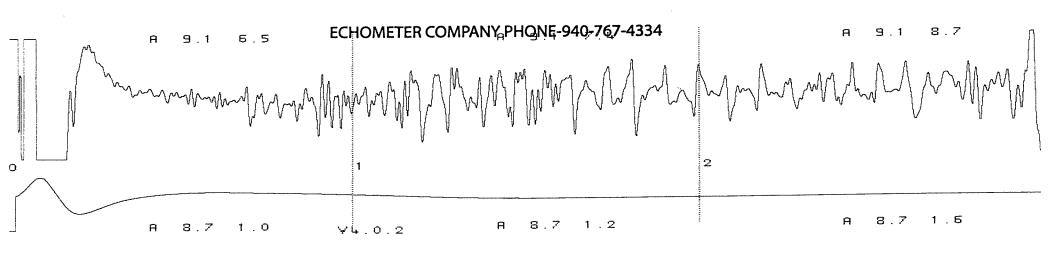
## TEMPORARY ABANDONMENT WELL APPLICATION

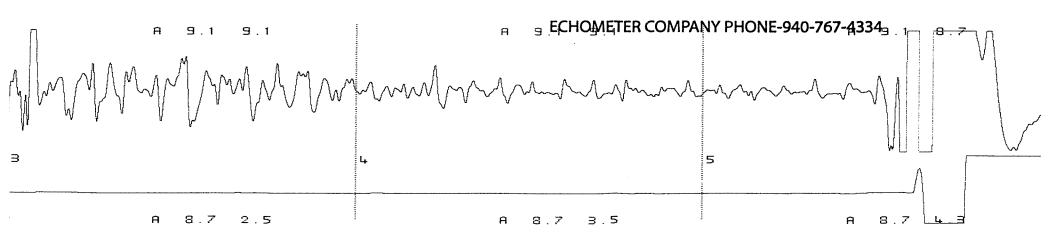
					AFTINO. 13						
Name:						iption:					
Address 1:						Sec.					≣
Address 2:									=	=	
City:	State:	Zip:	+			Same Late					Section
Contact Person:					GPS Locati	on: Lat:	xx.xxxxx)	, Long:	(	(e.gxxx.xxxxx)	
Phone:( )						NAD27 NAD	_			□GL	□ KB
Contact Person Email:						ie:				<del></del>	
Field Contact Person:					Well Type:	(check one) 🗌 Oi	I Gas	og 🗌 ws	SW Oth	ner:	
Field Contact Person Phone					SWD P	ermit #:		ENH	R Permit#	:	
. 10.0	··()					orage Permit #:			In:		
	Conductor	Surface		Pro	duction	Intermediate	e	Liner		Tubing	
Size											
Setting Depth											
Amount of Cement											
Top of Cement											
Bottom of Cement											
Casing Fluid Level from Sur Casing Squeeze(s):  (top) Do you have a valid Oil & Ga Depth and Type:  Type Completion:  Packer Type:  Total Depth:  Geological Date:  Formation Name  1.	to wwas Lease?	No No Tools in Hole a of: DV Tool:  ck Depth:	at	Cas w/_ _ Inch S	tototosing Leaks:sack: Set at:	w / w /	epth of casii ort Collar: Feet	ng leak(s):  (depth)	w /	: sack of	f cement
Casing Squeeze(s):	to wwas Lease?	No No Tools in Hole a of: DV Tool:  ck Depth:	at	Cas w / _ _ Inch \$ F	tototototototosack:sack:to Back Methodation Interval	w /w /w /w /w /	epth of casii ort Collar: Feet	ng leak(s):  (depth)  ation  Deen Hole I	ment. Date	: sack of	f cement
Casing Squeeze(s):	to wwas Lease?	No No Tools in Hole a of: DV Tool: ck Depth: to to to Top Formation E	Base Feet Feet	Cas  W / _  Inch S  Perfor  Perfor	tototototototototototototototototototototototototototototototototototototototototototototototototototototototototototototototototototototototototototototototototototototototototototototototototototototototototototototototototototototototototototototototototototototototototototototototototototototototototototototototototototototototototo	W /	epth of casii ort Collar: Feet etion Informa _ Feet or C _ Feet or C	ng leak(s):  (depth)  ation  Deen Hole I	ment. Date	: sack of	f cementFeetFeet
Casing Squeeze(s):	to w w w w	No No Tools in Hole a of: DV Tool: ck Depth: to to to Top Formation E	Base Feet Feet	Cas  w/_ Inch S  Perfor  Perfor	sing Leaks: sack: Set at: Plug Back Methation Interval ation Interval	W /	epth of casin ort Collar: Feet etion Informa _ Feet or C	ng leak(s):  (depth)  ation  Deen Hole I	Interval	: sack of	Feet Feet
Casing Squeeze(s):  (top)  Do you have a valid Oil & Ga  Depth and Type:  Junk i  Type Completion:  Packer Type:  Total Depth:  Geological Date:  Formation Name  1.  2.  Do NOT Write in This	to w	No No Tools in Hole a of: DV Tool: ck Depth: to to to Top Formation E	Base Feet Feet Feet Resu	Cas  W / _ Inch S  Perfor Perfor Perfor	sing Leaks: sack: sack: Set at: Plug Back Meth ation Interval ation Interval	W /	epth of casin ort Collar: Feet etion Informa Feet or Complete Complete I: Date F	acks of cemning leak(s):  (depth)  ation  Depen Hole I  TTO THE E	Interval Date Pu	toto	Feet Feet

## Mail to the Appropriate KCC Conservation Office:

Norm hade least total fields for the part front makes the company	KCC District Office #1 - 210 E. Frontview, Suite A, Dodge City, KS 67801	Phone 620.682.7933
	KCC District Office #2 - 3450 N. Rock Road, Building 600, Suite 601, Wichita, KS 67226	Phone 316.337.7400
1	KCC District Office #3 - 137 E. 21st St., Chanute, KS 66720	Phone 620.902.6450
	KCC District Office #4 - 2301 E. 13th Street, Hays, KS 67601-2651	Phone 785.261.6250







Conservation Division District Office No. 4 2301 E. 13th Street Hays, KS 67601-2651



Phone: 785-261-6250 http://kcc.ks.gov/

Laura Kelly, Governor

Susan K. Duffy, Chair Dwight D. Keen, Commissioner Andrew J. French, Commissioner

August 10, 2023

Rich Pancake Murfin Drilling Co., Inc. 250 N WATER STE 300 WICHITA, KS 67202-1216

Re: Temporary Abandonment API 15-153-20886-00-00 CHENEY TRUST 'A' 3-25 SW/4 Sec.25-05S-31W Rawlins County, Kansas

## Dear Rich Pancake:

"Your temporary abandonment (TA) application for the well listed above has been approved. In accordance with K.A.R. 82-3-111 the TA status of this well will expire 08/10/2024.

- \* If you return this well to service or plug it, please notify the District Office.
- \* If you sell this well you are required to file a Transfer of Operator form, T-1.
- \* If the well will remain temporarily abandoned, you must submit a new TA application, CP-111, before 08/10/2024.

You may contact me at the number above if you have questions.

Very truly yours,

**RICHARD WILLIAMS"**