Form CP-111 July 2017 Form must be Typed Form must be signed

TEMPORARY ABANDONMENT WELL APPLICATION

All blanks must be complete

Phone 620.902.6450


Phone 785.261.6250


Size Setting Depth Amount of Cement Top of Cement Bottom of Cement Casing Fluid Level from Surface: How Determined? Casing Squeeze(s): (top) (top) Top of Cement	E We de of Section de of Section GL KB
Address 2:	e of Section e of Section GL KB
State: Zip: +	GL KB
City:State:Zip: +	GL KB
Contact Person:	GL KB
Phone:()	
Lease Name:	
Field Contact Person Phone: ()	
Gas Storage Permit #: Spud Date:	
Gas Storage Permit #: Spud Date: Date Shut-In:	
Size Setting Depth Amount of Cement Top of Cement Bottom of Cement Casing Fluid Level from Surface: How Determined? Casing Squeeze(s): (top) (top) Top of Cement	bing
Size Setting Depth Amount of Cement Top of Cement Bottom of Cement Casing Fluid Level from Surface: How Determined? Casing Squeeze(s): (top) (top) Top of Cement	
Setting Depth Amount of Cement Top of Cement Bottom of Cement Casing Fluid Level from Surface: How Determined? Casing Squeeze(s): (top) (top) Top of Cement Top o	
Amount of Cement Top of Cement Bottom of Cement Casing Fluid Level from Surface: How Determined? Date: Casing Squeeze(s): to w / sacks of cement, to w / sacks of cement. Date: Do you have a valid Oil & Gas Lease? Yes No	
Casing Fluid Level from Surface: How Determined? Date: Casing Squeeze(s): to to sacks of cement, to w / sacks of cement. Date: Do you have a valid Oil & Gas Lease?	
Casing Fluid Level from Surface: How Determined? Date: Casing Squeeze(s): to w / sacks of cement, to w / sacks of cement. Date: Do you have a valid Oil & Gas Lease? Yes No	
Casing Squeeze(s): to w / sacks of cement, to w / sacks of cement. Date: Do you have a valid Oil & Gas Lease?	
Casing Squeeze(s): to w / sacks of cement, to w / sacks of cement. Date: Do you have a valid Oil & Gas Lease?	
Do you have a valid Oil & Gas Lease? Yes No	
Depth and Type: Junk in Hole at Tools in Hole at Casing Leaks: Yes No Depth of casing leak(s):	
(depth) (depth) Type Completion: ALT. I Depth of: DV Tool: w / sacks of cement Port Collar: w / sacks of cement (depth)	ck of cement
(deptn) (deptn) Packer Type: Size: Inch Set at: Feet	
Total Depth: Plug Back Depth: Plug Back Method:	
Geological Date:	
Formation Name Formation Top Formation Base Completion Information	- .
1 At: to Feet Perforation Interval to Feet or Open Hole Interval to	
2 At: to Feet Perforation Interval to Feet or Open Hole Interval to	———Feet
I INDED DENALTY OF DED HIDV I LIEDEDV ATTECT THAT THE INCODMATION CONTAINED LIEDEIN IS THE AND CORDECT TO THE DEST OF MY KNOW	II EDGE
Submitted Electronically	
Do NOT Write in This Date Tested: Results: Date Plugged: Date Repaired: Date Put Back in S	Service:
Do NOT Write in This Date Tested: Results: Date Plugged: Date Repaired: Date Put Back in State Plugged: Space - KCC USE ONLY	Service:
	Service:
Space - KCC USE ONLY	Service:
Space - KCC USE ONLY Review Completed by:	Service:
Space - KCC USE ONLY Review Completed by: Comments:	


KCC District Office #3 - 137 E. 21st St., Chanute, KS 66720

KCC District Office #4 - 2301 E. 13th Street, Hays, KS 67601-2651

ECHOMETER COMPANY		TOWETER COMPAN	PH
ME-940-767-4334	ECHOMETER COMPANY PHONE-940-767-4334	02/18/2024 16:54:35	
FLL Leman FY	JOINTS TO LIQUID 1/13		
CHUING PRESSURE	DISTANCE TO LIQUID \$50.2	LOWER COLLARS H: 7.0	
AT	PBHP	P-P 0.08/ mv	
000000000000000000000000000000000000000	SBHD		
FRODUCTION RATE	PROD RATE EFF, %		
	MAX PRODUCTION		-







Conservation Division District Office No. 4 2301 E. 13th Street Hays, KS 67601-2651



Phone: 785-261-6250 http://kcc.ks.gov/

Laura Kelly, Governor

Andrew J. French, Chairperson Dwight D. Keen, Commissioner Annie Kuether, Commissioner

02/27/2024

Brady Pfeiffer Elevate Energy Ltd 7424 S LEWISTON ST AURORA, CO 80016-1458

Re: Temporary Abandonment API 15-065-22354-00-01 DEMUTH 32-19 4 NE/4 Sec.19-06S-22W Graham County, Kansas

Dear Brady Pfeiffer:

"Your temporary abandonment (TA) application for the well listed above has been approved. In accordance with K.A.R. 82-3-111 the TA status of this well will expire 02/27/2025.

- * If you return this well to service or plug it, please notify the District Office.
- * If you sell this well you are required to file a Transfer of Operator form, T-1.
- * If the well will remain temporarily abandoned, you must submit a new TA application, CP-111, before 02/27/2025.

You may contact me at the number above if you have questions.

Very truly yours,

RICHARD WILLIAMS"