KANSAS CORPORATION COMMISSION OIL & GAS CONSERVATION DIVISION

All blanks must be complete

TEMPORARY ABANDONMENT WELL APPLICATION

| OPERATOR: License# | | | | API No. 15- | API No. 15 | | | | | |
|-----------------------------|--|-------------|---------------|---------------------------|---|--------------------------|-------------|--------|-----------|--|
| | | | | Spot Descr | Spot Description: | | | | | |
| Address 1: | | | | | Sec Twp S. R E W | | | | | |
| Address 2: | | | | | feet from N / S Line of Section | | | | | |
| City: | State: | Zip: | + | | feet from E / W Line of Section | | | | | |
| Contact Person: | | | | | GPS Location: Lat: | | | | | |
| | | | | | | | | | | |
| Contact Person Email: | | | | Lagas Nam | | | | | | |
| Field Contact Person: | | | | Well Type: | (check one) 🗌 C | Dil 🗌 Gas 🗌 OG 🗌 W | SW 🗌 Oth | ner: | | |
| Field Contact Person Phon | | | | SWD P | SWD Permit #: ENHR Permit #: | | | | | |
| | | | | Gas Sto | Gas Storage Permit #: Spud Date: Date Shut-In: | | | | | |
| | | | | Spud Date: | | Date Shut- | -In: | | | |
| | Conductor | Surfa | ce | Production | Intermedia | te Liner | | Tubing | J | |
| Size | | | | | | | | | | |
| Setting Depth | | | | | | | | | | |
| Amount of Cement | | | | | | | | | | |
| Top of Cement | | | | | | | | | | |
| Bottom of Cement | | | | | | | | | | |
| Casing Fluid Level from Su | rface: | | _ How Deter | mined? | | | Date: | | | |
| Casing Squeeze(s): | to w | / | sacks of ceme | ent, to | w / | sacks of cen | nent. Date: | | | |
| Do you have a valid Oil & O | Gas Lease? Yes | No | | | | | | | | |
| Depth and Type: 🗌 Junk | in Hole at | Tools in Ho | le at | Casing Leaks: | Yes No I | Depth of casing leak(s): | | | | |
| Type Completion: | | | | | | | | | of cement | |
| Packer Type: | | | | | | | | | | |
| Total Depth: | Plug B | ack Depth: | | Plug Back Meth | iod: | | | | | |
| Geological Date: | | | | | | | | | | |
| Formation Nome | nation Name Formation Top Formation Base | | | | Completion Information | | | | | |
| Formation Name | | | F | De eferentiere heterentel | 10 | Feet or Open Hole | Intonial | to | Foot | |
| 1 | At: | to | Feet | Perforation Interval | to | | mervar | | 1 eet | |


Submitted Electronically


| Do NOT Write in This Space - KCC USE ONLY | Date Tested: | Results: | Date Plugged: | Date Repaired: | Date Put Back in Service: |
|--|--------------|-----------|---------------|----------------|---------------------------|
| Review Completed by: | | Comments: | | | |
| TA Approved: 🗌 Yes 🗌 [| Denied Date: | | | | |

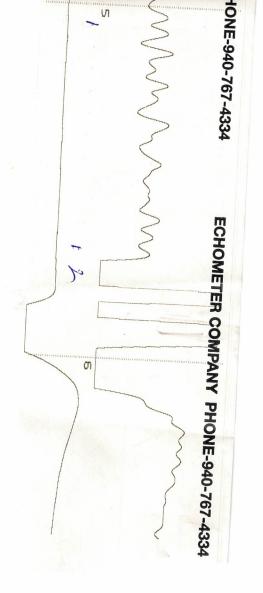
Mail to the Appropriate KCC Conservation Office:

| | KCC District Office #1 - 210 E. Frontview, Suite A, Dodge City, KS 67801 | Phone 620.682.7933 |
|--|--|--------------------|
| | KCC District Office #2 - 3450 N. Rock Road, Building 600, Suite 601, Wichita, KS 67226 | Phone 316.337.7400 |
| | KCC District Office #3 - 137 E. 21st St., Chanute, KS 66720 | Phone 620.902.6450 |
| | KCC District Office #4 - 2301 E. 13th Street, Hays, KS 67601-2651 | Phone 785.261.6250 |









Conservation Division District Office No. 4 2301 E. 13th Street Hays, KS 67601-2651



Phone: 785-261-6250 http://kcc.ks.gov/

Andrew J. French, Chairperson Dwight D. Keen, Commissioner Annie Kuether, Commissioner Laura Kelly, Governor

02/27/2024

Brady Pfeiffer Elevate Energy Ltd 7424 S LEWISTON ST AURORA, CO 80016-1458

Re: Temporary Abandonment API 15-065-22281-00-00 BETHELL 4 SW/4 Sec.17-06S-22W Graham County, Kansas

Dear Brady Pfeiffer:

"Your temporary abandonment (TA) application for the well listed above has been approved. In accordance with K.A.R. 82-3-111 the TA status of this well will expire 04/08/2024.

* If you return this well to service or plug it, please notify the District Office.

* If you sell this well you are required to file a Transfer of Operator form, T-1.

* If the well will remain temporarily abandoned, you must submit a new TA application, CP-111, before 04/08/2024.

You may contact me at the number above if you have questions.

Very truly yours,

RICHARD WILLIAMS"