KOLAR Document ID: 1773034

KANSAS CORPORATION COMMISSION OIL & GAS CONSERVATION DIVISION

July 2017 Form must be Typed Form must be signed

TEMPORARY ABANDONMENT WELL APPLICATION

All blanks must be complete

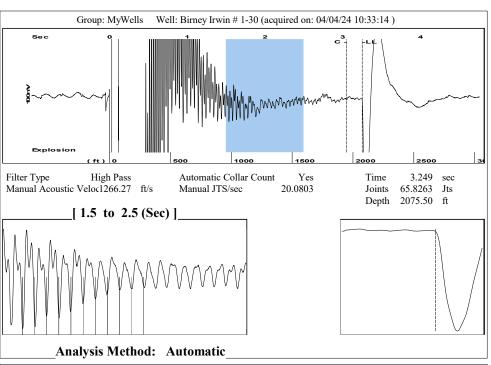
Phone 620.902.6450

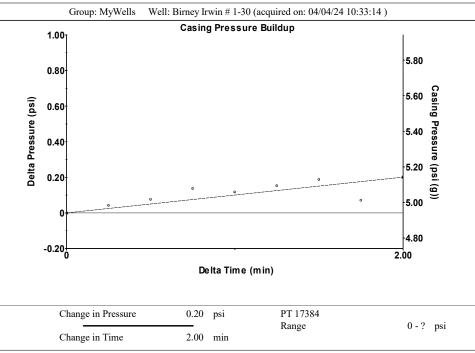
Phone 785.261.6250


OPERATOR: License#					API No. 15-																
Name:					API No. 15- Spot Description: Sec. Twp S. R E W																
																		feet from			
Address 2:					feet from DE / W Line of Section																
Contract Person:					GPS Location	on: Lat:	, Lc	ong:	(e.gxxx.xxxxx)												
Contact Person: Phone:()					Datum: NAD27 NAD83 WGS84 County: Elevation: GL KB Lease Name: Well #: Well #: Well Type: (check one) Oil Gas OG WSW Other: Other: SWD Permit #: ENHR Permit #: Gas Storage Permit #: Storage Permit #:																
																Spud Date:		Date S	hut-In:		
												Conductor	Surfa	ce	Pro	oduction	Intermediat	e Li	ner	Tubing	3
											Size										
											Setting Depth										
Amount of Cement																					
Top of Cement																					
Bottom of Cement																					
Casing Fluid Level from Surf	ace:		_ How Dete	rmined?				D)ate:												
Casing Squeeze(s):	to w	/	sacks of cem	ent,	to	W /	sacks of	cement. D)ate:												
Do you have a valid Oil & Ga	• • •				(100)	(bottom)															
				0	–]v 🗀 v - =															
Depth and Type:																					
Type Completion: ALT.	I ALT. II Depth	of: DV Too	l:(depth)	w/_	sacks	of cement F	Port Collar:	w / .	sack of	of cement											
Packer Type: Size: Inch					Set at:		Feet														
Total Depth:	Plug Back Depth:				Plug Back Method:																
Geological Date:																					
Formation Name	Formatio	n Top Formation	on Base			Comp	letion Information														
I	·			Perfo	erforation Interval to feet or Open Hole Interval to					Feet											
)		to					Feet or Open H														
		10	1 000	1 0110	ration interval	10		ole interva													
INDED DENALTY OF DED	IIIDV I UEDEDV ATT	COT TU AT TUE	INFORMATI	ON CO	NITAINEN HED	EIN IC TOLIE AN		JE DEST A	DE MV IZNOMI I	EDCE											
		5	Submitte	d Ele	ctronically	/															
Do NOT Write in This	o NOT Write in This Date Tested: Results:					Date Plugge	d: Date Repaire	d. Date	e Put Back in Ser	vice.											
Space - KCC USE ONLY				uno.																	
Review Completed by:				Comn	nents:																
TA Approved: Yes	_	:																			
		88-**		mulete!	V00 0 - · ·	ation Office															
Mail to the Appropriate KCC Conservation Office: KCC District Office #1 - 210 E. Frontview, Suite A, Dodge City, KS 67801									Phone 620.68	2 7000											
	KCC Dis	trict Office #2 -	· 3450 N. Roc	к Road,	Building 600, S	Suite 601, Wichita	a, KS 6/226		Phone 316.33	37.7400											

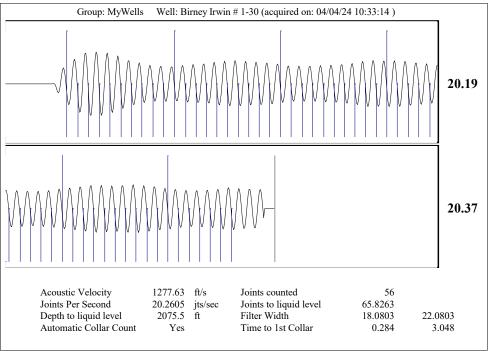
KCC District Office #3 - 137 E. 21st St., Chanute, KS 66720

KCC District Office #4 - 2301 E. 13th Street, Hays, KS 67601-2651









Conservation Division District Office No. 1 210 E. Frontview, Suite A Dodge City, KS 67801



Phone: 620-682-7933 http://kcc.ks.gov/

Laura Kelly, Governor

Andrew J. French, Chairperson Dwight D. Keen, Commissioner Annie Kuether, Commissioner

04/16/2024

MELODY FLETCHER Oil Producers, Inc. of Kansas 1710 WATERFRONT PKWY WICHITA, KS 67206-6603

Re: Temporary Abandonment API 15-175-21902-00-00 BIRNEY-IRWIN 1-30 NW/4 Sec.30-32S-31W Seward County, Kansas

Dear MELODY FLETCHER:

"Your temporary abandonment (TA) application for the well listed above has been approved. In accordance with K.A.R. 82-3-111 the TA status of this well will expire 04/16/2025.

- * If you return this well to service or plug it, please notify the District Office.
- * If you sell this well you are required to file a Transfer of Operator form, T-1.
- * If the well will remain temporarily abandoned, you must submit a new TA application, CP-111, before 04/16/2025.

You may contact me at the number above if you have questions.

Very truly yours,

Michael Maier"