KANSAS CORPORATION COMMISSION OIL & GAS CONSERVATION DIVISION

All blanks must be complete

TEMPORARY ABANDONMENT WELL APPLICATION

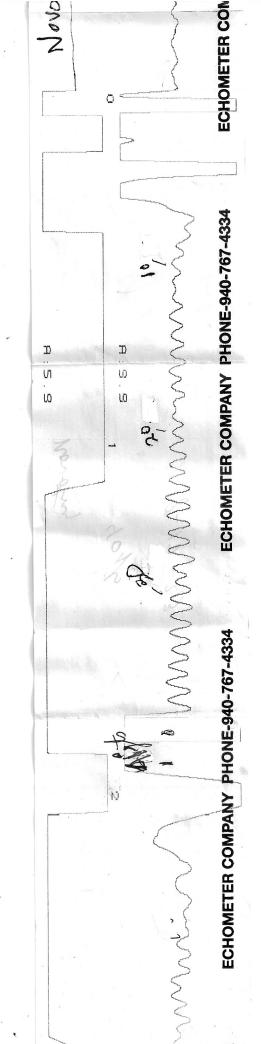
OPERATOR: License# Name:				API No. 15-	API No. 15					
				Spot Descri						
Address 1:					Sec Twp S. R E W					
Address 2:				_		feet from N				
City:	State:	Zip:	_ +	- GPS Locati	GPS Location: Lat:, Long:					
Contact Person:					GPS Location: Lat: (e.g. xx.xxxx) , Long: (e.g. xx.xxxx) Datum: NAD27 NAD83 WGS84 County:					
				Lease Nam						
Field Contact Person:					Well Type: (check one) Oil Gas OG WSW Other:					
Field Contact Person Phone	:()				SWD Permit #: ENHR Permit #:					
	()				rage Permit #: _	Date Shut-In:				
				Spud Dale.		Date Shut-In				
	Conductor	Surfac	e	Production	Intermedia	te Liner	Tubing	g		
Size										
Setting Depth										
Amount of Cement										
Top of Cement										
Bottom of Cement										
Casing Fluid Level from Surf	ace:		How Determi	ned?		D	ate:			
			acks of cement	, to	(bottom) w / _	sacks of cement. D	ate:			
Do you have a valid Oil & Ga	as Lease? Yes	No								
Depth and Type: 🗌 Junk ir	Hole at	Tools in Hole	at	Casing Leaks:	Yes No	Depth of casing leak(s):				
						Port Collar: w /		of cement		
Packer Type:			,							
Total Depth:	Plug Back Depth: P			Plug Back Meth	Plug Back Method:					
Geological Date:										
Formation Name	Formation Top Formation Base			Completion Information						
1	At:	to	Feet	Perforation Interval	to	Feet or Open Hole Interval	to	Feet		
		to	_							

Submitted Electronically


Do NOT Write in This Space - KCC USE ONLY	Date Tested:	Results:	Date Plugged:	Date Repaired:	Date Put Back in Service:
Review Completed by:		Comments:			
TA Approved: 🗌 Yes 🗌 🛛	Denied Date:				

Mail to the Appropriate KCC Conservation Office:

$\begin{array}{ c c c c c c c c c c c c c c c c c c c$	KCC District Office #1 - 210 E. Frontview, Suite A, Dodge City, KS 67801	Phone 620.682.7933
	KCC District Office #2 - 3450 N. Rock Road, Building 600, Suite 601, Wichita, KS 67226	Phone 316.337.7400
	KCC District Office #3 - 137 E. 21st St., Chanute, KS 66720	Phone 620.902.6450
	KCC District Office #4 - 2301 E. 13th Street, Hays, KS 67601-2651	Phone 785.261.6250



\$



RATIFICATION AND EXTENSION OF OIL & GAS

KNOW ALL MEN BY THESE PRESENTS:

WHEREAS, LANGSTON OIL & GAS LLC, 1095 S. 143RD E., WICHITA, KS, 67230, is current operator of the Novotny Lease, as well as owner of an working interest owner in said Novotny Lease on the below described land in which LANE NOVOTNY and DAVID NOVOTNY are each mineral owners, having inherited same through earlier probate proceedings in the estate of their mother; Joan Novotny, and regarding the mineral and royalty estate under the following oil and gas lease(s):

A certain oil and gas lease issued from Joan Novotny, as Lessor, to D.S. Langston, as Lessee, which instrument was dated the 16th day of November, 2011, and now appears of record in the office of the Register of Deeds of Rice Co., Kansas, in Book Oil & Gas 151 PAGE 855, and which lease covers the following described lands;

> The South Half of the Northeast Quarter (S/2 NE/4) of Sec. 31-18S-10W, and located in Rice County, Kansas.

That said mineral owner(s) hereby recognizes said oil & gas lease(s) as being in full force and effect, despite any past interruptions of production thereunder, and further EXTENDS SAID LEASE(S) FOR AN ADDITIONAL 1 (YEAR) from this execution date, and so long thereafter as production continues.

NOW THEREFORE, the undersigned; in exchange for valuable consideration, the receipt and sufficiency of which is hereby acknowledged, does hereby **RATIFY AND CONFIRM the above described oil and gas lease, and grants a 1 (ONE) EXTENSION THEREOF.**

Dated this ______day of AUGUST, 2024.

ANE NOVOTNY

Mineral Owner

STATE OF KANSAS

COUNTY OF RENO

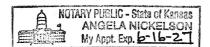
ACKNOWLEDGMENT

))

Before me, the undersigned, a Notary Public, in and for said County and State, on this <u>23</u> day of August, 2024, personally appeared LANE NOVOTNY, and to me known, a person who executed the foregoing instrument, and acknowledged to me that he executed the same of as his free and voluntary act and deed for the purposes and uses therein set forth.

Given under my hand and seal the day and year last above written.

My Commission Expires 6-16-27



Ungela Nickelsar Notary Public

Conservation Division District Office No. 2 3450 N. Rock Road Building 600, Suite 601 Wichita, KS 67226



Phone: 316-337-7400 http://kcc.ks.gov/

Andrew J. French, Chairperson Dwight D. Keen, Commissioner Annie Kuether, Commissioner Laura Kelly, Governor

08/23/2024

D S LANGSTON Langston Oil & Gas LLC 1095 S 143RD STREET EAST WICHITA, KS 67230-9704

Re: Temporary Abandonment API 15-159-22689-00-00 NOVOTNY 31-L NE/4 Sec.31-18S-10W Rice County, Kansas

Dear D S LANGSTON:

"Your temporary abandonment (TA) application for the well listed above has been approved. In accordance with K.A.R. 82-3-111 the TA status of this well will expire 08/23/2025.

* If you return this well to service or plug it, please notify the District Office.

* If you sell this well you are required to file a Transfer of Operator form, T-1.

* If the well will remain temporarily abandoned, you must submit a new TA application, CP-111, before 08/23/2025.

You may contact me at the number above if you have questions.

Very truly yours,

Keith Karlin, ECRS"