# KANSAS CORPORATION COMMISSION OIL & GAS CONSERVATION DIVISION

Form T-1
April 2019
Form must be Typed
Form must be Signed
All blanks must be Filled

# REQUEST FOR CHANGE OF OPERATOR TRANSFER OF INJECTION OR SURFACE PIT PERMIT

Form KSONA-1, Certification of Compliance with the Kansas Surface Owner Notification Act, MUST be submitted with this form.

Check applicable boxes:	1		
Oil Lease: No. of Oil Wells**	Effective Date of Transfer:  KS Dept of Revenue Lease No.:		
Gas Lease: No. of Gas Wells**			
Gas Gathering System:	Lease Name:		
Saltwater Disposal Well - Permit No.:			
Spot Location:feet from N / S Line	SecTwpRE \[ V		
feet from E / W Line	Legal Description of Lease:		
Enhanced Recovery Project Permit No.:	_		
Entire Project: Yes No	County:		
Number of Injection Wells**	Production Zone(s):		
Field Name:	Injection Zone(s):		
** Side Two Must Be Completed.	Injection Zone(s).		
Surface Pit Permit No.:	feet from N / S Line of Section		
(API No. if Drill Pit, WO or Haul)	feet from E / W Line of Section		
Type of Pit: Emergency Burn Settling	Haul-Off Workover Drilling		
Past Operator's License No.	Contact Person:		
Past Operator's Name & Address:	Phone:		
	Date:		
Title:	Signature:		
New Operator's License No.	Contact Person:		
New Operator's Name & Address:	Phone:		
	Oil / Gas Purchaser:		
New Operator's Email:			
Title:			
Title.	Oignature.		
Acknowledgment of Transfer: The above request for transfer of inject	tion authorization, surface pit permit # has beer		
noted, approved and duly recorded in the records of the Kansas Corporati	ion Commission. This acknowledgment of transfer pertains to Kansas Corporation		
Commission records only and does not convey any ownership interest in t	the above injection well(s) or pit permit.		
is acknowledged a	as is acknowledged as		
the new operator and may continue to inject fluids as authorized b	the new operator of the above named lease containing the surface pit		
Permit No.: Recommended action:			
Date:	Date:		
Authorized Signature	Authorized Signature		
DISTRICT EPR	PRODUCTION UIC		
1			

#### Side Two

#### Must Be Filed For All Wells

KDOR Lease No.:					
* Lease Name: _			_ * Location:		
Well No.	API No. (YR DRLD/PRE '67)	Footage from Sec (i.e. FSL = Feet from		Type of Well (Oil/Gas/INJ/WSW)	Well Status (PROD/TA'D/Abandoned)
		<i>Circle:</i> FSL/FNL	Circle: FEL/FWL _		
		FSL/FNL	FEL/FWL		
		FSL/FNL	FEL/FWL _		
		FSL/FNL	FEL/FWL _		
		FSL/FNL	FEL/FWL _		
		FSL/FNL	FEL/FWL _		
		FSL/FNL	FEL/FWL _		
		FSL/FNL	FEL/FWL _		
		FSL/FNL	FEL/FWL _		
		FSL/FNL	FEL/FWL _		
		FSL/FNL	FEL/FWL _		
		FSL/FNL	FEL/FWL _		
		FSL/FNL	FEL/FWL _		
		FSL/FNL	FEL/FWL _		
		FSL/FNL	FEL/FWL _		
	_	FSL/FNL	FEL/FWL _		
		FSL/FNL	FEL/FWL _		
		FSL/FNL	FEL/FWL _		
		FSL/FNL	FEL/FWL		
		FSL/FNL	FEL/FWL		
		FSL/FNL	FEL/FWL		
			FEL/FWL _		
		FSL/FNL	FEL/FWL _		
		FSL/FNL	FEL/FWL _		

A separate sheet may be attached if necessary.

<sup>\*</sup> When transferring a unit which consists of more than one lease please file a separate side two for each lease. If a lease covers more than one section please indicate which section each well is located.

#### Side Two

#### Must Be Filed For All Wells

KDOR Lease No.:					
* Lease Name: _			_ * Location:		
Well No.	API No. (YR DRLD/PRE '67)	Footage from Sec (i.e. FSL = Feet from		Type of Well (Oil/Gas/INJ/WSW)	Well Status (PROD/TA'D/Abandoned)
		<i>Circle:</i> FSL/FNL	Circle: FEL/FWL _		
		FSL/FNL	FEL/FWL		
		FSL/FNL	FEL/FWL _		
		FSL/FNL	FEL/FWL _		
		FSL/FNL	FEL/FWL _		
		FSL/FNL	FEL/FWL _		
		FSL/FNL	FEL/FWL _		
		FSL/FNL	FEL/FWL _		
		FSL/FNL	FEL/FWL _		
		FSL/FNL	FEL/FWL _		
		FSL/FNL	FEL/FWL _		
		FSL/FNL	FEL/FWL _		
		FSL/FNL	FEL/FWL _		
		FSL/FNL	FEL/FWL _		
		FSL/FNL	FEL/FWL _		
	_	FSL/FNL	FEL/FWL _		
		FSL/FNL	FEL/FWL _		
		FSL/FNL	FEL/FWL _		
		FSL/FNL	FEL/FWL		
		FSL/FNL	FEL/FWL		
		FSL/FNL	FEL/FWL		
			FEL/FWL _		
		FSL/FNL	FEL/FWL _		
		FSL/FNL	FEL/FWL _		

A separate sheet may be attached if necessary.

<sup>\*</sup> When transferring a unit which consists of more than one lease please file a separate side two for each lease. If a lease covers more than one section please indicate which section each well is located.

#### Side Two

#### Must Be Filed For All Wells

KDOR Lease No.:					
* Lease Name: _			_ * Location:		
Well No.	API No. (YR DRLD/PRE '67)	Footage from Sec (i.e. FSL = Feet from		Type of Well (Oil/Gas/INJ/WSW)	Well Status (PROD/TA'D/Abandoned)
		<i>Circle:</i> FSL/FNL	Circle: FEL/FWL _		
		FSL/FNL	FEL/FWL		
		FSL/FNL	FEL/FWL _		
		FSL/FNL	FEL/FWL _		
		FSL/FNL	FEL/FWL _		
		FSL/FNL	FEL/FWL _		
		FSL/FNL	FEL/FWL _		
		FSL/FNL	FEL/FWL _		
		FSL/FNL	FEL/FWL _		
		FSL/FNL	FEL/FWL _		
		FSL/FNL	FEL/FWL _		
		FSL/FNL	FEL/FWL _		
		FSL/FNL	FEL/FWL _		
		FSL/FNL	FEL/FWL _		
		FSL/FNL	FEL/FWL _		
	_	FSL/FNL	FEL/FWL _		
		FSL/FNL	FEL/FWL _		
		FSL/FNL	FEL/FWL _		
		FSL/FNL	FEL/FWL		
		FSL/FNL	FEL/FWL		
		FSL/FNL	FEL/FWL		
			FEL/FWL _		
		FSL/FNL	FEL/FWL _		
		FSL/FNL	FEL/FWL _		

A separate sheet may be attached if necessary.

<sup>\*</sup> When transferring a unit which consists of more than one lease please file a separate side two for each lease. If a lease covers more than one section please indicate which section each well is located.

### Kansas Corporation Commission Oil & Gas Conservation Division

Form KSONA-1
July 2021
Form Must Be Typed
Form must be Signed
All blanks must be Filled

# CERTIFICATION OF COMPLIANCE WITH THE KANSAS SURFACE OWNER NOTIFICATION ACT

This form must be submitted with all Forms C-1 (Notice of Intent to Drill); CB-1 (Cathodic Protection Borehole Intent); T-1 (Request for Change of Operator Transfer of Injection or Surface Pit Permit); and CP-1 (Well Plugging Application).

Any such form submitted without an accompanying Form KSONA-1 will be returned.

Select the corresponding form being filed: C-1 (Intent) CB	3-1 (Cathodic Protection Borehole Intent) T-1 (Transfer) CP-1 (Plugging Application)
OPERATOR: License #	_
Address 1:	<u> </u>
Address 2:	
City: State: Zip:+	If filing a Form T-1 for multiple wells on a lease, enter the legal description of
Contact Person:	the lease helow:
Phone: ( ) Fax: ( )	_
Email Address:	_
Surface Owner Information:	
Name:	When filing a Form T-1 involving multiple surface owners, attach an additional
Address 1:	sheet listing all of the information to the left for each surface owner. Surface owner information can be found in the records of the register of deeds for the
Address 2:	
City: State: Zip:+	_
the KCC with a plat showing the predicted locations of lease roads, are preliminary non-binding estimates. The locations may be entere	athodic Protection Borehole Intent), you must supply the surface owners and tank batteries, pipelines, and electrical lines. The locations shown on the plated on the Form C-1 plat, Form CB-1 plat, or a separate plat may be submitted.
provided the following to the surface owner(s) of the land Form C-1, Form CB-1, Form T-1, or Form CP-1 that I am C-1 or Form CB-1, the plat(s) required by this form; and 3) I	tice Act (see Chapter 55 of the Kansas Statutes Annotated), I have d upon which the subject well is or will be located: 1) a copy of the filing in connection with this form; 2) if the form being filed is a Form my operator name, address, phone number, fax, and email address.  s). I acknowledge that, because I have not provided this information, rface owner(s). To mitigate the additional cost of the KCC performing
this task, I acknowledge that I must provide the name and and that I am being charged a \$30.00 handling fee, payable	address of the surface owner by filling out the top section of this form e to the KCC, which is enclosed with this form.
form and the associated Form C-1, Form CB-1, Form T-1, or Form C	ling fee with this form. If the fee is not received with this form, the KSONA-1 CP-1 will be returned.
I hereby certify that the statements made herein are true and correct	ct to the best of my knowledge and belief.
Date: Signature of Operator or Agent:	Title:

#### ASSIGNMENT OF OIL AND GAS LEASES

The undersigned, Marlaw, LLC, HAK Oil, LLC, Werth Exploration, LLC, Kelso Oil & Gas, Inc., Paul Orth, Debora M. Orth, The Richard V. Sellers and Teresa D. Sellers Revocable Living Trust dated 12-19-2016, Twin City Co., LC, Dennis J. Pfannenstiel, Abby M. Pfannenstiel, Robert K. Wall, Renae E. Wall, Richard L. Thomas, Lori Thomas, Steve Werth, Joyce Werth, Roth Revocable Trust dated June 7, 2011, Troy A. Rupp, Peggy Rupp, John E. Becker, Dennis A. Rector, Trina M. Rector, Bernard H. Werth and Lona M. Werth, Trustees of the Bernard and Lona Werth Living Trust dated 10-31-2022, M & D Oil, LLC, Victor Parsell, and Roger A. Hallenbeck Trust u/a dated 3/3/05 (hereinafter called "Assignors"), for good and valuable consideration, the receipt of which is hereby acknowledged, does hereby sell, assign, convey, transfer and set over unto GRAND MESA OPERATING COMPANY, a Kansas corporation, whose address is 1700 N. Waterfront Pkwy., Bldg.600, Wichita, KS 67206 (hereinafter called "Assignee"), and its successors and assigns, all right, title, and interest in, to and under the oil and gas leases described on Exhibit A, attached hereto and made a part hereof by this reference, together with a like interest in and to the property incident and appurtenant thereto, which shall include, without limitation (the "Assigned Interests"):

- a) All wells, including disposal and injection wells, easements, permits, salt water disposal agreements, gathering lines or other pipelines, tanks, compressors, and other equipment and personal property located thereon or used or obtained in connection with the development and operation said leases;
- b) All contracts and contractual and legal rights of every nature pertaining to the leases or lands described on Exhibit A or the production or proceeds therefrom, including without limitation all operating agreements, rights and obligations to share in production and costs by virtue of declarations of units or unitization agreements, gas purchase contracts, division orders, or other contracts, express or implied; and
- c) All easements, rights of way, surface leases and other interests in real estate described on Exhibit A, or incident or pertaining to the oil and gas leases described on Exhibit A.

TO HAVE AND TO HOLD the interests and properties herein assigned and conveyed by Assignors to Assignee, and the successors and assigns of Assignee, according to the terms and

conditions of said oil and gas leases and together with all and singular tenements, hereditaments, and appurtenances thereunto belonging, or in anywise appertaining.

This assignment is made pursuant to that certain Asset Purchase and Sale Agreement ("Agreement") is dated the 27th day of September, 2024, by and between Grand Mesa Operating Company, as buyer, and Mike Kelso Oil, Inc., a Kansas corporation, and joined in by the Assignors as sellers, and all representations and warranties of the Assignors given under the Agreement are incorporated into this Assignment and made a part hereof.


This Assignment may be executed in one or more counterparts, each of which shall be deemed an original but all of which together will constitute one and the same instrument, and all signature pages may be collected into a single counterpart for recording and record-keeping purposes.

IN WITNESS WHEREOF, this Assignment of Oil and Gas Leases has been executed as of the date of the acknowledgments below, but effective for all purposes as of the 1<sup>st</sup> of October, 2024.

[Signatures and acknowledgments on following pages]

Roger A. Hallenbeck Trust u/a dated 3/3/05
By Roger A. Hallenbeck, Trustee
STATE OF KANSAS )
COUNTY OF Barton ss:
This instrument was acknowledged before me on this day of October, 2024, by Roger A. Hallenbeck, Trustee of the Roger A. Hallenbeck Trust u/a dated 3/8/95.
State of Kansas -Notary Public Cheryl Worlds
My Commission Expires 4/20/2029 Print name:
My appointment expires 4/20/2025

Richard Color	Lou h thus
Richard L. Thomas	Lori Thomas
STATE OF KANSAS )	
COUNTY OF BONTON) ss:	
This instrument was acknowledged befo Richard L. Thomas and Lori Thomas.	re me on this day of October, 2024, by
Thomas and Borr Thomas.	
	Print name: Hothy M Hotel
	Notary Public
My appointment expires	



Menny O. Sector Dennis A. Rector	Trina M. Rector
STATE OF KANSAS )  COUNTY OF Barton ) ss:	
This instrument was acknowledged bef Dennis A. Rector and Trina M. Rector.	Fore me on this $\frac{7 + h}{}$ day of October, 2024, by
My appointment expires April 27, 2027	Print name: Helen J Combs Notary Public
	MY ADDIL EXP. 4-27-27

Kelso Oil & Gas, Inc.

By: Michael D. Kelso, President

STATE OF KANSAS

OUNTY OF Country of Countr

Jun G Rys	Plan Rupo
Troy A. Rupp	Peggy Rupp
STATE OF KANSAS )	
COUNTY OF) ss:	
This instrument was acknowledged bet Troy A. Rupp and Peggy Rupp.	fore me on this7th day of October, 2024, by
	Print name: Mary Kay Weber
My amainture of halled	Notary Public
My appointment expires <u>Olo/Q3/37</u>	MARY KAY WEBER NOTARY PUBLIC STATE OF KANSAS

My appointment expires\_\_\_\_\_


Bernard and Lona Werth Living Trust dated 10-31-2022
By: Demand H. Werth, Trustee
By: Sona m Werth  Lona M. Werth, Trustee
STATE OF KANSAS  ) ss:  COUNTY OF Ellis  This instrument was acknowledged before me on this day of October, 2024, by  Bernard H. Werth and Long M. Worth Trusteer of the Percent and Long West Living Trusteer.
Bernard H. Werth and Lona M. Werth, Trustees of the Bernard and Lona Werth Living Trust dated 10-31-2022.
WENDY ARMBRUSTER NOTARY PUBLIC STATE OF KANSAS  STATE OF KANSAS My App. Exp 9/4/27  Notary Public
Mr. annointment assiss-

By: Marilyn M. Davis Marital Trust, Member  By: Larry S. Davis, Trustee  STATE OF KANSAS )  Ss:  COUNTY OF MARINE Marital Trust, Member of Marilyn M. Davis Marital Trust, Member of Marilaw, LLC.  NOTARY PUBLIC - State of Kansas RASHELL PATTEN My Appt. Exp. Scotland Print name: ROSHELL PATTEN Print name: ROSHELL PATTEN Print name: ROSHELL PATTEN	Marlaw, LLC
This instrument was acknowledged before me on this day of October, 2024, by Larry S. Davis, Trustee of the Marilyn M. Davis Marital Trust, Member of Marlaw, LLC.  NOTARY PUBLIC - State of Kansas RASHELL PATTEN	By:
NOTARY PUBLIC - State of Kansas  RASHELL PATTEN	This instrument was acknowledged before me on this of day of October, 2024, by
Notary Public	RASHELL PATTEN My Appt. Exp. 3627 Print name: Rashell Patten

Roth Revocable Trust dated June 7, 2011	
By: John H. Roth, Trustee	
By: Cornie L. Roth, Trustee	
STATE OF KANSAS ) ) ss: COUNTY OF <u>Barton</u> )	
This instrument was acknowledged befo John H. Roth and Connie L. Roth, Trustees of the	re me on this day of October, 2024, by ne Roth Revocable Trust dated June 8. 2011.
My appointment expires <u>12 - 17 - 2</u> 5	Print name: Rachael Dickson  Notary Public  Notary Public  RACHAEL DICKSON  My Appt Expires 12-17-25

AK Oil, LLC
y: Hal J. Wiehliel Manager  Hal G. Krehbiel, Member and Manager
y: alice S. Krehbiel By Hal J. Krehbiel POA  Alice L. Krehbiel, Member and Manager
TATE OF KANSAS )
OUNTY OF Pierson ss:
This instrument was acknowledged before me on this day of October, 2024, by
al G. Krehbiel and Alice L. Krehbiel, Members and Managers of HAK Oil, LLC.
Celon OVILLee,
Print name: Arlene A. Mikee
Iy appointment expires 5-12-26  Notary Public STATE OF KANSAS  ARLENE A MCKEE  My Appl Expires 5-12-26

# John E. Becker STATE OF KANSAS SS: COUNTY OF ENS This instrument was acknowledged before me on this day of October, 2024, by John E. Becker. Machigan Streit Print name: Modison Streit Notary Public



Signature Page to Assignment to Grand Mesa Operating Company
Victor H Paul
Victor Parsell Cynthin A. Lausell POA
STATE OF KANSAS )
COUNTY OF Riee ) ss:
This instrument was acknowledged before me on this 17th day of October, 2024, by Victor Parsell.
June Jerybug
Print name: <u>Trene Herzheng</u> Notary Public
My appointment expires Ay 24, 2025  NOTARY PUBLIC - State of Kansas  IRENE HERZBERG  My Appt. Exp. 224-23

..

M & D Oil, LLC
By: Narvin D. Panning, Manager and Member
By: Debra D. Panning, Manager and Member
STATE OF KANSAS ) ss: COUNTY OF Barton
This instrument was acknowledged before me on this/ day of October, 2024, by Marvin D. Panning and Debra D. Panning, Managers and Members of M & D Oil, LLC.  STATE OF KANSAS-NOTARY PUBLIC  LAURIE J. MURRAY  MY COMMISSION EXPIRES  03/08/2028  Print name:
My appointment expires $\frac{\partial 3/\partial 8}{\partial 2 \partial 2}$ Notary Public

	Twin City Co., LC
<b>x</b>	By:
	STATE OF MISSOURI ) COUNTY OF JIMESUL ) ss:
	This instrument was acknowledged before me on this day of October, 2024, by Thomas M. Higgins, III, and Paget Higgins, as Managers of Twin City Co., LC.
	Print name: Phillip K. Johnson
	My appointment expires  Notary Public
	PHILLIP K. JOHNSON Commission# 15939109 Notary Public – Notary Seal STATE OF MISSOURI

Cass County
My Commission Expires: December 12, 2027

Signature Page to Assignment to Grand Mesa	Operating Company
Robert K. Wall	Renae E. Wall
Robert K. Wall	Renae E. Wall
STATE OF ALASKA )	
COUNTY OF KPB ) ss:	
This instrument was acknowledged bef Robert K. Wall and Renae E. Wall.	fore me on this day of October, 2024, by
	Olyle Lemen
	Print name: CHELSEA L LEMES
My appointment expires 25 Nac 2014	Notary Public
wiy appointment expires 15 150 20 29	SEA L. Commission C. L.
	NOTARY
	PUBLIC *
	1 00 26, 25° 5 1 1 1 1 1 1 1 1 1 1 1 1 1 1 1 1 1 1
	A A COMMISSION OF A COMMISSION

Werth Exploration, LLC

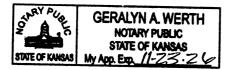
By: Andy Werth, Member and Manager

STATE OF KANSAS

ss:

COUNTY OF Ellis

This instrument was acknowledged before me on this 17th day of October, 2024, by Andy Werth, Member and Manager of Werth Exploration, LLC.



Print-name

Notary Public

My appointment expires 11-23.26

Jennie 1 Formenstiel	abby m. Plannenstry
Dennis J. Pfannenstiel	Abby K.Pfannenstiel
STATE OF TEXAS ) ) ss:	
COUNTY OF <u>Collin</u> )	
Dennis J. Pfannenstiel and Abby J. Pfannenstiel	ore me on this 10th day of October, 2024, by
Amie Wilson My Commission Expires 9/24/2028 Notary ID 132695467	Print name: Ame WILLY
My appointment expires 912417028	Notary Public

Steve Werth	Joyce Werth
STATE OF KANSAS ) ) ss:  COUNTY OFE11is)  This instrument was acknowledged before	ore me on this \( \text{\text{day of October, 2024, by}} \)
Steve Werth and Joyce Werth.  LINDSEY ELSEN Notary Public STATE OF KANSAS My Appt. Exp. 3/2/2	Print name: 11 molscy Fisen Notary Public

Pol Out	Deboul W. Oath	
Paul Orth	Deborah Orth	
STATE OF WASHINGTON )		
COUNTY OF Spokane ) ss:		
This instrument was acknowledged before Paul Orth and Debora M. Orth.  Debora h	ore me on this 23rd day of	October, 2024, by
	Mourt	
	Print name: TV BUV+	- D 11'
My appointment expires 1/02/28	U	Notary Public
	Notary Public State of Washington TJ Burt Commission No. 20119192 Commission Expires 11/02/2028	

Richard V. Sellers and Teresa D. Sellers Revocable Living Trust dated 12-19-2016

By:
Richard V. Sellers, Trustee
By: <u>Jeresa D. Sellers</u> Teresa D. Sellers, Trustee
STATE OF ALASKA )
This instrument was acknowledged before me on this 2/57 day of October, 2024, by Richard V. Sellers and Teresa D. Sellers, Trustees of the Richard V. Sellers and Teresa D. Sellers Revocable Living Trust dated 12-19-2016.
The thes
Print name: <u>CYIUTHIA KURIU</u> Notary Public My appointment expires October 10, 2024
AUBLIC SO ALGO DO BENINGER OF ALGO DO BENINGER OF ALGO DO BENINGER OF ALGO DO BUILDING TO BENINGER OF ALGO DO BUILDING THE BUILDIN

# EXHIBIT A Oil and Gas Leases

- Covering the Southeast Quarter (SE/4) of Section 25, Township 22 South, Range 10 West, Reno County, Kansas:
- (a) Sara Fair Sleeper and Alan R. Sleeper, her husband, as lessors, to Carrie Exploration and Development, a General Partnership, as lessee, dated January 27, 2012, recorded in Book 473, at Page 285;
- (b) Barbara Ann Sleeper-Hulsizer, a single person, as lessor, to Carrie Exploration and Development, a General Partnership, as lessee, dated January 27, 2012, recorded in Book 473, at Page 278;
- (c) James Alan Sleeper, a single person, as lessor, to Carrie Exploration and Development, a General Partnership, as lessee, dated January 27, 2012, recorded in Book 473, at Page 273.
- Covering the Northwest Quarter (NW/4) of Section 36, Township 22 South, Range 10 West, Reno County, Kansas:
- (d) Sara Fair Sleeper and Alan R. Sleeper, her husband, as lessors, to Carrie Exploration and Development, a General Partnership, as lessee, dated January 27, 2012, recorded in Book 473, at Page 289;
- (e) Barbara Ann Sleeper-Hulsizer, a single person, as lessor, to Carrie Exploration and Development, a General Partnership, as lessee, dated January 27, 2012, recorded in Book 473, at Page 274;
- (f) James Alan Sleeper, a single person, as lessor, to Carrie Exploration and Development, a General Partnership, as lessee, dated January 27, 2012, recorded in Book 473, at Page 279.
- Northwest Quarter (NW/4) of Section 30, Township 22 South, Range 9 West, Reno County, Kansas:
- (g) Sara Fair Sleeper and Alan R. Sleeper, her husband, as lessors, to Carrie Exploration and Development, a General Partnership, as lessee, dated January 27, 2012, recorded in Book 473, at Page 268.