KOLAR Document ID: 1835140

	ATION COMMISSION Form T-1 April 2019 ERVATION DIVISION Form must be Typed
TRANSFER OF INJECTION	NGE OF OPERATOR All blanks must be Signed All blanks must be Filled I OR SURFACE PIT PERMIT with the Kansas Surface Owner Notification Act,
	ted with this form.
Oil Lease: No. of Oil Wells**	Effective Date of Transfer:
Gas Lease: No. of Gas Wells**	KS Dept of Revenue Lease No.:
Gas Gathering System:	
Saltwater Disposal Well - Permit No.:	Lease Name:
Spot Location: feet from N / S Line	
feet from E / W Line	Legal Description of Lease:
Enhanced Recovery Project Permit No.:	
Entire Project: Yes No	County:
Number of Injection Wells**	Production Zone(s):
Field Name:	
** Side Two Must Be Completed.	Injection Zone(s):
Surface Pit Permit No.:	feet from N / S Line of Section
(API No. if Drill Pit, WO or Haul)	
Type of Pit: Emergency Burn Settling	Haul-Off Workover Drilling
Past Operator's License No	Contact Person:
Past Operator's Name & Address:	Phone:
	Date:
Title:	Signature:
New Operator's License No	Contact Person:
New Operator's Name & Address:	Phone:
	Oil / Gas Purchaser:
	Date:
New Operator's Email:	
Title:	Signature:
	authorization, surface pit permit # has been Commission. This acknowledgment of transfer pertains to Kansas Corporation above injection well(s) or pit permit.
is acknowledged as	is acknowledged as
the new operator and may continue to inject fluids as authorized by	the new operator of the above named lease containing the surface pit
Permit No.: Recommended action:	permitted by No.:
	Dete:
Date: Authorized Signature	Date: Authorized Signature
DISTRICT EPR F	PRODUCTION UIC

Side Two

Must Be Filed For All Wells

		* Location:			* Lease Name: _
Well Status (PROD/TA'D/Abandone	Type of Well (Oil/Gas/INJ/WSW)		Footage from Sec (i.e. FSL = Feet from	API No. (YR DRLD/PRE '67)	Well No.
		<i>Circle:</i> FEL/FWL	<i>Circle:</i> FSL/FNL		
		FEL/FWL	FSL/FNL		
		FEL/FWL	FSL/FNL		
		FEL/FWL	FSL/FNL		
		FEL/FWL	FSL/FNL		
		FEL/FWL	FSL/FNL		
		FEL/FWL	FSL/FNL		
		FEL/FWL	FSL/FNL		
		FEL/FWL	FSL/FNL		
		FEL/FWL	FSL/FNL		
		FEL/FWL	FSL/FNL		
		FEL/FWL	FSL/FNL		
		FEL/FWL	FSL/FNL		
		FEL/FWL	FSL/FNL		
		FEL/FWL	FSL/FNL		
		FEL/FWL	FSL/FNL		
		FEL/FWL	FSL/FNL		
		FEL/FWL	FSL/FNL		
		FEL/FWL	FSL/FNL		
		FEL/FWL	FSL/FNL		
		FEL/FWL	FSL/FNL		
		FEL/FWL	FSL/FNL		
		FEL/FWL	FSL/FNL		
		FEL/FWL	FSL/FNL		
		FEL/FWL	FSL/FNL FSL/FNL FSL/FNL		

A separate sheet may be attached if necessary.

* When transferring a unit which consists of more than one lease please file a separate side two for each lease. If a lease covers more than one section please indicate which section each well is located.

KOLAR Document ID: 1835140

KANSAS CORPORATION COMMISSION OIL & GAS CONSERVATION DIVISION

CERTIFICATION OF COMPLIANCE WITH THE KANSAS SURFACE OWNER NOTIFICATION ACT

Form KSONA-
July 202
Form Must Be Typed
Form must be Signed
All blanks must be Filled

This form must be submitted with all Forms C-1 (Notice of Intent to Drill); CB-1 (Cathodic Protection Borehole Intent); T-1 (Request for Change of Operator Transfer of Injection or Surface Pit Permit); and CP-1 (Well Plugging Application). Any such form submitted without an accompanying Form KSONA-1 will be returned.

Select the corresponding form being filed: C-1 (Intent) CB-1 (Cathodic Protection Borehole Intent) T-1 (Transfer) CP-1 (Plugging Application)

OPERATOR: License #	Well Location:	
Name:		
Address 1:	County:	
Address 2:	Lease Name: Well #:	
City: State: Zip:+	If filing a Form T-1 for multiple wells on a lease, enter the legal description of	
Contact Person:	the lease below:	
Phone: () Fax: ()		
Email Address:		
Surface Owner Information:		
Name:	When filing a Form T-1 involving multiple surface owners, attach an additional	
Address 1:	sheet listing all of the information to the left for each surface owner. Surface owner information can be found in the records of the register of deeds for the	
Address 2:	county, and in the real estate property tax records of the county treasurer.	
City: State: Zip:+		

If this form is being submitted with a Form C-1 (Intent) or CB-1 (Cathodic Protection Borehole Intent), you must supply the surface owners and the KCC with a plat showing the predicted locations of lease roads, tank batteries, pipelines, and electrical lines. The locations shown on the plat are preliminary non-binding estimates. The locations may be entered on the Form C-1 plat, Form CB-1 plat, or a separate plat may be submitted.

Select one of the following:

- □ I certify that, pursuant to the Kansas Surface Owner Notice Act (see Chapter 55 of the Kansas Statutes Annotated), I have provided the following to the surface owner(s) of the land upon which the subject well is or will be located: 1) a copy of the Form C-1, Form CB-1, Form T-1, or Form CP-1 that I am filing in connection with this form; 2) if the form being filed is a Form C-1 or Form CB-1, the plat(s) required by this form; and 3) my operator name, address, phone number, fax, and email address.
- □ I have not provided this information to the surface owner(s). I acknowledge that, because I have not provided this information, the KCC will be required to send this information to the surface owner(s). To mitigate the additional cost of the KCC performing this task, I acknowledge that I must provide the name and address of the surface owner by filling out the top section of this form and that I am being charged a \$30.00 handling fee, payable to the KCC, which is enclosed with this form.

If choosing the second option, submit payment of the \$30.00 handling fee with this form. If the fee is not received with this form, the KSONA-1 form and the associated Form C-1, Form CB-1, Form T-1, or Form CP-1 will be returned.


I hereby certify that the statements made herein are true and correct to the best of my knowledge and belief.

Date: ______ Signature of Operator or Agent: ______

about:blank

FOR RECORD ON

Recording , Fre: \$106.00



ASSIGNMENT OF OIL AND GAS LEASES

KNOW ALL MEN BY THESE PRESENTS:

Firefox

1 of 6

Wildcat Oil & Gas, LLC, formerly doing business as Wildcat Oil & Gas, Assignor, hereby assigns to H3 Oil & Gas, LLC all right, title and interest in and under the oil and gas leases more particularly described on Exhibit A attached hereto.

, 202 5. AGREED AND ACCEPTED this 24 day of Morch

ASSIGNOR

Wildcat Oil & Gas, LLC

Togh Adelhardt, Manager By:

STATE OF Kansas COUNTY OF Nemaha) ss:

Be it remembered that on this 24 day of March, 2025, before me, the undersigned, a Notary Public, duly commissioned, in and for the County and State aforesaid, came Joan Adelhardt, Manager of Wildcat Oil & Gas, LLC, personally known to be the same person who executed the foregoing instrument of writing for the uses and purposes therein set forth.

IN WITNESS WHEREOF, I have hereunto set my hand and official seal the day and year last above written.

Christinet

Notary Public



Book: 0649 Page: 45

3/21/2025, 12:11 PM

Firefox

.

Exhibit A

Aldrich	
Date:	July 25, 1969
Lessors:	Marie Aldrich, a single woman; Frank Aldrich and Ruth Aldrich, his wife; and W. E. Aldrich, a single man
lessee:	Lee Poulsen
egal	
Description:	The Southeast Quarter (SE/4) of Section 25, Township 30 South, Range 8 West of the 6 th P.M., Kingman County, Kansas
Recording	
Data:	Miscellaneous Book 128 at page 169

Bolinger

May 8, 1957 Date: Fred Bolinger, et al. Lessors: Lessee: Russell W. Taylor en lance quivers the Past Hail of the S

Legal

The Northwest Quarter (NW/4) of Section 29, Township 28 South, Range 5 Description: West of the 6th P.M., Kingman County, Kansas

Recording

Data: Book 79 at page 215

Insofar and only insofar as said oil and gas lease covers the wellbore of the Bolinger B #1 well. Enistry Logervis Otrain, lat.

Moorhouse #	1 and #1 52 at page 125
Date:	June 28, 1955
Lessors:	Ed Moorhouse and Sarah Moorhouse, husband and wife
Lessor:	E. H. Wood, Jr.
Legal	St P.M., Knigann Creaty, Kangas
Description:	The Southeast Quarter (SE/4) of Section 29, Township 28 South, Range 5
	West of the 6th P.M., Kingman County, Kansas
Recording	Servicendular 2.4, 1977
Data:	Book 72 at page 57

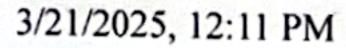
Insofar and only insofar as said oil and gas lease covers the wellbore of the Moorhouse #1 well and the Moorhouse #2 well

2

The Movemment Quarters (NWPA) of Section 21, Township 30 South, Range 6.



Book: OG49 Page: 45



Borgelt C #1 well

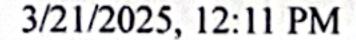
Date:	April, 18, 1951
Lessors:	A. G. Folkes and Mary Folks, husband and wife
Lessee:	Elmer M. Oak
Legal	
Description:	The Southwest Quarter (SW/4) of Section 7, Township 30 South, Range 8 West of the 6 th P.M., Kingman County, Kansas insofar and only insofar as it covers the wellbore of the Borgelt "C" #2 well
Recording	West of the PM Viceptine Control Second
Data:	Book 63 at page 381
Dye Gas Unit	
(1)	
Date:	September 24, 1973
Lessor:	Mary Josephine Dye, wife of Samuel Robert Dye
Lessee:	Clinton Oil Company
Recording	a sector quarter (1986 - 1986 - 21, Tardenicap 10, Sector 4
Data: Legal	Book 140 at page 186
Description:	Insofar and only insofar as lease covers the East Half of the Southeast

Quarter (E/2 SE/4) of Section 20, Township 30 South, Range 6 West of the 6th P.M., Kingman County, Kansas

(2) July 28, 1976 Date: Kenneth E. Bergman Lessor: Energy Reserves Group, Inc. Lessee: Recording Book 152 at page 125 Data: Legal Description: Insofar and only insofar as lease covers the East Half of the Southeast Quarter (E/2 SE/4) of Section 20, Township 30 South, Range 6 West of the 6th P.M., Kingman County, Kansas (3) September 24, 1973 Date: Mary Josephine Dye, wife of Samuel Robert Dye Lessor: Clinton Oil Company Lessee: Recording Book 140 at page 187 Data: Legal The Northwest Quarter (NW/4) of Section 21, Township 30 South, Range 6 Description: West of the 6th P.M., Kingman County, Kansas

3

Book: OG49 Page: 45



3 of 6

about:blank

(4)	
Date:	September 26, 1973
Lessors:	Marion Huey, Sr. and Mary Joe Huey, his wife
Lessee:	Clinton Oil Company
Recording	Minut Hearry Corporation
Data:	Book 140 at page 188
Legal	The Wein Half of the Nurtheway Conther PART NOVER'S the Second second Continues
Description:	The Northwest Quarter (NW/4) of Section 21, Township 30 South, Range 6 West of the 6th P.M., Kingman County, Kansas
(5)	Wiend of the 6 th F.M., Kingdown Coursey, Kampel
Date:	September 29, 1973
Lessors:	Paul R. Huey and Alma Huey, his wife
Lessee: Recording	Clinton Oil Company
Data:	Book 140 at page 189
Legal	and the lot of the second the reaction of the second the second of the second of the second of the second of the
Description:	The Northwest Quarter (NW/4) of Section 21, Township 30 South, Range 6 West of the 6 th P.M., Kingman County, Kansas

Rall lease	
Date:	March 1, 1946
Lessors:	Rank D. Rall and Lena D. Rall, his wife
Lessee:	Sinclair Prairie Oil Company
Legal	
Description:	The Northeast Quarter (NE/4) of Section 15, Township 30 South, Range 8 West of the 6 th P.M., Kingman County, Kansas
Recording	Janice M. Ranogecum Living Trans under Indontere dated Send 71, 1980
Data:	Book 57 at page 14
Schrag lease	
Date:	August 22, 2009
Lessors:	Patti Schrag and Donald E. Schrag, her husband
Lessee:	Gra Ex, LLC
Legal	
Description:	The Northwest Quarter (NW/4) of Section 19, Township 29 South, Range 6 West of the 6 th P.M., Kingman County, Kansas
Recording	
Data:	Book 30 at page 65

4

.

Book: OG49 Page: 45

3/21/2025, 12:11 PM

4 of 6

5 of 6

Griem and Adelhardt leases

(1)	
Date:	June 27, 1995
Lessor: *	Rosa Lee Griem, a single woman
Lessee:	Bison Energy Corporation
Legal	
Description:	The West Half of the Northwest Quarter (W/2 NW/4); the Southeast Quarter of the Northwest Quarter (SE/4 NW/4 and the Southwest Quarter of the Northeast Quarter (SW/4 NE/4) of Section 12, Township 30 South Range 9 West of the 6 th P.M., Kingman County, Kansas
Recording	Kangemen General Kangelen in eine eine eine Bereiten Bereiten wirden Beitenen, Generalten Bereiten
Data:	Book 207 at page 147
(2)	
Date:	March 21, 1994
Lessors:	Jerry W. Klausmeyer and Barbara L. Klausmeyer, husband and wife
Lessee:	Bison Energy Corporation
Legal	

Description:	The Northeast Quarter of the Northeast Quarter (NE/4 NE/4) of Section 11, Township 30 South, Range 9 West of the 6th P.M., Kingman County, Kansas
Recording	Wiekensen Chemister Baarse Darfele VII famil Chemister Containing in NA 530 S Lines.
Data:	Book 204 at page 233
(3)	
Date:	November 6, 1996
Lessors:	Edward J. Kanngiesser Living Trust under Indenture dated June 21, 1980 and
	Janice M. Kanngiesser Living Trust under Indenture dated June 21, 1980
Lessee:	Bison Energy Corporation
Legal	Construct Indiana Madein II and a Charles and the All and the state of the second construction
Description:	The Southwest Quarter (SW/4) of Section 12, Township 30 South, Range 9
	West of the 6th P.M., Kingman County, Kansas
Recording	
Data:	Book 211 at page 82

Insofar and only insofar as said leases cover the Northeast Quarter of the Northwest Quarter (NE/4 NW/4) of Section 12, Township 30 South, Range 9 West of the 6th P.M. and the Northeast Quarter of the Northeast Quarter (NE/4 NE/4) of Section 11, Township 30 South, Range 9 West of the 6th P.M., all Kingman County, Kansas

McCleod

Date:October 4, 2012Lessors:Terry L. McCleod and Stephanie A. McCloud, husband and wifeLessee:Wildcat Oil & Gas, LLCLegalTownship 30 South-Range 8 West of the 6th P.M., Kingman County, Kansas
Section 11:
All that part of the Southwest Quarter (SW/4) of Section Eleven (11),

5

Book: OG49 Page: 45

3/21/2025, 12:11 PM

Township Thirty (30) South, Range Eight (8) West of the 6th P.M., Kingman County, Kansas, lying west of a line parallel with and 1140 feet West of the West line of the Main Street of Spivey, Kansas, and North of a line drawn parallel with and 1037.5 feet north of the center of the line of the main track of the Atchison, Topeka & Santa Fe Railroad.

And

All of the West Half of the Northwest Quarter (W/2 NW/4) of Section Eleven (11), Township Thirty (30) South, Range Eight (8) West of the 6th P.M., Kingman County, Kansas excepting therefrom all of Blocks One (1), Seven (7) and Eight (8) including adjacent streets and alleys thereto in Kelly's Addition to the Town of Spivey, Kansas, as shown by the recorded plat thereof; and

excepting therefrom a tract of real estate described as follows:

A portion of the Northwest and Southwest Quarters of Section 11, Township 30 South, Range 8 West of the 6th Principal Meridian, Kingman County, Kansas described as follows: Beginning at the Southwest corner of said Northwest Quarter; thence 01°03'53" West (basis of bearing is NAD83 Grid Kansas South Zone) along the West line said Northwest Quarter 329.86 feet; thence South 85°53'17" East 246.96 feet; thence North 03°08'21" East 17.32 feet; thence South 85°16'09" East 94.32 feet; thence South 00°19'14" West 142.36 feet; thence South 59°52'05" East 122.34 feet; thence South 55°55'03" East 182.96 feet; thence South 20°54'34" East 50.09 feet; thence North 88°03'36" West 336.77 feet; thence South 59°07'28" West 133.53 feet; thence South 79°55'39" West 156.92 feet to the West line of said Southwest Quarter; thence North 01°54'17" West along the West line of said Southwest Quarter 116.12 feet to the point of beginning, subject to a road right-of-way easement across the West 30.00 feet and any other easements of record.

TOTAL: Containing 101.5 acres, more or less.

Adelhardt SV	VD
Date:	September 18, 2009 (lease agreement and after authorization for salt water disposal)
Lessors:	Gary Adelhardt and Joan Adelhardt, husband and wife
Lessee:	Wildcat Oil & Gas, LLC
Recording	
Data:	Book 227 at page 92
Legal	
Description:	The Northwest Quarter of the Southeast Quarter of the Southwest Quarter of the Southwest Quarter (NW/4 SE/4 SW/4 SW/4) of Section 7, Township 30 South, Range 8 West of the 6 th P.M., Kingman County, Kansas

Book: OG49 Page: 45

3/21/2025, 12:11 PM

6 of 6

Firefox
