KOLAR Document ID: 1840555

## KANSAS CORPORATION COMMISSION OIL & GAS CONSERVATION DIVISION

Form T-1
April 2019
Form must be Typed
Form must be Signed
All blanks must be Filled

# REQUEST FOR CHANGE OF OPERATOR TRANSFER OF INJECTION OR SURFACE PIT PERMIT

Form KSONA-1, Certification of Compliance with the Kansas Surface Owner Notification Act, MUST be submitted with this form.

Check applicable boxes:	1
Oil Lease: No. of Oil Wells**	Effective Date of Transfer:
Gas Lease: No. of Gas Wells**	KS Dept of Revenue Lease No.:
Gas Gathering System:	Lease Name:
Saltwater Disposal Well - Permit No.:	
Spot Location:feet from N / S Line	SecTwpREV
feet from E / W Line	Legal Description of Lease:
Enhanced Recovery Project Permit No.:	
Entire Project: Yes No	County:
Number of Injection Wells**	Production Zone(s):
Field Name:	Injection Zone(s):
** Side Two Must Be Completed.	mjeston zone(s).
Surface Pit Permit No.:	feet from N / S Line of Section
(API No. if Drill Pit, WO or Haul)	feet from F / W Line of Section
Type of Pit: Emergency Burn Settling	Haul-Off Workover Drilling
Past Operator's License No	Contact Person:
Past Operator's Name & Address:	
	Date:
Title:	Signature:
New Operator's License No.	Contact Person:
New Operator's Name & Address:	Phone:
	Oil / Gas Purchaser:
New Operator's Email:	
Title:	
Acknowledgment of Transfer: The above request for transfer of inj	ection authorization, surface pit permit # has been
noted, approved and duly recorded in the records of the Kansas Corpor	ration Commission. This acknowledgment of transfer pertains to Kansas Corporation
Commission records only and does not convey any ownership interest in	in the above injection well(s) or pit permit.
is acknowledged	d as is acknowledged as
the new operator and may continue to inject fluids as authorized	the new operator of the above named lease containing the surface pit
Permit No.: Recommended action:	permitted by No.:
Date:	 Date:
Authorized Signature	Authorized Signature
DISTRICT EPR	PRODUCTION UIC

KOLAR Document ID: 1840555

#### Side Two

#### Must Be Filed For All Wells

KDOR Lease No.:						
* Lease Name:			* Location:			
Well No.	API No. (YR DRLD/PRE '67)	Footage from Section Line (i.e. FSL = Feet from South Line)		Type of Well (Oil/Gas/INJ/WSW)	Well Status (PROD/TA'D/Abandoned)	
		<i>Circle:</i> FSL/FNL	Circle: FEL/FWL _			
		FSL/FNL	FEL/FWL			
		FSL/FNL	FEL/FWL _			
		FSL/FNL	FEL/FWL _			
		FSL/FNL	FEL/FWL _			
		FSL/FNL	FEL/FWL _			
		FSL/FNL	FEL/FWL _			
		FSL/FNL	FEL/FWL _			
		FSL/FNL	FEL/FWL _			
		FSL/FNL	FEL/FWL _			
		FSL/FNL	FEL/FWL _			
		FSL/FNL	FEL/FWL _			
		FSL/FNL	FEL/FWL _			
		FSL/FNL	FEL/FWL _			
		FSL/FNL	FEL/FWL _			
	_	FSL/FNL	FEL/FWL _			
		FSL/FNL	FEL/FWL _			
		FSL/FNL	FEL/FWL _			
		FSL/FNL	FEL/FWL			
		FSL/FNL	FEL/FWL			
		FSL/FNL	FEL/FWL			
			FEL/FWL _			
		FSL/FNL	FEL/FWL _			
		FSL/FNL	FEL/FWL _			

A separate sheet may be attached if necessary.

<sup>\*</sup> When transferring a unit which consists of more than one lease please file a separate side two for each lease. If a lease covers more than one section please indicate which section each well is located.

KOLAR Document ID: 1840555

#### Kansas Corporation Commission Oil & Gas Conservation Division

Form KSONA-1
July 2021
Form Must Be Typed
Form must be Signed
All blanks must be Filled

# CERTIFICATION OF COMPLIANCE WITH THE KANSAS SURFACE OWNER NOTIFICATION ACT

This form must be submitted with all Forms C-1 (Notice of Intent to Drill); CB-1 (Cathodic Protection Borehole Intent); T-1 (Request for Change of Operator Transfer of Injection or Surface Pit Permit); and CP-1 (Well Plugging Application).

Any such form submitted without an accompanying Form KSONA-1 will be returned.

Select the corresponding form being filed:	1 (Cathodic Protection Borehole Intent) T-1 (Transfer) CP-1 (Plugging Application)		
OPERATOR: License #	Well Location:		
Name:	SecTwpS. R East _ West		
Address 1:	County:		
Address 2:	Lease Name: Well #:		
City: State: Zip:+	If filing a Form T-1 for multiple wells on a lease, enter the legal description of		
Contact Person:	the lease below:		
Phone: ( ) Fax: ( )			
Email Address:			
Surface Owner Information:			
me: When filing a Form T-1 involving multiple surface owners, attach an ac			
Address 1:	sheet listing all of the information to the left for each surface owner. Surface owner information can be found in the records of the register of deeds for the		
Address 2:	county, and in the real estate property tax records of the county treasurer.		
City: State: Zip:+			
the KCC with a plat showing the predicted locations of lease roads, ta are preliminary non-binding estimates. The locations may be entered  Select one of the following:      I certify that, pursuant to the Kansas Surface Owner Notice provided the following to the surface owner(s) of the land	nodic Protection Borehole Intent), you must supply the surface owners and ank batteries, pipelines, and electrical lines. The locations shown on the plat on the Form C-1 plat, Form CB-1 plat, or a separate plat may be submitted.  The Act (see Chapter 55 of the Kansas Statutes Annotated), I have upon which the subject well is or will be located: 1) a copy of the		
	ling in connection with this form; 2) if the form being filed is a Form y operator name, address, phone number, fax, and email address.		
the KCC will be required to send this information to the surfa	I acknowledge that, because I have not provided this information, ace owner(s). To mitigate the additional cost of the KCC performing ddress of the surface owner by filling out the top section of this form to the KCC, which is enclosed with this form.		
If choosing the second option, submit payment of the \$30.00 handlin form and the associated Form C-1, Form CB-1, Form T-1, or Form CF	ng fee with this form. If the fee is not received with this form, the KSONA-1 P-1 will be returned.		
I hereby certify that the statements made herein are true and correct	to the best of my knowledge and belief.		
Date: Signature of Operator or Agent:	Title:		

#### ASSIGNMENT OF OIL AND GAS LEASE AND BILL OF SALE

#### KNOW ALL MEN BY THESE PRESENTS:

THAT WHEREAS, KURT R. MAI; MAI OIL OPERATIONS, INC., a Kansas corporation; AUSTIN R. MAI; and CHASE OIL, LLC, a Texas limited liability company (hereinafter referred to as "Assignors") are the owners of undivided working interests in and to the following described Oil and Gas Lease, to-wit:

### STOLTENBERG LEASE

Oil and Gas Lease, dated May 17, 1962, from Caroline Horejsi, et al., Lessors, to Sterling Drilling Company, Lessee, recorded in Book 41, page 156, and

Oil and Gas Lease, dated May 17, 1962, from Chris G. Breford and John Adamek, Jr., executors of the will and Estate of Emil J. Stoltenberg, deceased, et al., Lessors, to Sterling Drilling Company, Lessee, recorded in Book 41, page 303,

covering the following described property, to-wit:

North Half of the Northwest Quarter (N/2 NW/4) of Section Thirty-three (33), Township Sixteen (16) South, Range Ten (10) West, Ellsworth County, Kansas.

NOW THEREFORE, in consideration of the exchange of One Dollar (\$1.00) and other good and valuable consideration, of which the receipt and sufficiency is hereby acknowledged, Assignors do hereby assign, sell, transfer, and convey to RJM COMPANY, INC., a Kansas corporation, their successors and assigns (hereinafter referred to as "Assignee"), all of Assignors' working interest in and to the above-described lease, and only such working interest, together with the rights incident thereto and the personal property thereon, appurtenant thereto, or used or obtained in connection therewith, and subject to all royalty and overriding royalty interests as the same appear of record.

It is the intention to transfer the all of the working interest owned by Assignors in the above-described lease. This Assignment is not intended to transfer any overriding royalty interest, royalty interest or mineral interest that may be owned by any individual Assignor of record.

For the convenience of the parties, any number of counterparts of this Assignment may be executed by one or more parties hereto; not all parties need execute the same counterparts of this Assignment; all such executed counterparts shall together constitute one and the same; and such executed counterparts shall be deemed to be the original instrument.

IN WITNESS WHEREOF, this instrument shall be effective as of May 1, 2025.

Kurt R Mai

MAI OIL OPERATIONS, INC., a Kansas corporation

Kurt R. Mai, President

Austin R. Mai


CHASE OIL, LLC, a Texas limited liability company

Chase Lybbert, Managing Member

### STATE OF TEXAS, COUNTY OF DALLAS, ss

Acknowledged before me this Acknowledged before me this day of April 2025, by Kurt R. Mai.

Appointment expires




Notary Public

### STATE OF TEXAS, COUNTY OF DALLAS, ss

Acknowledged before me this day of April, 2025, by Kurt R Mai, President of Mai Oil Operations, Inc., a Kansas corporation, on behalf of said corporation.

Appointment ex




Notary Public

STATE OF TEXAS, COUNTY OF DALLAS, ss

Acknowledged before me this day of April 2025, by Austin R. Mai.

Appointment expires



Notary Public

STATE OF TEXAS, COUNTY OF DALLAS, ss

Acknowledged before me this day of April, 2025, by Chase Lybbert, Managing Member of Chase Oil, LLC, a Texas limited liability company, on behalf of said company.

Appointment expir

TAWN BROCKSCH HARRISON Notary Public, State of Texas Comm. Expires 03-06-2029 Notary ID 10539081 Juntovaksh farrison Notary Public