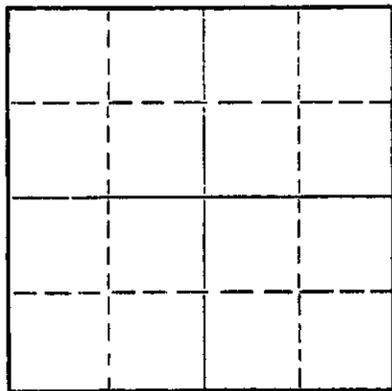


WELL PLUGGING RECORD

Give All Information Completely
Make Required Affidavit
Mail or Deliver Report to:
Conservation Division
State Corporation Commission
211 No. Broadway
Wichita, Kansas

NORTH



Locate well correctly on above
Section Plot

Rush County. Sec. 29 Twp. 18 Rge. (E) 17 (W)
Location as "NE/CNW%SW%" or footage from lines C SE NW
Lease Owner Navajo Drilling Co.
Lease Name Spicka Well No. 1
Office Address 205 Central Bldg., Wichita 2, Kansas
Character of Well (completed as Oil, Gas or Dry Hole) Dry Hole
Date well completed September 4 19 63
Application for plugging filed September 4 19 63
Application for plugging approved September 4 19 63
Plugging commenced September 4 19 63
Plugging completed September 4 19 63
Reason for abandonment of well or producing formation Dry Hole

If a producing well is abandoned, date of last production 19
Was permission obtained from the Conservation Division or its agents before plugging was commenced? Yes

Name of Conservation Agent who supervised plugging of this well Eldon Petty, Hays, Kansas
Producing formation Depth to top Bottom Total Depth of Well 3785 Feet
Show depth and thickness of all water, oil and gas formations.

OIL, GAS OR WATER RECORDS

CASING RECORD

FORMATION	CONTENT	FROM	TO	SIZE	PUT IN	PULLED OUT
				8-5/8"	1097'	

Describe in detail the manner in which the well was plugged, indicating where the mud fluid was placed and the method or methods used in introducing it into the hole. If cement or other plugs were used, state the character of same and depth placed, from feet to feet for each plug set.

Finish laying down d.p. mud to formation.
Cement with 100 sx. HA 5.

RECEIVED
STATE CORPORATION COMMISSION

SEP 12 1963
9-12-63

CONSERVATION DIVISION
Wichita, Kansas

(If additional description is necessary, use BACK of this sheet)

Name of Plugging Contractor Navajo Drilling Co.
Address 205 Central Bldg., Wichita 2, Kansas

STATE OF Kansas, COUNTY OF Sedgwick, ss.
George R. Jones (owner or operator) of the above-described well, being first duly sworn on oath, says: That I have knowledge of the facts, statements, and matters herein contained and the log of the above-described well as filed and that the same are true and correct. So help me God.

(Signature) *George R. Jones*
205 Central Bldg. Wichita 2, Kans.
(Address)

SUBSCRIBED AND SWORN to before me this 9th day of September, 19 63

My commission expires February 4, 1964
Barbara J. Layton Notary Public.



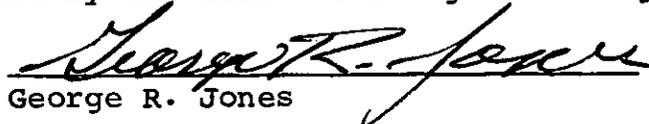
DRILLER'S LOG

Company: Navajo Drilling Co.
 Contractor: Navajo Drilling Co.
 Farm: #1 Spicka, C SE NW
 Sec. 29-18S-17W
 Rush County, Kansas
 Commenced: 8/26/63
 Completed: 9/4/63
 Casing: 8-5/8" @1097' w/250 sx.

0	-	65	Surface Clay
65	-	395	Shale & shells
395	-	942	Dakota Sand
942	-	1085	Shale, shells, Piercte streaks
1085	-	1093	Chalk
1093	-	1096	Anhydrite
1096	-	1130	Anhydrite
1130	-	1270	Shale & shells
1270	-	1850	Shale & clay
1850	-	1950	Shale and lime
1950	-	2030	Lime
2030	-	2210	Lime
2210	-	2335	Lime w/shale streaks
2335	-	2460	Lime & shale
2460	-	2650	Lime & shale
2650	-	2695	Lime & shale
2695	-	2780	Shale & lime
2780	-	2985	Shale & lime
2985	-	3124	Lime & shale
3124	-	3205	Lime
3205	-	3312	Shale & lime
3312	-	3428	Shale & lime
3428	-	3460	Lime
3460	-	3495	Lime
3495	-	3572	Lime
3572	-	3618	Lime
3618	-	3665	Lime
3665	-	3712	Lime
3712	-	3720	Conglomerate
3720	-	3726	Arbuckle
3726	-	3745	Conglomerate
3745	-	3785	Con. & Arbuckle
3785	-	3785	Rotary Total Depth

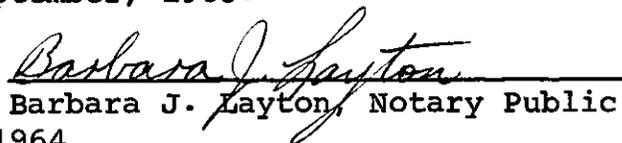
RECEIVED
 STATE CORPORATION COMMISSION
 SEP 12 1963
 9-12-63
 CONSERVATION DIVISION
 Wichita, Kansas

I, George R. Jones, do hereby certify that the above and foregoing is a true and correct copy of the log of the #1 Spicka, C SE NW, Sec. 29-18S-17W, Rush Co., Kansas, as reflected by the files of Navajo Drilling Co.


 George R. Jones

State of Kansas-County of Sedgwick) ss:

Subscribed and sworn to before me, a Notary Public, in and for Sedgwick County, Kansas, this 10th day of September, 1963.


 Barbara J. Layton, Notary Public

My Commission Expires: February 1, 1964